PHASE I ENVIRONMENTAL SITE ASSESSMENT THREE CITY PARCELS GAINESVILLE REGIONAL UTILITIES—PARCEL 3

Prepared for:

City of Gainesville P.O. Box 490 Gainesville, Florida 32602

Prepared by:



Environmental Consulting & Technology, Inc.

3701 Northwest 98th Street Gainesville, Florida 32606

ECT No. 070715-0100

September 2007

TABLE OF CONTENTS

<u>Section</u>		Page	
1.0	SUMMARY	1	
2.0	INTRODUCTION		
	 2.1 PURPOSE 2.2 DETAILED SCOPE OF SERVICES 2.3 SIGNIFICANT ASSUMPTIONS 2.4 LIMITATIONS AND EXCEPTIONS 2.5 SPECIAL TERMS AND CONDITIONS 2.6 USER RELIANCE 	3 4 4 4 5 5	
3.0	SITE DESCRIPTION	7	
	 3.1 LOCATION AND LEGAL DESCRIPTION 3.2 SITE AND VICINITY GENERAL CHARACTERISTICS 3.3 CURRENT USE OF THE PROPERTY 3.4 DESCRIPTIONS OF STRUCTURES, ROADS, AND OTHER IMPROVEMENTS ON THE SITE 	7 7 7 7	
	 3.4.1 GENERAL DESCRIPTION OF STRUCTURES 3.4.2 ROADS 3.4.3 POTABLE WATER SUPPLY 3.4.4 SEWAGE DISPOSAL SYSTEM 3.4.5 CURRENT USES OF THE ADJOINING PROPERTIES 	7 8 8 8 8	
4.0	USER-PROVIDED INFORMATION	9	
	 4.1 <u>TITLE RECORDS</u> 4.2 <u>ENVIRONMENTAL LIENS OR ACTIVITY AND USE</u> LIMITATIONS 	9	
	4.3 SPECIALIZED KNOWLEDGE	9	
	4.4 <u>COMMONLY KNOWN OR REASONABLY ASCERTAIN-ABLE INFORMATION</u>	10	
	 4.5 <u>VALUATION REDUCTION FOR ENVIRONMENTAL</u> <u>ISSUES</u> 4.6 OWNER, PROPERTY MANAGER, AND 	10	
	OCCUPANT INFORMATION	11	
	4.7 REASON FOR PERFORMING PHASE I	11	
	4.8 <u>OTHER</u>	11	

TABLE OF CONTENTS (Continued, Page 2 of 5)

Section					Page
5.0		ECORDS REVIEW			12 12
	5.1	STAN	STANDARD ENVIRONMENTAL RECORD SOURCES		
	5.1.1 FEDERAL ENVIRONMENTAL		AL ENVIRONMENTAL RECORD SOURCES	12	
			5.1.1.1	National Priorities List (NPL; 1.0-mile)	12
			5.1.1.2	Delisted NPL Site List (NPL; 1.0-mile)	12
			5.1.1.3	Comprehensive Environmental	
				Response, Compensation, and Liability	
				Information System (CERCLIS; 0.5-mile)	13
			5.1.1.4	CERCLIS-No Further Remedial Action	
				Planned (CERCLIS-NFRAP; 0.5-mile)	13
			5.1.1.5	Corrective Action Report (CORRACTS;	
				1.0-mile)	13
			5.1.1.6	Resource Conservation and Recovery Act	
				(RCRA) Treatment, Storage, and Disposal	
				(TSD) Facilities (0.5-mile)	14
			5.1.1.7	RCRA Generators Lists (Site and	
				Adjoining Properties)	14
			5.1.1.8	Federal Institutional Control/Engineering	
				Control Registries (Site only)	15
			5.1.1.9	Emergency Response Notification System	
				(ERNS; Site Only)	15
			5.1.1.10	PCB Activity Database (PADS)	15
			5.1.1.11	Facility Index System (FINDS)	16
			5.1.1.12	Aboveground Storage Tanks (ASTs)	16
		5.1.2	STATE I	ENVIRONMENTAL RECORD SOURCES	17
			5.1.2.1	State-Equivalent CERCLIS Hazardous	
				Waste Sites (SHWS/State Sites; 1.0-mile)	18
			5.1.2.2	State/Tribal SWF (0.5-mile)	18
			5.1.2.3	State/Tribal Leaking Underground	
				Storage Tank Database (LUST; 0.5-mile)	18
			5.1.2.4	State/Tribal Registered Underground	
				Storage Tank (UST; Site and Adjoining	
				Properties)	25
			5.1.2.5	State/Tribal Institutional Control/	
				Engineering Control Registries (Site Only)	27
			5.1.2.6	State/Tribal Voluntary Cleanup Sites (0.5-mile)	27

TABLE OF CONTENTS (Continued, Page 3 of 5)

Section			Page	
		 5.1.2.7 <u>State and Tribal Brownfield Sites (0.5-mile)</u> 5.1.2.8 <u>Florida Priority Cleaners (FPC; 0.5 mile)</u> 	27 28	
	5.2 5.3 5.4	ADDITIONAL ENVIRONMENTAL RECORD SOURCES PHYSICAL SETTING SOURCE(S) HISTORICAL USE INFORMATION ON THE PROPERTY	28 28 28	
		5.4.1 TOPOGRAPHIC MAPS5.4.2 AERIAL PHOTOGRAPHS5.4.3 STREET DIRECTORIES5.4.4 FIRE INSURANCE MAPS	28 29 30 30	
	5.5	HISTORICAL USE INFORMATION ON ADJOINING PROPERTIES	30	
		5.5.1 TOPOGRAPHIC MAPS5.5.2 AERIAL PHOTOGRAPHS5.5.3 STREET DIRECTORIES5.5.4 FIRE INSURANCE MAPS	30 30 31 31	
	5.6	<u>WETLANDS</u>	31	
6.0	SITE RECONNAISSANCE			
	6.1 6.2	METHODOLOGY AND LIMITING CONDITIONS GENERAL SITE SETTING	32 32	
		 6.2.1 CURRENT USE(S) OF THE PROPERTY 6.2.2 PAST USE(S) OF THE PROPERTY 6.2.3 CURRENT USES OF ADJOINING PROPERTIES 6.2.4 PAST USES OF ADJOINING PROPERTIES 6.2.5 CURRENT OR PAST USES IN THE SURROUNDING AREA 6.2.6 GEOLOGIC, HYDROGEOLOGIC, HYDROLOGIC, AND TOPOGRAPHIC CONDITIONS 	32 32 32 33 33	
	6.3	EXTERIOR OBSERVATIONS	34	

TABLE OF CONTENTS (Continued, Page 4 of 5)

Section		<u>Page</u>
6.3.1	HAZARDOUS SUBSTANCES AND	
	PETROLEUM PRODUCTS IN CONNECTION	
	WITH IDENTIFIED USES	34
6.3.2	STORAGE TANKS	34
6.3.3	ODORS	34
6.3.4	POOLS OF LIQUID	34
	DRUMS	34
6.3.6	HAZARDOUS SUBSTANCES AND PETROLEUM	
	PRODUCTS CONTAINERS (NOT NEDCESSAR-	
	ILY IN CONNECTION WITH IDENTIFIED USES)	35
6.3.7	UNIDENTIFIED SUBSTANCE CONTAINERS	35
6.3.8	PCBS	35
6.3.9	PITS, PONDS, OR LAGOONS	35
6.3.10	STAINED SOIL OR PAVEMENT	35
6.3.11	STRESSED VEGETATION	35
6.3.12	SOLID WASTE	36
6.3.13	WASTEWATER	36
6.3.14	WELLS	36
6.3.15	SEPTIC SYSTEMS	36
6.4 <u>INTE</u>	RIOR OBSERVATIONS	36
641	HEATING/COOLING	36
	STAINS OR CORROSION	36
	DRAINS AND SUMPS	37
	HAZARDOUS SUBSTANCES AND PETROL-	
0 .	EUM PRODUCTS IN CONNECTION WITH	
	IDENTIFIED USES	37
6.4.5	STORAGE TANKS	37
6.4.6	ODORS	37
	POOLS OF LIQUID	37
	DRUMS	37
	HAZARDOUS SUBSTANCES AND PETROLEUM	
0.1.9	PRODUCTS CONTAINERS (NOT NECESSARILY	
	IN CONNECTION WITH IDENTIFIED USES)	37
6.4.10	UNIDENTIFIED SUBSTANCE CONTAINERS	37
	PCBS	37

TABLE OF CONTENTS (Continued, Page 5 of 5)

Section		<u>Page</u>	
7.0	INTERVIEWS	38	
	 7.1 <u>INTERVIEWS WITH SITE CONTACTS</u> 7.2 <u>INTERVIEWS WITH LOCAL GOVERNMENT OFFICIALS</u> 	38 39	
8.0	FINDINGS	40	
	 8.1 KNOWN OR SUSPECT RECS 8.2 HISTORICAL RECS 8.3 DE MINIMIS CONDITIONS 	40 40 40	
9.0	OPINION	41	
10.0	CONCLUSIONS		
11.0	DEVIATIONS/DATA GAPS	43	
12.0	ADDITIONAL SERVICES	44	
13.0	REFERENCES	45	
14.0	SIGNATURE(S) OF ENVIRONMENTAL PROFESSIONAL(S)		
FIGUR	RES	47	
APPEND	DICES		
A A	PPENDIX A—ENVIRONMENTAL DATABASE REPORT PPENDIX B—SITE PHOTOGRAPHS PPENDIX C—QUALIFICATIONS OF ENVIRONMENTAL PROFESSIONALS PPENDIX D—ENVIRONMENTAL SERVICES AGREEMENT/ SCOPE OF WORK		

LIST OF FIGURES

<u>Figure</u>	<u>Page</u>	
1	Site Location Map	47
2	1961 Aerial Photograph	48

1.0 SUMMARY

Environmental Consulting & Technology, Inc. (ECT), conducted a Phase I environmental site assessment (ESA) of the commercial property located on Southeast Seventh Avenue, south of the Gainesville Regional Utilities (GRU) parcel 2 in Gainesville, Alachua County, Florida 32601 (subject property or subject site) in conformance with the scope and limitations of American Society for Testing and Materials (ASTM) Practice E 1527-05 for Phase I ESAs. The subject property is currently owned by Gainesville Regional Utilities (GRU) and consists of approximately 6.40 acres of land that has a former well field and an asphalt pavement area used for storage of equipment and transformers. The subject site is located west of the intersection of Southeast Seventh Avenue and Southeast Seventh Street.

ECT performed a Phase I ESA in conformance with the scope and limitations of ASTM Practice E 1527-05. Any exceptions to, or deletions from, this practice are described in Section 11.0 of this report.

The purpose of this investigation was to evaluate the potential for environmental impacts due to past or current activities at the site or in the surrounding area. Ms. Kacie Blue, associate engineer of ECT, performed the inquiries, investigation, and research aspects of this Phase I ESA.

ECT personnel assessed the potential for environmental concerns and/or public health risks during the site inspection conducted on July 20, 2007. No environmental concerns were noted during the site inspection.

Based on the results of this Phase I ESA investigation, the recognized environmental conditions (RECs) within the scope of work associated with the property were:

 In the 1968 aerial photograph there appears to be possible polychlorinated biphenyl (PCB)-containing transformers shown on the dirt near the eastern portion of the subject property. In order to determine where impacts are present, further assessment, including soil sampling, is recommended at this time.

This assessment has revealed evidence of RECs associated with the subject property.

2.0 INTRODUCTION

ECT conducted a Phase I ESA of the property located west of the intersection of Southeast Seventh and Southeast Seventh Street Avenue in Gainesville, Alachua County, Florida 32601 (see Figure 1). The subject property is a former well field and has an asphalt pavement area used for storage of GRU equipment and transformers. The subject property is located in an area of primarily commercial and residential land uses.

2.1 PURPOSE

The client requested that ECT conduct a Phase I ESA of the subject site. The objective of the Phase I ESA is to identify RECs in connection with the property, to the extent feasible, pursuant to the processes prescribed in ASTM Practice E 1527-05 guidelines. A REC is defined by ASTM as the presence or likely presence of any hazardous substances or petroleum products on a property under conditions that indicate an existing release, a past release, or the material threat of a release of any hazardous substances or petroleum products into structures on the property or into the ground, ground water, or surface water of the property. The term includes hazardous substances or petroleum products even under conditions in compliance with laws. The term REC is not intended to include *de minimis* conditions that generally do not present a material risk of harm to public health or the environment and that generally would not be the subject of an enforcement action if brought to the attention of appropriate governmental agencies.

This Phase I ESA includes information gathered from federal, state, and local agencies; personal interviews with people familiar with the subject property and surrounding properties; and a site visit conducted by ECT representatives. The report is intended to meet the due diligence requirements of ASTM Practice E 1527-05.

2.2 DETAILED SCOPE OF SERVICES

The Phase I ESA conducted by ECT included, but was not limited to, the following services:

- A site visit of the subject property to look for evidence of the release(s) of hazardous materials and petroleum products and to assess the potential for onsite releases of hazardous materials and petroleum products.
- Drive-by observations of adjacent properties and the site vicinity.
- Interviews with people familiar with the subject site, as available.
- Review of regulatory agency file information.
- Review of historical documents, as available.
- Preparation of a report presenting the Phase I ESA findings including a summary of conclusions and recommendations.

2.3 SIGNIFICANT ASSUMPTIONS

The purpose of this Phase I ESA is to provide appropriate inquiry into the previous use of the subject property consistent with good commercial and customary practice in an effort to minimize liability. ECT assumes that the information provided by Ms. Regina Embry (GRU environmental contact), the regulatory database electronic search report provider, and the regulatory agencies is true and reliable.

2.4 LIMITATIONS AND EXCEPTIONS

The opinions and recommendations presented in this report are based upon the scope of services, information obtained through the performance of the services, and the schedule as agreed upon by ECT and the party for whom this report was originally prepared. This report is an instrument of professional service and was prepared in accordance with the generally accepted standards and level of skill and care under similar conditions and circumstances established by the environmental consulting industry. No representation, warranty, or guarantee, expressed or implied, is intended or given. To the extent that ECT relied upon any information prepared by other parties not under contract to ECT, ECT makes no representation as to the accuracy or completeness of such information. This report is expressly for the sole and exclusive use of the party for whom this report was

originally prepared for a particular purpose. Only the party for whom this report was originally prepared and/or other specifically named parties have the right to make use of and rely upon this report. Reuse of this report or any portion thereof for other than its intended purpose, or if modified, or if used by third parties, shall be at the user's sole risk.

The findings presented in this report apply solely to site conditions existing at the time when ECT's assessment was performed. It must be recognized, however, that an ESA is intended for the purpose of determining the potential for contamination through limited research and investigative activities and in no way represents a conclusive or complete site characterization. Conditions in other parts of the project site may vary from those at the locations where data were collected. ECT's ability to interpret investigation results is related to the availability of the data and the extent of the investigation activities. As such, 100 percent confidence in ESA conclusions cannot reasonably be achieved.

ECT, therefore, does not provide any guarantees, certifications, or warranties that a property is free from environmental contamination. Furthermore, nothing contained in this document shall relieve any other party of its responsibility to abide by contract documents and applicable laws, codes, regulations, or standards.

2.5 SPECIAL TERMS AND CONDITIONS

The scope of work for this Phase I ESA did not include testing of electrical equipment for the potential presence of PCBs or the assessment of natural hazards such as naturally occurring asbestos or methane gas, assessment of the potential presence of radionuclides, or assessment of nonchemical hazards such as the potential for damage from earthquakes or floods. This Phase I ESA also did not include an extensive assessment of the environmental compliance status of the subject property or of the businesses operating onsite, or a health-based risk assessment.

2.6 <u>USER RELIANCE</u>

This Phase I ESA was conducted for the use of and reliance by the City of Gainesville. No use of the information contained in this report by others is permissible without receiving prior written authorization to do so from ECT. ECT is not responsible for independent conclusions, opinions, or recommendations made by others or otherwise based on the findings presented in this report.

3.0 SITE DESCRIPTION

This section presents a general overview of the subject property, onsite improvements, and surrounding properties.

3.1 LOCATION AND LEGAL DESCRIPTION

The parcel of land consists of a former well field, an asphalt pavement area, and a retention pond area. Located on the southeast portion of the parcel is the dry retention pond. Stretching from the east to the west in the center of the parcel is an asphalt pavement. GRU equipment, supplies, and transformers are stored on the area of asphalt pavement. On the north portion of the parcel is the former well field area, which appears to have a former concrete slab that is overgrown plants. The property is approximately 248,845 square feet (6.40 acre), bordered on the north by Southeast Seventh Avenue and south by Southeast Seventh Street; and is surrounded by some residential, additional GRU commercial property, an oil company, and a power plant. The Alachua County Property Appraiser's Office information indicates that the property is owned by the City of Gainesville.

3.2 SITE AND VICINITY GENERAL CHARACTERISTICS

A site vicinity map and a site map are presented as Figure 1. The adjacent properties are developed with residences and an oil company to the east, GRU buildings and a power plant to the north, a substation to the west, and a fire station to the south.

3.3 CURRENT USE OF THE PROPERTY

The subject property is currently owned by the City of Gainesville and is being used for storage of transformers and equipment for GRU.

3.4 <u>DESCRIPTIONS OF STRUCTURES, ROADS, AND OTHER IMPROVE-MENTS ON THE SITE</u>

3.4.1 GENERAL DESCRIPTION OF STRUCTURES

There are no structures on the subject property.

3.4.2 ROADS

Access to the property is via Southeast Seventh Avenue.

3.4.3 POTABLE WATER SUPPLY

According to the site contact, potable water is supplied by the City of Gainesville.

3.4.4 SEWAGE DISPOSAL SYSTEM

According to the site contact, sanitary sewer service is supplied by the City of Gaines-ville.

3.4.5 CURRENT USES OF THE ADJOINING PROPERTIES

Commercial establishments and a substation abut the subject site.

4.0 USER-PROVIDED INFORMATION

This section identifies information provided to ECT by Ms. Regina Embry of GRU.

4.1 <u>TITLE RECORDS</u>

No title records were provided to ECT by the client.

4.2 ENVIRONMENTAL LIENS OR ACTIVITY AND USE LIMITATIONS

Ms. Regina Embry (GRU environmental contact) was asked the following questions as part of the assessment:

- Are you aware of any environmental cleanup liens against the property that are filed or recorded under federal, tribal, state or local law?
- Are you aware of any activity or land use limitations, such as engineering controls, land use restrictions, or institutional controls that are in place at the site and/or have been filed or recorded in a registry under federal, tribal, state or local law?

Ms. Embry stated no to both questions.

4.3 SPECIALIZED KNOWLEDGE

Ms. Embry was asked the following questions as part of the assessment:

- Do you have any specialized knowledge or experience related to the property or nearby properties? For example, are you involved in the same line of business as the current or former occupants of the property or an adjoining property so that you would have specialized knowledge of the chemicals and processes used by this type of business?
- Are you aware of commonly known or reasonably ascertainable information about the property that would help the environmental professional to identify conditions indicative of releases or threatened releases?
- Do you know the past uses of the property?

- Do you know of specific chemicals that are present or once were present at the property?
- Do you know of spills or other chemical releases that have taken place at the property?
- Do you know of any environmental cleanups that have taken place at the property?
- Do you know of any pending, threatened, or past litigation relevant to hazardous substances or petroleum products in, on, or from the property?
- Do you know of any pending, threatened, or past administrative proceedings relevant to hazardous substances or petroleum products in, on, or from the property?
- Do you know of any notices from any governmental entity regarding any possible violation of environmental laws or possible liability relating to hazardous substances or petroleum products?

Ms. Embry stated that she was an engineer for GRU, as an internal consultant for potential environmental impact/considerations. She also stated that she was familiar with the chemicals currently present on the property. She answered no to the remaining questions.

4.4 COMMONLY KNOWN OR REASONABLY ASCERTAINABLE INFOR-MATION

Ms. Embry was asked the following question as part of the assessment:

• Based on your knowledge and experience related to the property, are there any obvious indicators that point to the presence or likely presence of contamination at the property?

Ms. Embry stated no to the question.

4.5 <u>VALUATION REDUCTION FOR ENVIRONMENTAL ISSUES</u>

Ms. Embry was asked whether the purchase price for this property reasonably reflects the fair market value of the property.

Ms. Embry answered no to the question.

4.6 OWNER, PROPERTY MANAGER, AND OCCUPANT INFORMATION

City of Gainesville currently owns the subject property. Mr. Ralph Wisco was identified as the site contact, and Ms. Regina Embry was identified as the environmental contact.

4.7 REASON FOR PERFORMING PHASE I

The reason for performing the Phase I ESA is to assess the presence/absence of RECs in accordance with the ASTM standard.

4.8 OTHER

No other information was provided.

5.0 RECORDS REVIEW

The following section presents the results of a review of readily ascertainable federal and state regulatory agency files obtained through an electronic search of the records and a historical records review, including aerial photographs, topographic maps, Sanborn fire insurance maps, and city directories pertaining to the subject property, adjacent properties, and proximate properties.

5.1 STANDARD ENVIRONMENTAL RECORD SOURCES

Regulatory agency database information was obtained from Environmental Database Resources, Inc. (EDR), which maps and lists properties in federal and state environmental databases with existing conditions or status that may have the potential to affect the subject site. The report is provided as Appendix A.

5.1.1 FEDERAL ENVIRONMENTAL RECORD SOURCES

The following federal databases were reviewed in accordance with the ASTM Practice E 1527-05 requirements:

5.1.1.1 National Priorities List (NPL; 1.0-mile)

The National Priorities List (NPL) is a subset of the Comprehensive Environmental Response, Compensation, and Liability Information System (CERCLIS) and identifies over 1,200 sites for priority cleanup under the Superfund program. An NPL site must meet or surpass a predetermined hazard ranking system score, be chosen as a state's top priority site, or meet three specific criteria set jointly by the U.S. Department of Health and Human Services and the U.S. Environmental Protection Agency (EPA). Source: EPA.

There are no listed NPL properties within 1.0-mile radius of the subject property.

5.1.1.2 Delisted NPL Site List (NPL; 1.0-mile)

The Delisted NPL Site List includes properties that have been delisted from the NPL.

There are no delisted NPL properties within 0.5-mile radius of the subject property.

5.1.1.3 <u>Comprehensive Environmental Response, Compensation, and Liability Information System (CERCLIS; 0.5-mile)</u>

The CERCLIS database contains data on potentially hazardous waste sites that have been reported to EPA by states, municipalities, private companies, and private persons pursuant to the Comprehensive Environmental Response, Compensation, and Liability Act (CERCLA). The CERCLIS list includes sites that are either proposed for the NPL or in the screening and assessment phase for possible inclusion on the NPL. Source: EPA/National Technical Information Service (NTIS).

There is one CERCLIS facility listed within 0.5-mile radius of the subject property.

Gainesville Gasification Plant, at 710 Southeast 2nd Street, is located approximately 0.29 mile to the west-southwest of the subject property. The site was previously occupied by a coal gasification facility. As of August 29, 2000, the State is handling the site as a special case that occurred prior to the Florida Department of Environmental Protection (FDEP)/EPA Memorandum of Understanding regarding Brownfield sites.

5.1.1.4 <u>CERCLIS-No Further Remedial Action Planned (CERCLIS-NFRAP;</u> 0.5-mile)

The CERCLIS-NFRAP database contains data on sites where, following an initial investigation, no contamination was found, contamination was removed quickly without the need for the site to be placed on the NPL, or the contamination was not serious enough to require federal Superfund action or NPL consideration. Source: EPA/NTIS.

There are no CERCLIS-NFRAP listed properties within 0.5-mile radius of the subject property.

5.1.1.5 Corrective Action Report (CORRACTS; 1.0-mile)

The CORRACTS database identifies hazardous waste handlers with Resource Conservation and Recovery Act (RCRA) corrective action activity. Source: EPA.

There are no CORRACTS listed facilities within a 1.0-mile radius of the subject property.

5.1.1.6 Resource Conservation and Recovery Act (RCRA) Treatment, Storage, and Disposal (TSD) Facilities (0.5-mile)

The RCRA TSD Facilities database includes selected information on facilities that generate, transport, store, treat, and/or dispose of hazardous waste, as defined by RCRA.

There are no listed TSD properties within 0.5-mile radius of the subject property.

5.1.1.7 RCRA Generators Lists (Site and Adjoining Properties)

RCRA large-quantity generators (LQG) are those facilities that generate at least 1,000 kilograms per month (kg/month) of nonacutely hazardous waste or meet other applicable RCRA requirements. Resource Conservation and Recovery Information System (RCRIS) small-quantity generators (SQG) generate between 100 and 1,000 kg/month of nonacutely hazardous waste or meet other applicable RCRA requirements.

The subject and adjoining properties contain eight listed RCRA-SQG facilities within a 0.5-mile radius of the subject property.

USGSA, at 401 Southeast First Avenue, is located approximately 0.34 mile to the northwest of the subject property. On April 17, 1997, there were two violations determined for this site. Both achieved compliance April 21, 1997.

Harfred Auto Imports, at 506 East University Avenue, is located approximately 0.37 mile to the north-northwest of the subject property. On September 24, 1987, there was one violation determined for this site. The site achieved compliance October 1, 1987.

Lewis Oil Company Inc., at 701 Southeast Seventh Street, is located approximately 0.08 mile to the east of the subject property. No violations were found at this site.

GRU Op Centers is located at 555 Southeast Fifth Avenue. No violations were found at the site.

GRU Utilities Fleet Management is located at 405 Southeast Fifth Avenue. No violations were found at the site.

Texaco #246710220, at 621 Southeast Depot Avenue, is located approximately 0.24 mile to the west-southwest of the subject property. No violations were found at this site.

Ahrens Z Car Specialists Inc., at 604 Southeast Second Street, is located approximately 0.28 mile to the west of the subject property. No violations were found at this site.

John R. Kelly Generating Station, at 605 Southeast Third Street, is located approximately 0.24 mile to the west of the subject property. No violations were found at this site.

5.1.1.8 Federal Institutional Control/Engineering Control Registries (Site only)

Federal institutional control and engineering control registries were requested in the database search. The subject property is not identified on either registry.

5.1.1.9 <u>Emergency Response Notification System (ERNS; Site Only)</u>

ERNS is a national database that records and stores information on reported releases of oil and hazardous substances. The database contains information on spill reports made to federal authorities including the EPA, U.S. Coast Guard, National Response Center, and Department of Transportation.

The subject property is not listed on the ERNS database.

5.1.1.10 PCB Activity Database (PADS)

The PCB activity database identifies generators, transporters, commercial storers, and/or brokers or disposers of PCBs who are required to notify EPA of such activities. The source of this database is the EPA.

GRU Op Centers is located at 555 Southeast Fifth Avenue. No violations were found at the site.

5.1.1.11 Facility Index System (FINDS)

The Facility Index System contains both facility information and "pointers" to other sources of information that contain more detail. These include: RCRIS; Permit Compliance System (PCS); Aerometric Information Retrieval System (AIRS); FATES (FIFRA [Federal Insecticide Fungicide Rodenticide Act] and TSCA Enforcement System, FTTS [FIFRA/TSCA Tracking System]; CERCLIS; DOCKET (Enforcement Docket used to manage and track information on civil judicial enforcement cases for all environmental statues); Federal Underground Injection Control (FURS); Federal Reporting Data System (FRDS); Surface Impoundments (SIA); TSCA Chemicals in Commerce Information System (CICS); PADS; RCRA-J (medical waste transporters/disposers); TRIS; and TSCA. The source of this database is the EPA/NTIS.

The subject and adjoining properties contain two listed FINDS facilities within a 0.5-mile radius of the subject property.

Lewis Oil Company Inc., at 701 Southeast Seventh Street, is located approximately 0.08 mile to the east of the subject property. No violations were listed at this site.

GRU Op Centers is located at 555 Southeast Fifth Avenue. No violations were listed at the site.

5.1.1.12 Aboveground Storage Tanks (ASTs)

Shortly after the September 11 event, FDEP was instructed to remove the detail about some of the storage tank facilities in the state from their reports. Federal-owned facilities and bulk storage facilities are included in that set.

The subject and adjoining properties contain four listed AST facilities within a 0.5-mile radius of the subject property.

Gainesville City Fleet Maintenance Facility is located at 400 Southeast Fifth Avenue. On December 1, 2003, one 500-gallon fuel oil-onsite heat AST was removed from the site. Currently, there is one 100-gallon misc. petrol-based product AST, one 250-gallon waste oil AST, one 500-gallon waste oil AST, and two 500-gallon fuel oil-onsite heat ASTs in service.

Gainesville City Regional Utilities is located at 555 Southeast Fifth Avenue. Currently, there are two 10,000-gallon miscellaneous petroleum based product (mineral oil) ASTs, one 2,500-gallon miscellaneous petroleum based product (mineral oil) AST, and one 750-gallon miscellaneous petroleum based (mineral oil) AST. There were also six 5-gallon fuel oil-onsite heat ASTs listed under the subject property address. On May 1, 2004, five 65-gallon fuel oil-onsite heat ASTs were removed.

GRU Administration Building, at 301 Southeast Fourth Avenue is located approximately 0.26 mile to the west-northwest of the subject property. Currently, there is one 4,200-gallon emergency generator diesel AST in service.

Rinker Materials Gainesville PLT, at 900 Southeast Fourth Street, is located approximately 0.29 mile to the south-southwest of the subject property. On July 31, 1988, one 275-gallon vehicular diesel AST was removed.

5.1.2 STATE ENVIRONMENTAL RECORD SOURCES

The following state databases were reviewed in accordance with the ASTM Practice E 1527-05 requirements.

5.1.2.1 <u>State-Equivalent CERCLIS Hazardous Waste Sites (SHWS/State Sites; 1.0-mile)</u>

The state hazardous waste database lists potential or confirmed hazardous substance release properties.

There are no properties listed on this database within 1.0-mile radius of the subject property.

5.1.2.2 State/Tribal SWF (0.5-mile)

This database is an inventory of solid waste disposal facilities or landfills. These may be active or inactive facilities or open dumps that failed to meet RCRA Section 2004 criteria for solid waste landfills or disposal sites.

There is one landfill or solid waste facility listed within 0.5 mile of the subject property.

O'Steen Brothers CDS, at 1.5 miles south of Archer Road/State Road 24 located within 0.5 mile north-northwest of the subject property is currently closed with no monitoring.

5.1.2.3 <u>State/Tribal Leaking Underground Storage Tank Database (LUST; 0.5-mile)</u>

The Leaking Underground Storage Tank incident reports contain an inventory of reported LUST incidents. The data comes from FDEP's PCT01-Petroluem Contamination Detail Report.

There are 34 LUST facilities listed within 0.5-mile radius of the subject property.

Gainesville City Fleet Maintenance Facility is located at 400 Southeast Fifth Avenue. There were six discharges on January 29, 1987. Remedial action (RA)-ongoing cleanup was required. The cleanup work status is inactive. The facility has been assigned a site priority score of 10. The status of the site is facility open.

Moody and Salzman, at 506 East University Avenue, is located approximately 0.37 mile to the north-northwest of the subject property. There were four discharges on December 22, 1988. RA-ongoing cleanup was required. The cleanup work status is active. The facility has been assigned a site priority score of 46. The status of the site is facility closed.

Gainesville City Fire Station No. 1, at 427 South Main Street, is located approximately 0.4 mile to the west of the subject property. There were three discharges on April 14, 1989. Cleanup was required, and No Further Action (NFA) completed on July 5, 1991. The status of the site is facility closed.

Cavalier Products Inc., at 404 South Main Street, is located approximately 0.41 mile to the west-northwest of the subject property. There were four discharges on June 26, 1988. RA-ongoing cleanup was required. The cleanup work status is active. The facility has been assigned a site priority score of 79. The status of the site is facility closed.

Tenneco #7408, at 403 South Main Street, is located approximately 0.41 mile to the west-northwest of the subject property. There were four discharges on February 24, 1986. RA-ongoing cleanup was required. The cleanup work status is active. The facility has been assigned a site priority score of 79. The status of the site is facility closed.

Gate #112, at 905 East University Avenue, is located approximately 0.41 mile to the north-northeast of the subject property. There were five discharges on April 1, 1987. RA-ongoing cleanup was required. The cleanup work status is active. The facility has been assigned a site priority score of 32. The status of the site is facility closed.

Ed's Beverage Mart, at 904 East University Avenue, is located approximately 0.41 mile to the north-northeast of the subject property. There were four discharges on December 18, 1986. Cleanup was required. On December 19, 2003, the discharge cleanup status is Site Rehabilitation Completion Report (SRCR)-complete. The facility has been assigned a site priority score of 85. The status of the site is facility closed.

Fleet Fuel Center #2, at 905 East University Avenue, is located approximately 0.41 mile to the north-northeast of the subject property. There were five discharges on August 30, 1988. Cleanup was required. On December 19, 2003, the discharge cleanup status is SRCR-complete. The facility has been assigned a site priority score of 85. The status of the site is facility closed.

Sun Circle Inc., at 310 South Main Street, is located approximately 0.42 mile to the west-northwest of the subject property. There were four discharges on November 6, 1987. Cleanup was required. On January 5, 2004, the discharge cleanup status is NFA complete. The facility has been assigned a site priority score of 27. The status of the site is facility closed.

Coca Cola Bottling Co., at 929 East University Avenue, is located approximately 0.42 mile to the northeast of the subject property. There were five discharges on June 29, 1989. Cleanup was required. On November 4, 1994, the discharge cleanup status is SRCR complete. The status of the site is facility closed.

Pop-A-Top II, at 930 East University Avenue, is located approximately 0.42 mile to the northeast of the subject property. There were four discharges on July 5, 1988. RA-ongoing cleanup was required. The cleanup work status is active. The facility has been assigned a site priority score of 45. The status of the site is facility closed.

Media Image Photography, at 21 Southeast Second Place, is located approximately 0.43 mile to the west-northwest of the subject property. There were four discharges on December 20, 1988. Cleanup was required. On July 29, 1991, the discharge cleanup status is NFA complete. The facility has been assigned a site priority score of 56. The status of the site is facility closed.

Corner Station Inc., at 223 South Main Street, is located approximately 0.44 mile to the west-northwest of the subject property. There were four discharges on February 25, 1988. RA-ongoing cleanup was required. The cleanup work status is active. The facility has been assigned a site priority score of 79. The status of the site is facility closed.

Swifty Mart #634, at 1007 East University Avenue, is located approximately 0.47 mile to the northeast of the subject property. There were three discharges on December 8, 1987. Cleanup was required, Eligible No Task Level Data (ENTD). The cleanup work status is

inactive. The facility has been assigned a site priority score of 30. The status of the site is facility closed.

Scruggs and Carmichael Property, at 1 Southeast First Avenue, is located approximately 0.49 mile to the northwest of the subject property. There were three discharges on January 11, 1999. RA-ongoing cleanup was required. The cleanup work status is active. The facility has been assigned a site priority score of 9. The status of the site is facility closed.

Gainesville Marine, Inc., at 1030 East University Avenue, is located approximately 0.50-mile to the northeast of the subject property. There were five discharges on July 19, 1993. Cleanup was required. On July 29, 1994, the discharge cleanup status is SRCR complete. The facility has been assigned a site priority score of 6. The status of the site is facility closed.

Chevron-Franks Eastside, at 1059 East University Avenue, is located approximately 0.50 mile to the northeast of the subject property. There were five discharges on June 20, 1988. Site Assessment (SA)-ongoing cleanup was required. The cleanup work status is active. The facility has been assigned a site priority score of 6. The status of the site is facility closed.

Sprint #1307, at 20 Waldo Road Northeast, is located approximately 0.50 mile to the northeast of the subject property. There were four discharges on June 2, 1988. Cleanup was required. On June 13, 1995, the discharge cleanup status is NFA-complete. The facility has been assigned a site priority score of 26. The status of the site is facility open.

Gator Marine, at 1221 East University Avenue, is located approximately 0.50 mile to the east-northeast of the subject property. There were four discharges on March 18, 1991. Cleanup was required, ENTD. The cleanup work status is inactive. The facility has been assigned a site priority score of 10. The status of the site is facility closed.

Alachua County Sheriff's Office, at 913 Southeast Fifth Street, is located approximately 0.50 mile to the south-southwest of the subject property. There were four discharges on March 07, 1988. RA-ongoing cleanup was required. The cleanup work status is active. The facility has been assigned a site priority score of 31. The status of the site is facility closed.

Rinker Materials Gainesville PLT, at 900 Southeast Fourth Street, is located approximately 0.29 mile to the south-southwest of the subject property. There were four discharges on December 8, 1995. RA-ongoing cleanup was required. Cleanup was required. On April 6, 2005, the discharge cleanup status is SRCR complete. The facility has been assigned a site priority score of 5. The status of the site is facility closed.

Continental Imports, at 604 Southeast Second Street, is located approximately 0.28 mile to the south-southwest of the subject property. There were four discharges on December 30, 1988. Cleanup was required. On March 24, 1992, the discharge cleanup status is NFA complete. The facility has been assigned a site priority score of 56. The status of the site is facility closed.

Poole Roofing and Sheet Metal, at 710 Southeast Second Street, is located approximately 0.29 mile to the west-southwest of the subject property. There were four discharges on August 30, 1988. RA-ongoing cleanup was required. The cleanup work status is active. The facility has been assigned a site priority score of 41. The status of the site is facility closed.

Ferber and Osteen Roofing and Sheet Metal, at 710 Southeast Ninth Place, is located approximately 0.29 mile to the south of the subject property. There were three discharges on December 27, 1988. Cleanup was not required. On May 29, 2001, the discharge cleanup status is Not Required (NREQ)-complete. The status of the site is facility closed.

Gainesville Food Store, at 1030 Southeast Fourth Avenue, is located approximately 0.33 mile to the east northeast of the subject property. There were four discharges on De-

cember 29, 1986. Cleanup was required. On October 9, 2000, the discharge cleanup status is Partially Eligible, No Task Level Data (PNTD)-inactive. The facility has been assigned a site priority score of 10. The status of the site is facility closed.

Jimmy's Auto Mart, at 944 Southeast Fourth Street, is located approximately 0.35 mile to the south-southwest of the subject property. There were four discharges on August 21, 1990. Cleanup was required. On February 26, 1996, the discharge cleanup status is NFA-complete. The facility has been assigned a site priority score of 96. The status of the site is facility closed.

Shannon's Auto Service, at 1005 Southeast Fourth Street, is located approximately 0.39 mile to the south-southwest of the subject property. There were three discharges on March 29, 1991. Cleanup was not required. On May 29, 2001, the discharge cleanup status is NREQ-complete. The status of the site is facility closed.

Viper Boats, at 1106 Southeast Fourth Avenue, is located approximately 0.43 mile to the east-northeast of the subject property. There were four discharges on December 20, 1988. Cleanup was required. On October 9, 2000, the discharge cleanup status is ENTD-inactive. The facility has been assigned a site priority score of 10. The status of the site is facility closed.

Gas Depot, at 801 South Main Street, is located approximately 0.44 mile to the west-southwest of the subject property. There were six discharges on December 27, 1988. RA-ongoing cleanup was required. The cleanup work status is active. The facility has been assigned a site priority score of 10. The status of the site is facility closed.

Gainesville City Regional Transit System, at 100 Southeast Tenth Avenue, is located approximately 0.4 mile to the south-southwest of the subject property. There were four discharges on January 29, 1987. Cleanup was required. On October 9, 2000, the discharge cleanup status is ENTD-inactive. The facility has been assigned a site priority score of 9. The status of the site is facility open.

Florida Rock Industries Inc./Denny Division, at 924 South Main Street, is located approximately 0.50 mile to the west-southwest of the subject property. There were four discharges on September, 1988. Cleanup was required. On October 9, 2000, the discharge cleanup status is ENTD inactive. The facility has been assigned a site priority score of 5. The status of the site is facility open.

Alachua County School Board Jay Williams Elementary, at 1245 Southeast Seventh Avenue, is located approximately 0.50 mile to the east of the subject property. There were four discharges on December 1, 1988. Cleanup was required. On October 9, 2000, the discharge cleanup status is ENTD inactive. The facility has been assigned a site priority score of 9. The status of the site is facility closed.

Coleman Oil Company, at 907 Southwest Third Street, is located approximately 0.50 mile to the west-southwest of the subject property. There were six discharges on December 30, 1988. RA-ongoing cleanup was required. The cleanup work status is active. The facility has been assigned a site priority score of 46. The status of the site is facility closed.

Cemex, Inc.-Gainesville Readymix PLT, at 305 Southwest Depot Avenue, is located approximately 0.50 mile to the west-southwest of the subject property. There were five discharges on November 7, 1989. Cleanup was required. On October 9, 2000, the discharge cleanup status is ENTD inactive. The facility has been assigned a site priority score of 6. The status of the site is facility open.

5.1.2.4 <u>State/Tribal Registered Underground Storage Tank (UST; Site and Adjoining Properties)</u>

The Underground Storage Tank database contains registered USTs. Shortly after the September 11 event, FDEP was instructed to remove the detail about some of the storage tank facilities in the state from their reports. Federal-owned facilities and bulk storage facilities are included in that set.

There are 11 properties listed within 0.25-mile of the subject site.

Gainesville City Fleet Maintenance Facility is located at 400 Southeast Fifth Avenue adjacent to the subject site. Currently, there are three listed USTs onsite. There is one 20,000-gallon vehicular diesel UST, one 15,000-gallon unleaded gas UST, and one 6,000-gallon unleaded gas UST. Nine USTs have been removed. The status of the site is open.

Jimmy's Auto Mart, at 944 Southeast Fourth Street, is located approximately 0.35 mile to the south-southwest of the subject property. There are currently no USTs onsite. One 1,000-gallon unleaded gas UST was removed on August 31, 1990. The status of the site is closed.

Moody and Salzman, at 506 East University Avenue, is located approximately 0.37 mile to the north-northwest of the subject property. No information was reported on this site. The status of the site is facility closed.

Harvey's Market, at 802 Southeast Seventh Avenue, is located approximately 0.17 mile to the east-southeast of the subject property. There are currently no USTs onsite. Two 550-gallon unleaded gas USTs and one 287-gallon kerosene UST were removed on August 31, 1990. The status of the site is closed.

Alachua County Sheriff's Office, at 913 Southeast Fifth Street, is located approximately 0.25 mile to the south-southwest of the subject property. There are currently no USTs on site. One 2,000-gallon and two 1,000-gallon unleaded gas USTs were removed on August 31, 1988. The status of the site is closed.

Rinker Materials Gainesville PLT, at 900 Southeast Fourth Street, is located approximately 0.29 mile to the south-southwest of the subject property. There are currently no USTs onsite. One 2,000-gallon and one 1,000-gallon vehicular diesel USTs were removed on November 1, 2003. The status of the site is closed.

Continental Imports, at 604 Southeast Second Street, is located approximately 0.28 mile to the south-southwest of the subject property. There are currently no USTs onsite. Four 3,000-gallon waste oil USTs were removed on October 31, 1989. The facility has been assigned a site priority score of 56. The status of the site is facility closed.

Poole Roofing and Sheet Metal, at 710 Southeast Second Street, is located approximately 0.29 mile to the west-southwest of the subject property. There are currently no USTs on-site. One 1,000-gallon unleaded gas UST was removed on August 31, 1991. One 550-gallon leaded gas UST was removed on June 30, 1990. The status of the site is facility closed.

Ferber and Osteen Roofing and Sheet Metal, at 710 Southeast Ninth Place, is located approximately 0.29 mile to the south of the subject property. There are currently no USTs onsite. One 4,000-gallon and one 888-gallon leaded gas USTs have been removed at an unknown date. The status of the site is facility closed.

Gainesville Food Store, at 1030 Southeast Fourth Avenue, is located approximately 0.33 mile to the east-northeast of the subject property. There are currently no USTs onsite. Two 3,000-gallon unleaded gas, one 4,000-gallon unleaded gas, one 888-gallon kerosene, and one 888-gallon waste oil USTs were removed by September 1995. The status of the site is facility closed.

Jimmy's Auto Mart, at 944 Southeast Fourth Street, is located approximately 0.35 mile to the south-southwest of the subject property. There are currently no USTs onsite. One 1,000-gallon unleaded gas UST was removed August 31, 1990. The status of the site is facility closed.

5.1.2.5 <u>State/Tribal Institutional Control/Engineering Control Registries (Site Only)</u>

This database contains registry entries for institutional and engineering controls.

There are no properties listed within 0.5-mile radius of the subject property.

5.1.2.6 <u>State/Tribal Voluntary Cleanup Sites (0.5-mile)</u>

This database contains listings for current voluntary cleanup sites.

There is one property listed within 0.5-mile of the subject site.

Poole Roofing and Sheet Metal, at 710 Southeast 2nd Street, is located approximately 0.29 mile to the west-southwest of the subject property. A voluntary cleanup agreement has been executed for this site. The facility status is open.

5.1.2.7 State and Tribal Brownfield Sites (0.5-mile)

This database contains listings for current Brownfield sites.

There is one property listed within 0.5-mile radius of the subject site.

Gainesville Area, in Gainesville, Florida, is located approximately 0.23 mile to the west of the subject property. The Brownfield site contains three areas of acreage. The first area contains 26 acres, and is in the water management district of St. Johns River Water Management District (SJRWMD). The second area was a former CSX property, and is awaiting cleanup for a 25-acre area. The third area contains the GRU/Pool Roofing site and contains 2 acres undergoing active site remediation.

5.1.2.8 Florida Priority Cleaners (FPC; 0.5 mile)

The Florida Priority Cleaners list comes from the FDEP.

There is one property listed within 0.5-mile radius of the subject site.

S&S Cleaners, Inc., at 503 Southwest Third Street, is located approximately 0.5 mile to the west of the subject property. The facility is an open drycleaners. The score of the facility is a 30.

5.2 ADDITIONAL ENVIRONMENTAL RECORD SOURCES

No other additional database records were provided in the database search report.

5.3 PHYSICAL SETTING SOURCE(S)

The U.S. Geological Survey (USGS) 7.5-minute quadrangle map of Gainesville East, Florida was reviewed. The subject property is at an elevation about 135 feet above mean sea level (ft-msl). The surrounding area has a slope predominantly towards the southeast.

5.4 HISTORICAL USE INFORMATION ON THE PROPERTY

To evaluate historical use of the property, ECT reviewed readily available topographic maps, aerial photographs, and street directories.

5.4.1 TOPOGRAPHIC MAPS

ECT reviewed the USGS 7.5-minute series quadrangle map of Gainesville East, Florida. This map was retrieved from www.topozone.com and is dated 1966. Three water tank structures are depicted on the northwest portion of the subject property. The roads in the vicinity of the site are depicted. There also appears to be a railroad running along the north boundary of the subject property. A copy of the map is provided as Figure 1.

5.4.2 **AERIAL PHOTOGRAPHS**

Historical aerial photographs were obtained from the Florida Department of Transportation Department Surveying and Mapping Office for the years 1964, 1971, 1982, 1994, and 2004. The aerial photographs for the years 1937, 1949, 1956, 1961, and 1968 were acquired from the University of Florida Map Library. The photographs were reviewed to identify former land uses onsite and in the vicinity of the subject property. The photographs consisted of low-altitude, black-and-white photographs. Brief descriptions of the subject property and vicinity, as observed in the aerial photographs, are presented below. Figure 2 is a copy of the 1961 aerial photograph which shows the beginning of the construction phase on the property.

In the 1937 aerial photograph, the subject property appears to be mostly cleared land with some residential. The subject property remains mostly residential with some wooded area in the 1949 and 1956 aerial photographs. In the 1956 aerial photograph the substation is shown to the west of the subject property. The 1961 aerial photograph is shown in Figure 2. In the 1961, 1964, 1968, and 1971 aerial photographs, the west portion of the subject property has been completely cleared with some residential to the east. Also, in the 1968 aerial photograph, there appears to be possible PCB containing transformers shown on the dirt near the eastern portion of the subject property. It appears that some of the residential buildings have been removed or converted to commercial along the eastern portion of the property in the 1982 aerial photograph. A long building on the west-northwest side and a building on the west-southwest side of the property are shown in the 1982 aerial photograph. No changes were apparent in the 1994 aerial photograph. Three commercial buildings, no residential buildings, and a parking area are shown in the 2004 aerial photograph.

Based on the 1968 aerial photograph, potential evidence of environmental impairment to the subject site was observed from the aerial photography review.

5.4.3 STREET DIRECTORIES

ECT reviewed historical city directories at the Alachua County Public Library. Historical suburban directories as published by R. J. Polk & Company were reviewed at generally 1-to 2-year intervals from 1948 to 2006. The subject property had no address or listing for any of the city directories.

5.4.4 FIRE INSURANCE MAPS

Sanborn fire insurance maps were not researched for the subject property.

5.5 HISTORICAL USE INFORMATION ON ADJOINING PROPERTIES

To evaluate the historical use of the adjacent properties, ECT reviewed readily available topographic maps, aerial photographs, and street directories.

5.5.1 TOPOGRAPHIC MAPS

A review of the available topographic map indicates that the adjacent roadway network is depicted. The power plant is shown to the northwest of the subject property. In addition, a substation is shown to the west, and a jail is shown south of the subject property. This map was retrieved from www.topozone.com and is dated 1966. A copy of this map is provided as Figure 1.

5.5.2 **AERIAL PHOTOGRAPHS**

In the 1937 aerial photograph, the northeast, east and west adjoining properties appear to be residential. Northwest of the subject property appears to be commercial. In the 1949 aerial photograph, there is commercial development to the north. More commercial developed is shown to the west and southwest in the 1956 aerial photograph.

In the 1961 to 2004 aerial photograph, commercial development can be seen in the north, northwest, south, and west. Residential areas remain to the east of the subject property.

5.5.3 STREET DIRECTORIES

ECT reviewed historical city directories at the Alachua County Public Library. Historical suburban directories as published by R. J. Polk & Company were reviewed at generally 1-to 2-year intervals from 1948 to 2006. The property located east of the subject site at 621 Southeast Seventh Avenue has been the Lewis Oil Company Inc. since 1992. Prior to 1992, there was no address listed.

5.5.4 FIRE INSURANCE MAPS

Sanborn fire insurance maps were not researched for the adjoining properties.

5.6 WETLANDS

The National Wetlands Inventory (NWI) Web site was researched to determine if any wetland areas are shown on or abutting the subject property. No wetlands are shown in the immediate area. The quadrangle map did not indicate any wetland features onsite. No obvious wetland areas were observed onsite.

6.0 SITE RECONNAISSANCE

On July 20, 2007, Ms. Kacie Blue, an associate engineer at ECT, performed an assessment of the subject property to observe general site conditions and indications of the possible release(s) of chemicals to the subsurface. A walkover site inspection was conducted to identify visible evidence of RECs. Mr. Ralph Wisco of the GRU Operation Center was available to accompany ECT during the site inspection. The subject property boundary was fenced, and ECT personnel had access to the entire property. Appendix B includes photographs taken during ECT's site inspection. Ms. Blue's qualifications are provided in Appendix C.

6.1 METHODOLOGY AND LIMITING CONDITIONS

ECT was provided full access to the property. The methodology for the site visit included observing the interior and exteriors of the subject property.

6.2 GENERAL SITE SETTING

6.2.1 CURRENT USE(S) OF THE PROPERTY

The subject property is developed with three one-story buildings. The three buildings include two main office spaces and one support building for technicians.

6.2.2 PAST USE(S) OF THE PROPERTY

The subject property was a former well tank field. Three water tanks were located on the northwest portion of the property. The remainder of the property was used for storage of GRU transformers and equipment. There are no records of any buildings on the subject property.

6.2.3 CURRENT USES OF ADJOINING PROPERTIES

The adjoining properties are located within an area predominantly developed with some residential and commercial uses such as utilities services, an oil company, a substation, a fire station, and a power plant.

6.2.4 PAST USES OF ADJOINING PROPERTIES

Based on a review of aerial photographs, the areas surrounding the subject property to the north and east were mainly residential. The property south of the subject property was a former jail, which is now a fire station. The remaining adjoining commercial properties have no prior uses commercially.

6.2.5 CURRENT OR PAST USES IN THE SURROUNDING AREA

Based on a review of aerial photographs, the areas surrounding the subject property to the north and east were mainly residential. The areas north and northwest of the subject property developed commercially in the late 1940s. The property south of the subject property was a former jail, which is now a fire station. The remaining surrounding commercial properties have no prior uses commercially.

6.2.6 GEOLOGIC, HYDROGEOLOGIC, HYDROLOGIC, AND TOPOG-RAPHIC CONDITIONS

Alachua County is part of the Central Florida Ridge within the Central Highlands of the Atlantic Coastal Plain. It has four major geological formations which have influence soil development. They are the Ocala Group, the Hawthorn Formation, the Alachua Formation, and the Plio-Pleistiocene Terrace Deposits.

The regional aquifer system consists of three major geohydrologic units: the surficial, intermediate, and Floridan aquifer systems. In this area; however, the Plio-Pleistocene Terrace Deposits, which comprise the surficial aquifer, are not present. Recharge to this aquifer is by infiltration of rainwater. The intermediate aquifer is from infiltration from overlying aquifers and point source recharge. The Hawthorn Formation acts as the upper confining unit for the Floridan aquifer. Recharge to the Floridan aquifer is from rainwater infiltration in unconfined areas and point source recharge through solution features. Virtually all of Alachua County's water supply for potable consumption, industry, and irrigation is withdrawn from wells in the Floridan aquifer. The ground water flow in the area of the site is to the south.

6.3 EXTERIOR OBSERVATIONS

The following items were looked for, or identification was attempted, as indicated in the ASTM standard.

6.3.1 HAZARDOUS SUBSTANCES AND PETROLEUM PRODUCTS IN CONNECTION WITH IDENTIFIED USES

The presence of hazardous substances or petroleum products in connection with the subject property was investigated. No hazardous substances or petroleum products beyond what would be considered *de minimis* volumes were observed onsite.

6.3.2 STORAGE TANKS

ASTs; USTs; or vent pipes, fill pipes, or access ways indicating USTs were looked for during the site visit. No evidence of an AST, UST, vent pipe, fill pipes, or access ways was observed onsite.

6.3.3 ODORS

The subject site was checked for strong, pungent, or noxious odors and their sources during the site visit. No readily noticeable strong, pungent, or noxious odors were encountered.

6.3.4 POOLS OF LIQUID

Standing surface water and pools or sumps containing liquids likely to contain hazardous substances or petroleum products were looked for during the site visit. No standing surface water, pools, or sumps were observed onsite.

6.3.5 DRUMS

Storage drums were looked for during the site visit. No drums were observed on the exterior of the buildings.

6.3.6 HAZARDOUS SUBSTANCES AND PETROLEUM PRODUCTS CONTAINERS (NOT NECESSARILY IN CONNECTION WITH IDENTIFIED USES)

Hazardous substances and petroleum products containers were looked for during the site visit. No hazardous substances or petroleum products containers were noted.

6.3.7 UNIDENTIFIED SUBSTANCE CONTAINERS

Open or damaged containers containing unidentified substances suspected of being hazardous substances or petroleum products were looked for during the site visit. No such containers were observed.

6.3.8 PCBS

Electrical or hydraulic equipment known to contain PCBs or likely to contain PCBs were looked for during the site visit. As indicated in the ASTM standard, fluorescent light ballasts (which may or may not be present onsite) were not evaluated. One pole-mounted transformer was observed on the subject property. The transformers are owned by the City of Gainesville and appeared to be in good condition.

6.3.9 PITS, PONDS, OR LAGOONS

Pits, ponds, or lagoons on the property were looked for during the site visit. Pits, ponds, or lagoons on properties adjoining the property were looked for if they were visually and/or physically observed from the subject site. There was a detention pond noted on the southeast corner of the subject property.

6.3.10 STAINED SOIL OR PAVEMENT

Areas of stained soil or pavement were looked for during the site visit. There were stained areas of the parking lot from vehicles being parked there over time. No areas of stained soil were observed during the site visit.

6.3.11 STRESSED VEGETATION

Areas of stressed vegetation (from other than insufficient watering) were looked for during the site visit. No areas of stressed vegetation were observed during the investigation.

6.3.12 SOLID WASTE

Areas that are apparently filled or graded by non-natural causes (or filled by fill of un-known origin) suggesting trash construction debris, demolition debris, or other solid waste disposal, or mounds or depressions suggesting trash or other solid waste disposal were looked for during the site visit. No such areas were observed during this investigation.

6.3.13 WASTEWATER

Wastewater or other liquids (including stormwater) or any discharge into a drain, ditch, underground injection system, or stream on or adjacent to the subject site were looked for during the site visit. There were no such areas observed during this site investigation.

6.3.14 WELLS

Wells, including dry wells, irrigation wells, injection wells, monitoring wells, abandoned wells, or other wells, were looked for during the site visit. No wells were observed on the property.

6.3.15 SEPTIC SYSTEMS

Indications of onsite septic systems or cesspools were looked for during the site visit. No evidence of onsite septic systems or cesspools was observed.

6.4 INTERIOR OBSERVATIONS

The following items were looked for, or identification was attempted, as indicated in the ASTM standard.

6.4.1 HEATING/COOLING

There were no structures on the subject property.

6.4.2 STAINS OR CORROSION

There were no structures on the subject property.

6.4.3 DRAINS AND SUMPS

There were no structures on the subject property.

6.4.4 HAZARDOUS SUBSTANCES AND PETROLEUM PRODUCTS IN CONNECTION WITH IDENTIFIED USES

There were no structures on the subject property.

6.4.5 STORAGE TANKS

There were no structures on the subject property.

6.4.6 ODORS

There were no structures on the subject property.

6.4.7 POOLS OF LIQUID

There were no structures on the subject property.

6.4.8 DRUMS

There were no structures on the subject property.

6.4.9 HAZARDOUS SUBSTANCES AND PETROLEUM PRODUCTS CONTAINERS (NOT NECESSARILY IN CONNECTION WITH IDENTIFIED USES)

There were no structures on the subject property.

6.4.10 UNIDENTIFIED SUBSTANCE CONTAINERS

There were no structures on the subject property.

6.4.11 PCBS

There were no structures on the subject property.

7.0 INTERVIEWS

7.1 <u>INTERVIEWS WITH SITE CONTACTS</u>

Prior to completion of the Phase I ESA, ECT corresponded with Ms. Embry from GRU. Ms. Embry was asked if she knew whether any of the documents below exist and, if so, whether copies would be provided:

- ESA reports.
- Environmental audit reports.
- Environmental permits (for example, solid waste disposal permits, hazardous waste disposal permits, wastewater permits, National Pollutant Discharge Elimination System permits, underground injection permits).
- Registrations for USTs and ASTs.
- Registrations for underground injection systems.
- Material safety data sheets.
- Community right-to-know plan.
- Safety plans; preparedness and prevention plans; spill prevention, countermeasure, and control plans; etc.
- Reports regarding hydrogeologic conditions on the property or surrounding area.
- Notices or other correspondence from any government agency relating to
 past or current violations of environmental laws with respect to the property
 or relating to environmental liens encumbering the property.
- Hazardous waste generator notices or reports.
- Risk assessments.
- Recorded activity use limitations.
- Do you know of any pending, threatened, or past litigation relevant to hazardous substances or petroleum products in, on, or from the property?
- Do you know of any pending, threatened, or past administrative proceedings relevant to hazardous substances or petroleum products in, on, or from the property?

 Do you know of any notices from any governmental entity regarding any possible violation of environmental laws or possible liability relating to hazardous substances or petroleum products?

Ms. Embry responded no to all of the following questions.

7.2 INTERVIEWS WITH LOCAL GOVERNMENT OFFICIALS

No local or state government officials were contacted during this investigation. Information obtained through the interviews, historical review, and review of the regulatory agency files provided sufficient information for the investigations. ECT personnel did interview the local fire department personnel and was informed that they have not responded to a call at the subject property.

8.0 FINDINGS

This section identifies known or suspect RECs, historical RECs, and *de minimis* conditions discovered during the Phase I ESA investigations.

8.1 KNOWN OR SUSPECT RECS

No RECs were identified during this assessment of this property.

8.2 <u>HISTORICAL RECS</u>

This assessment has revealed evidence of possible RECs associated with the subject property. Upon reviewing the historical aerial photographs for the subject property, in the 1968 aerial photograph there appears to be possible PCB-containing transformers shown on the dirt near the eastern portion of the subject property.

8.3 DE MINIMIS CONDITIONS

No de minimis conditions were identified during this Phase I ESA.

9.0 OPINION

This section presents the environmental professional's opinion(s) of the impact on the property of conditions identified in the findings section.

There was no evidence observed to indicate a release of any hazardous materials or petroleum products has occurred onsite based on historical documentation. There is no evidence that there has been significant use or storage of hazardous materials or petroleum products throughout the historic use of the subject property.

The land use history of the subject property did not indicate the likelihood of the use and/or storage of significant quantities of petroleum or solvent products. However, upon reviewing the historical aerial photographs for the subject property, in the 1968 aerial photograph there appears to be possible PCB-containing transformers shown on the dirt near the eastern portion of the subject property.

In order to determine where impacts are present, further assessment, including soil sampling, is recommended at this time.

10.0 CONCLUSIONS

ECT has performed a Phase I ESA in conformance with the scope and limitations of ASTM Practice E 1527-05 of the GRU parcel 3 property located on Southeast Seventh Avenue, south of the GRU parcel 2 in Gainesville, Alachua County, Florida 32601. Any exceptions to, or deletions from, this practice are described in Section 11.0 of this report. This assessment has revealed possible evidence of RECs in connection with the property. ECT recommends a Phase II ESA investigation via soil sampling to confirm the presence or absence of contaminated materials on a property at this time. A copy of the Three City Parcels-GRU environmental services agreement/scope of work is provided in Appendix D.

11.0 DEVIATIONS/DATA GAPS

The following deviations from the ASTM practice were identified:

The recently-enacted All Appropriate Inquiry standard and ASTM practice indicates that interviews with past and present owners, operators, and occupants of the subject property must be conducted. No past owners were interviewed during this assessment. Based on the historical information reviewed for this assessment, the impact of this deviation is considered negligible with regard to identifying RECs.

12.0 ADDITIONAL SERVICES

The Federal Emergency Management Agency online database was researched to determine the applicable flood zone of the subject property.

The following additional services were not provided as part of the scope for conducting this Phase I ESA:

- Radon assessment.
- Lead-based paint.
- Lead in drinking water.
- Wetlands.
- Regulated compliance.
- Cultural and historic resources.
- Industrial hygiene.

- Health and safety.
- Ecological resources.
- Endangered species.
- Indoor air quality.
- Biological agents.
- Asbestos survey.
- Mold.

13.0 REFERENCES

- Environmental Database Resources, Inc. (EDR). 2007. The EDR Radius Map with Geo-Check, 440 Wheelers Farms Road, Milford, Connecticut, 06461. July 11, 2007.
- University of Florida Map and Imagery Library Web site. 2007. Historical aerial photograph review, http://web.uflib.ufl.edu/digital/collections/FLAP/
- Florida Department of Environmental Protection Oculus Web site. 2007. Regulatory file review. http://dwmedms.dep.state.fl.us/Oculus/servlet/login.
- Alachua County Property Appraisers Web site. 2007. July 20, 2007.
- Florida Department of Transportation, Surveying and Mapping, Tallahassee, Florida. Aerial Photographs review.
- Soil Conservation Service. 1996. Soil Survey of Alachua County, Florida.
- Alachua County Public Library, 401 East University Avenue, Gainesville, Florida. City Directories review.
- U.S. Geological Survey, 7.5-minute series topographic map, Gainesville East, Florida, www.topozone.com.

14.0 SIGNATURE(S) OF ENVIRONMENTAL PROFESSIONAL(S)

The environmental assessment described herein was conducted by the undersigned em-

ployees of ECT. ECT's investigation consisted solely of the activities described in the

Introduction of this report and in accordance with the Terms and Conditions of the Stan-

dard Consulting Services Agreement signed prior to initiation of the assessment, as ap-

plicable.

I declare that, to the best of my professional knowledge and belief, I meet the definition

of environmental professional as defined in 40 Code of Federal Regulations (CFR) Sec-

tion 312.10. I have the specific qualifications based on education, training, and experi-

ence to assess a property of the nature, history, and setting of the subject property. I have

developed and performed the all appropriate inquiries in conformance with the standards

and practices set forth in 40 CFR 312.

Report prepared by:

Kacie Blue

Associate Engineer


Jeffrey L. Wahl, P.G.

Senior Scientist

45

Figure 1. Site Location Map

Figure 2. 1961 Aerial Photograph



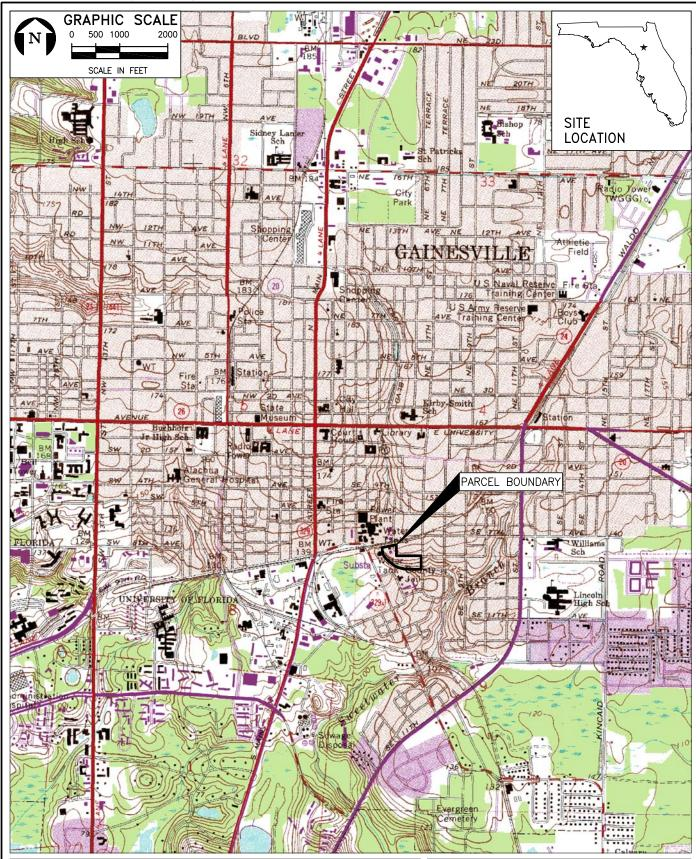


FIGURE 1. SITE LOCATION MAP THREE CITY PARCELS GRU-PARCEL 3

Source: USGS TOPO, GAINSVILLE EAST1966, PHOTO REV, 1988ECT, 2007.



Environmental Consulting & Technology, Inc.



FIGURE 2. 1961 AERIAL PHOTOGRAPH

PARCEL-3

Source: AERIAL PHOTOGRAPH, UNIVERSITY OF FLORIDA MAP LIBRARY, 1961; ECT, 2007.



Environmental Consulting & Technology, Inc.

APPENDIX A ENVIRONMENTAL DATABASE REPORT



The EDR Radius Map with GeoCheck®

Three City Parcels Intersection of SE 7th St & SE 5th Ave Gainesville, FL 32601

Inquiry Number: 1975568.1s

July 11, 2007

The Standard in Environmental Risk Information

440 Wheelers Farms Road Milford, Connecticut 06461

Nationwide Customer Service

Telephone: 1-800-352-0050 Fax: 1-800-231-6802 Internet: www.edrnet.com

TABLE OF CONTENTS

SECTION	PAGE
Executive Summary	ES1
Overview Map.	2
Detail Map.	3
Map Findings Summary	4
Map Findings	6
Orphan Summary	230
Government Records Searched/Data Currency Tracking	GR-1
GEOCHECK ADDENDUM	
Physical Setting Source Addendum	A-1
Physical Setting Source Summary	A-2
Physical Setting SSURGO Soil Map.	A-6
Physical Setting Source Map	A-11
Physical Setting Source Map Findings.	A-12
Physical Setting Source Records Searched	A-23

Thank you for your business.Please contact EDR at 1-800-352-0050 with any questions or comments.

Disclaimer - Copyright and Trademark Notice

This Report contains certain information obtained from a variety of public and other sources reasonably available to Environmental Data Resources, Inc. It cannot be concluded from this Report that coverage information for the target and surrounding properties does not exist from other sources. NO WARRANTY EXPRESSED OR IMPLIED, IS MADE WHATSOEVER IN CONNECTION WITH THIS REPORT. ENVIRONMENTAL DATA RESOURCES, INC. SPECIFICALLY DISCLAIMS THE MAKING OF ANY SUCH WARRANTIES, INCLUDING WITHOUT LIMITATION, MERCHANTABILITY OR FITNESS FOR A PARTICULAR USE OR PURPOSE. ALL RISK IS ASSUMED BY THE USER. IN NO EVENT SHALL ENVIRONMENTAL DATA RESOURCES, INC. BE LIABLE TO ANYONE, WHETHER ARISING OUT OF ERRORS OR OMISSIONS, NEGLIGENCE, ACCIDENT OR ANY OTHER CAUSE, FOR ANY LOSS OF DAMAGE, INCLUDING, WITHOUT LIMITATION, SPECIAL, INCIDENTAL, CONSEQUENTIAL, OR EXEMPLARY DAMAGES. ANY LIABILITY ON THE PART OF ENVIRONMENTAL DATA RESOURCES, INC. IS STRICTLY LIMITED TO A REFUND OF THE AMOUNT PAID FOR THIS REPORT. Purchaser accepts this Report "AS IS". Any analyses, estimates, ratings, environmental risk levels or risk codes provided in this Report are provided for illustrative purposes only, and are not intended to provide, nor should they be interpreted as providing any facts regarding, or prediction or forecast of, any environmental risk for any property. Only a Phase I Environmental Site Assessment performed by an environmental professional can provide information regarding the environmental risk for any property. Additionally, the information provided in this Report is not to be construed as legal advice.

Copyright 2007 by Environmental Data Resources, Inc. All rights reserved. Reproduction in any media or format, in whole or in part, of any report or map of Environmental Data Resources, Inc., or its affiliates, is prohibited without prior written permission.

EDR and its logos (including Sanborn and Sanborn Map) are trademarks of Environmental Data Resources, Inc. or its affiliates. All other trademarks used herein are the property of their respective owners.

A search of available environmental records was conducted by Environmental Data Resources, Inc (EDR). The report was designed to assist parties seeking to meet the search requirements of EPA's Standards and Practices for All Appropriate Inquiries (40 CFR Part 312), the ASTM Standard Practice for Environmental Site Assessments (E 1527-05) or custom requirements developed for the evaluation of environmental risk associated with a parcel of real estate.

TARGET PROPERTY INFORMATION

ADDRESS

INTERSECTION OF SE 7TH ST & SE 5TH AVE GAINESVILLE, FL 32601

COORDINATES

Latitude (North): 29.646900 - 29° 38' 48.8" Longitude (West): 82.318400 - 82° 19' 6.2"

Universal Tranverse Mercator: Zone 17 UTM X (Meters): 372387.3 UTM Y (Meters): 3280207.8

Elevation: 149 ft. above sea level

USGS TOPOGRAPHIC MAP ASSOCIATED WITH TARGET PROPERTY

Target Property Map: 29082-F3 GAINESVILLE EAST, FL

Most Recent Revision: 1994

TARGET PROPERTY SEARCH RESULTS

The target property was not listed in any of the databases searched by EDR.

DATABASES WITH NO MAPPED SITES

No mapped sites were found in EDR's search of available ("reasonably ascertainable ") government records either on the target property or within the search radius around the target property for the following databases:

FEDERAL RECORDS

NPL..... National Priority List

Proposed NPL Proposed National Priority List Sites

Delisted NPL National Priority List Deletions

NPL LIENS Federal Superfund Liens

CERCLIS No Further Remedial Action Planned

CORRACTS..... Corrective Action Report

ERNS..... Emergency Response Notification System

HMIRS..... Hazardous Materials Information Reporting System

US ENG CONTROLS..... Engineering Controls Sites List US INST CONTROL..... Sites with Institutional Controls DOD..... Department of Defense Sites FUDS..... Formerly Used Defense Sites

CONSENT...... Superfund (CERCLA) Consent Decrees

ROD...... Records Of Decision UMTRA..... Uranium Mill Tailings Sites Open Dump Inventory

Act)/TSCA (Toxic Substances Control Act)

SSTS...... Section 7 Tracking Systems

LUCIS.....Land Use Control Information System

DOT OPS...... Incident and Accident Data

ICIS...... Integrated Compliance Information System

HIST FTTS..... FIFRA/TSCA Tracking System Administrative Case Listing

US CDL..... Clandestine Drug Labs RADINFO...... Radiation Information Database LIENS 2..... CERCLA Lien Information MLTS..... Material Licensing Tracking System

MINES..... Mines Master Index File

RAATS...... RCRA Administrative Action Tracking System

STATE AND LOCAL RECORDS

SHWS______Florida's State-Funded Action Sites

FI Sites..... Sites List

SPILLS..... Oil and Hazardous Materials Incidents

ENG CONTROLS..... Institutional Controls Registry Inst Control...... Institutional Controls Registry

DRY CLEANERS...... Drycleaning Facilities

DEDB..... Ethylene Dibromide Database Results WASTEWATER..... Wastewater Facility Regulation Database

AIRS..... Permitted Facilities Listing TIER 2 Tier 2 Facility Listing FL Cattle Dip. Vats Cattle Dipping Vats

TRIBAL RECORDS

INDIAN RESERV...... Indian Reservations

INDIAN LUST..... Leaking Underground Storage Tanks on Indian Land

INDIAN UST...... Underground Storage Tanks on Indian Land

SURROUNDING SITES: SEARCH RESULTS

Surrounding sites were identified in the following databases.

Elevations have been determined from the USGS Digital Elevation Model and should be evaluated on a relative (not an absolute) basis. Relative elevation information between sites of close proximity should be field verified. Sites with an elevation equal to or higher than the target property have been differentiated below from sites with an elevation lower than the target property.

Page numbers and map identification numbers refer to the EDR Radius Map report where detailed data on individual sites can be reviewed.

Sites listed in **bold italics** are in multiple databases.

Unmappable (orphan) sites are not considered in the foregoing analysis.

FEDERAL RECORDS

CERCLIS: The Comprehensive Environmental Response, Compensation and Liability Information System contains data on potentially hazardous waste sites that have been reported to the USEPA by states, municipalities, private companies and private persons, pursuant to Section 103 of the Comprehensive Environmental Response, Compensation and Liability Act (CERCLA). CERCLIS contains sites which are either proposed to or on the National Priorities List (NPL) and sites which are in the screening and assessment phase for possible inclusion on the NPL.

A review of the CERCLIS list, as provided by EDR, and dated 02/27/2007 has revealed that there is 1 CERCLIS site within approximately 0.625 miles of the target property.

Lower Elevation	Address	Dist / Dir	Map ID	Page
GAINESVILLE GASIFICATION PLANT	710 SE. 2ND STREET	1/4 - 1/2 WSV	N 131	58

RCRAInfo: RCRAInfo is EPA's comprehensive information system, providing access to data supporting the Resource Conservation and Recovery Act (RCRA) of 1976 and the Hazardous and Solid Waste Amendments (HSWA) of 1984. RCRAInfo replaces the data recording and reporting abilities of the Resource Conservation and Recovery Information System(RCRIS). The database includes selective information on sites which generate, transport, store, treat and/or dispose of hazardous waste as defined by the Resource Conservation and Recovery Act (RCRA). Conditionally exempt small quantity generators (CESQGs) generate less than 100 kg of hazardous waste, or less than 1 kg of acutely hazardous waste per month. Small quantity generators (SQGs) generate between 100 kg and 1,000 kg of hazardous waste per month Large quantity generators generate over 1,000 kilograms (kg) of hazardous waste, or over 1 kg of acutely hazardous waste per month. Transporters are individuals or entities that move hazardous waste from the generator offsite to a facility that can recycle, treat, store, or dispose of the waste. TSDFs treat, store, or dispose of the waste.

A review of the RCRA-SQG list, as provided by EDR, and dated 06/13/2006 has revealed that there are 8 RCRA-SQG sites within approximately 0.375 miles of the target property.

Equal/Higher Elevation	Address	Dist / Dir	Map ID	Page
USGSA	401 SOUTHEAST 1ST AVENU	1/4 - 1/2 NW	J40	71
HARFRED AUTO IMPORTS	506 E UNIVERSITY AVENU	1/4 - 1/2 NNW	N51	82
Lower Elevation	Address	Dist / Dir	Map ID	Page
LEWIS OIL CO INC	701 SE 7TH STREET	0 - 1/8 SSE	1	6
GRU OP CENTER	555 SOUTHEAST 5TH AVENU	0 - 1/8 W	A5	12
GRU UTILITIES FLEET MGT	405 S E 5 AVENUE	1/8 - 1/4W	C12	16
TEXACO #246710220	621 SE DEPOT AVE	1/8 - 1/4 WSW	D16	31
JOHN R KELLY GENERATING STATIO	605 SE 3RD ST	1/8 - 1/4W	E17	31
AHRENS Z CAR SPECIALIST INC	604 SE 2ND ST	1/4 - 1/2 W	E27	47

US BROWNFIELDS: The EPA's listing of Brownfields properites addressed by Cooperative Agreement Recipients and Brownfields properties addressed by Targeted Brownfields Assessments

A review of the US BROWNFIELDS list, as provided by EDR, and dated 04/04/2007 has revealed that there is 1 US BROWNFIELDS site within approximately 0.625 miles of the target property.

Lower Elevation	Address	Dist / Dir	Map ID	Page
FORMER RINKLER/CSX PROPERTY	900 S.E. 4TH STREET	1/8 - 1/4WSW	/ D14	29

PADS: The PCB Activity Database identifies generators, transporters, commercial storers and/or brokers and disposers of PCBs who are required to notify the United States Environmental Protection Agency of such activities. The source of this database is the U.S. EPA.

A review of the PADS list, as provided by EDR, and dated 10/17/2006 has revealed that there is 1 PADS site within approximately 0.125 miles of the target property.

Lower Elevation	Address	Dist / Dir	Map ID	Page
GRU OP CENTER	555 SOUTHEAST 5TH AVENU	0 - 1/8 W	A5	12

FINDS: The Facility Index System contains both facility information and "pointers" to other sources of information that contain more detail. These include: RCRIS; Permit Compliance System (PCS); Aerometric Information Retrieval System (AIRS); FATES (FIFRA [Federal Insecticide Fungicide Rodenticide Act] and TSCA Enforcement System, FTTS [FIFRA/TSCA Tracking System]; CERCLIS; DOCKET (Enforcement Docket used to manage and track information on civil judicial enforcement cases for all environmental statutes); Federal Underground Injection Control (FURS); Federal Reporting Data System (FRDS); Surface Impoundments (SIA); TSCA Chemicals in Commerce Information System (CICS); PADS; RCRA-J (medical waste transporters/disposers); TRIS; and TSCA. The source of this database is the U.S. EPA/NTIS.

A review of the FINDS list, as provided by EDR, and dated 04/12/2007 has revealed that there are 2 FINDS sites within approximately 0.125 miles of the target property.

Lower Elevation	Address	Dist / Dir	Map ID	Page
LEWIS OIL CO INC	701 SE 7TH STREET	0 - 1/8 SSE	1	6
GRU OP CENTER	555 SOUTHEAST 5TH AVENU	0 - 1/8 W	A5	12

STATE AND LOCAL RECORDS

SWF/LF: The Solid Waste Facilities/Landfill Sites records typically contain an inventory of solid waste disposal facilities or landfills in a particular state. The data come from the Department of Environmental Protection's Facility Directory (Solid Waste Facilities).

A review of the SWF/LF list, as provided by EDR, and dated 05/15/2007 has revealed that there is 1 SWF/LF site within approximately 0.625 miles of the target property.

Equal/Higher Elevation	Address	Dist / Dir	Map ID	Page
O'STEEN BROTHERS CDS	1.5 MI S OF ARCHER SR24	1/2 - 1 NNW	77	211

LUST: The Leaking Underground Storage Tank Incident Reports contain an inventory of reported leaking underground storage tank incidents. The data come from the Department of Environmental Protection's PCTO1--Petroleum Contamination Detail Report.

A review of the LUST list, as provided by EDR, and dated 05/01/2007 has revealed that there are 34 LUST sites within approximately 0.625 miles of the target property.

Equal/Higher Elevation	Address	Dist / Dir	Map ID	Page
GAINESVILLE CITY-FLEET MAINT F Discharge Cleanup Status: RA - RA ONGOING	400 SE 5TH AVE	1/8 - 1/4W	C13	16
MOODY & SALZMAN Discharge Cleanup Status: RA - RA ONGOING	506 E UNIVERSITY AVE	1/4 - 1/2 NNW	N50	79

Equal/Higher Elevation	Address	Dist / Dir	Map ID	Page
GAINESVILLE CITY-FIRE STATION Discharge Cleanup Status: NFA - NFA COMPLE	427 S MAIN ST Ete	1/4 - 1/2 W	O55	88
CAVALIER PRODUCTS INC Discharge Cleanup Status: RA - RA ONGOING	404 S MAIN ST	1/4 - 1/2 WNW	/ O56	92
TENNECO #7408 Discharge Cleanup Status: RA - RA ONGOING	403 S MAIN ST	1/4 - 1/2 WNW	/ O57	96
GATE #112 Discharge Cleanup Status: RA - RA ONGOING	905 E UNIVERSITY AVE	1/4 - 1/2 NNE	P58	102
EDS BEVERAGE MART Discharge Cleanup Status: SRCR - SRCR COM	904 E UNIVERSITY AVE	1/4 - 1/2 NNE	P59	109
FLEET FUEL CENTER #2 Discharge Cleanup Status: SRCR - SRCR COM	905 E UNIVERSITY AVE	1/4 - 1/2 NNE	P60	114
SUN CIRCLE INC Discharge Cleanup Status: NFA - NFA COMPLE	310 S MAIN ST Ete	1/4 - 1/2 WNW	/ Q61	121
COCA-COLA BOTTLING CO-GAINESVI Discharge Cleanup Status: SRCR - SRCR COM	929 E UNIVERSITY AVE	1/4 - 1/2 NE	P62	126
POP-A-TOP II Discharge Cleanup Status: RA - RA ONGOING	930 E UNIVERSITY AVE	1/4 - 1/2 NE	P63	133
MEDIA IMAGE PHOTOGRAPHY Discharge Cleanup Status: NFA - NFA COMPLE	21 SE 2ND PL Ete	1/4 - 1/2 WNW	/ Q64	139
CORNER STATION INC Discharge Cleanup Status: RA - RA ONGOING	223 S MAIN ST	1/4 - 1/2 WNW	/ Q67	156
SWIFTY MART #634 Discharge Cleanup Status: ENTD - ELIGIBLE -	1007 E UNIVERSITY AVE NO TASK LEVEL DATA	1/4 - 1/2 NE	68	162
SCRUGGS & CARMICHAEL PROPERTY Discharge Cleanup Status: RA - RA ONGOING	1 SE FIRST AVE	1/4 - 1/2 NW	70	177
GAINESVILLE MARINE INC Discharge Cleanup Status: SRCR - SRCR COM	1030 E UNIVERSITY AVE	1/2 - 1 NE	R72	188
CHEVRON-FRANKS EASTSIDE Discharge Cleanup Status: SA - SA ONGOING	1059 E UNIVERSITY AVE	1/2 - 1 NE	R74	198
SPRINT #1307 Discharge Cleanup Status: NFA - NFA COMPLE	20 WALDO RD NE ETE	1/2 - 1 NE	<i>7</i> 5	203
GATOR MARINE Discharge Cleanup Status: ENTD - ELIGIBLE -	1221 E UNIVERSITY AVE NO TASK LEVEL DATA	1/2 - 1 ENE	79	217
Lower Elevation	Address	Dist / Dir	Map ID	Page
ALACHUA CNTY-SHERIFFS OFFICE Discharge Cleanup Status: RA - RA ONGOING	913 SE 5TH ST	1/4 - 1/2 SSW	20	35
RINKER MATERIALS-GAINESVILLE P Discharge Cleanup Status: SRCR - SRCR COM	900 SE 4TH ST IPLETE	1/4 - 1/2 SSW	H26	42
CONTINENTAL IMPORTS Discharge Cleanup Status: NFA - NFA COMPLE	604 SE 2ND ST ETE	1/4 - 1/2 W	E28	47
POOLE ROOFING & SHEET METAL Discharge Cleanup Status: RA - RA ONGOING	710 SE 2ND ST	1/4 - 1/2 WSW	/ 130	53
FERBER & OSTEEN ROOFING & SHEE Discharge Cleanup Status: NREQ - CLEANUP N	710 SE 9TH PL NOT REQUIRED	1/4 - 1/2S	32	59

Lower Elevation	Address	Dist / Dir	Map ID	Page
GAINESVILLE FOOD STORE Discharge Cleanup Status: PNTD - PARTIAL EL	1030 SE 4TH AVE LIGIBILITY - NO TASK LEVEL DATA	1/4 - 1/2 ENE	K39	65
JIMMYS AUTO MART Discharge Cleanup Status: NFA - NFA COMPLE	944 SE 4TH ST Ete	1/4 - 1/2SSW	L41	72
SHANNONS AUTO SERVICE Discharge Cleanup Status: NREQ - CLEANUP I	1005 SE 4TH ST NOT REQUIRED	1/4 - 1/2SSW	54	84
VIPER BOATS Discharge Cleanup Status: ENTD - ELIGIBLE -	1106 SE 4TH AVE NO TASK LEVEL DATA	1/4 - 1/2 ENE	65	143
GAS DEPOT Discharge Cleanup Status: RA - RA ONGOING	801 S MAIN ST	1/4 - 1/2 WSW	⁄ 66	149
GAINESVILLE CITY REGIONAL TRAN Discharge Cleanup Status: ENTD - ELIGIBLE -	100 SE 10TH AVE NO TASK LEVEL DATA	1/4 - 1/2 SSW	69	169
FL ROCK INDUSTRIES INC-DENNY D Discharge Cleanup Status: ENTD - ELIGIBLE -	924 S MAIN ST NO TASK LEVEL DATA	1/2 - 1 WSW	/ 71	181
ALACHUA CNTY SCHOOL BD-J WILLI Discharge Cleanup Status: ENTD - ELIGIBLE -	1245 SE 7TH AVE NO TASK LEVEL DATA	1/2 - 1 E	73	192
COLEMAN OIL COMPANY Discharge Cleanup Status: RA - RA ONGOING	907 SW 3RD ST	1/2 - 1 WSW	/ S78	211
CEMEX INC-GAINESVILLE READYMIX Discharge Cleanup Status: ENTD - ELIGIBLE -	305 SW DEPOT AVE NO TASK LEVEL DATA	1/2 - 1 WSW	/ S80	221

UST: The Underground Storage Tank database contains registered USTs. Shortly after the September 11 event, the DEP was instructed to remove the detail about some of the storage tank facilities in the state from their reports. Federal-owned facilities and bulk storage facilities are included in that set.

A review of the UST list, as provided by EDR, and dated 05/01/2007 has revealed that there are 11 UST sites within approximately 0.375 miles of the target property.

Equal/Higher Elevation	Address	Dist / Dir	Map ID	Page
GAINESVILLE CITY-FLEET MAINT F	400 SE 5TH AVE	1/8 - 1/4 W	C13	16
ALACHUA CNTY SCHOOL BD-SMITH C	620 E UNIVERSITY AVE	1/4 - 1/2N	M44	76
MOODY & SALZMAN PROPERTY	506 E UNIVERSITY AVE	1/4 - 1/2NNW	N52	83
Lower Elevation	Address	Dist / Dir	Map ID	Page
HARVEYS MARKET	802 SE 7TH AVE	1/8 - 1/4ESE	B11	14
ALACHUA CNTY-SHERIFFS OFFICE	913 SE 5TH ST	1/4 - 1/2SSW	20	35
RINKER MATERIALS-GAINESVILLE P	900 SE 4TH ST	1/4 - 1/2 SSW	H26	42
CONTINENTAL IMPORTS	604 SE 2ND ST	1/4 - 1/2 W	E28	47
POOLE ROOFING & SHEET METAL	710 SE 2ND ST	1/4 - 1/2 WSW	130	53
FERBER & OSTEEN ROOFING & SHEE	710 SE 9TH PL	1/4 - 1/2S	32	59
GAINESVILLE FOOD STORE	1030 SE 4TH AVE	1/4 - 1/2 ENE	K39	65
JIMMYS AUTO MART	944 SE 4TH ST	1/4 - 1/2SSW	L41	72

AST: Shortly after the Sept 11 event, the DEP was instructed to remove the detail about some of the storage tank facilities in the state from their reports. Federal-owned facilities and bulk storage facilities are included in that set.

A review of the AST list, as provided by EDR, and dated 05/01/2007 has revealed that there are 4 AST sites within approximately 0.375 miles of the target property.

Equal/Higher Elevation	Address	Dist / Dir	Map ID	Page
GAINESVILLE CITY-FLEET MAINT F	400 SE 5TH AVE	1/8 - 1/4W	C13	16
GAINESVILLE REGIONAL UTIL-ADMI	301 SE 4TH AVE	1/4 - 1/2WNW	F19	34
Lower Elevation	Address	Dist / Dir	Map ID	Page
GAINESVILLE CITY-REGIONAL UTIL RINKER MATERIALS-GAINESVILLE P	555 SE 5TH AVE	0 - 1/8 W	A3	7
	900 SE 4TH ST	1/4 - 1/2 SSW	H26	42

VCP: The Florida Voluntary Cleanup Program database.

A review of the VCP list, as provided by EDR, and dated 04/12/2007 has revealed that there is 1 VCP site within approximately 0.625 miles of the target property.

Lower Elevation	Address	Dist / Dir Map ID	Page
POOLE ROOFING & SHEET METAL	710 SE 2ND ST	1/4 - 1/2 WSW I30	53

Florida Priority Cleaners list comes from the Department of Environmental Protection.

A review of the PRIORITYCLEANERS list, as provided by EDR, and dated 03/12/2007 has revealed that there is 1 PRIORITYCLEANERS site within approximately 0.625 miles of the target property.

Equal/Higher Elevation	Address	Dist / Dir	Map ID	Page
S & S CLEANERS INC	503 S W 3RD ST	1/2 - 1 W	76	209

BROWNFIELDS: Brownfield Areas.

A review of the BROWNFIELDS list, as provided by EDR, and dated 04/29/2007 has revealed that there is 1 BROWNFIELDS site within approximately 0.625 miles of the target property.

Equal/Higher Elevation	Address	Dist / Dir	Map ID	Page
GAINESVILLE AREA		1/8 - 1/4W	0	6

Facility List: List of all regulated facilities in Alachua County.

A review of the ALACHUA CO. FL list, as provided by EDR, and dated 05/10/2007 has revealed that there are 38 ALACHUA CO. FL sites within approximately 0.375 miles of the target property.

Equal/Higher Elevation	Address	Dist / Dir	Map ID	Page
MAGNOLIA PLANTATION B & B	309 SE 7TH ST	1/8 - 1/4NNE	8	13
GAINESVILLE CITY-FLEET MAINT F	400 SE 5TH AVE	1/8 - 1/4 W	C13	16
KRIKLAND COISH DECORATIVE PAIN	531 SE 2ND PL	1/8 - 1/4 NNW	15	31
ARLINGTON SQUARE APARTMENTS	320 SE 3RD ST	1/4 - 1/2WNW	F21	41
ARLINGTON SQUARE APARTMENTS	321 SE 3RD ST	1/4 - 1/2WNW	F22	41

Equal/Higher Elevation	Address	Dist / Dir	Map ID	Page
JEFF'S MOTORCYCLES	518 SE 2ND ST	1/4 - 1/2W	E23	41
GOLDEN UPHOLSTERY	501 SE 2ND ST	1/4 - 1/2W	G24	41
GAINESVILLE / CITY OF	200 SE 5TH AVE	1/4 - 1/2W	G25	42
ARLINGTON SQUARE APARTMENTS	405 SE 2ND AVE	1/4 - 1/2 NW	J34	64
SALVATION ARMY CHURCH	639 E UNIVERSITY AVE	1/4 - 1/2N	M42	76
SWEETWATER BRANCH INN BED & BR	625 E UNIVERSITY AVE	1/4 - 1/2N	M43	76
SBAC - KIRBY SMITH CENTER	620 E UNIVERSITY AVE	1/4 - 1/2N	M45	77
FREEMAN MECHANICAL SERVICE	401 SE 1ST AVE	1/4 - 1/2NNW	46	78
EYE PHYSICIANS	708 E UNIVERSITY AVE	1/4 - 1/2N	48	78
M.P. AUTO CLEAN	220 SE 2ND AVE	1/4 - 1/2NW	49	78
MOODY & SALZMAN	506 E UNIVERSITY AVE	1/4 - 1/2 NNW		<i>7</i> 9
GAINESVILLE CARDIOLOGY & MEDIC	810 E UNIVERSITY AVE	1/4 - 1/2NNE	53	84
Lower Elevation	Address	Dist / Dir	Map ID	Page
GRU - OPERATIONS CENTER	555 SE 5TH ST	0 - 1/8 W	A2	7
GRU-WATER DEPT 250	528 SE 5TH AVE	0 - 1/8 W	A4	12
GRU-J.R. KELLY GENERATING STAT	515 SE 5 ST	0 - 1/8 W	A6	13
CITY OF GAINESVILLE WATER DIST	508 SE 5TH ST	0 - 1/8 W	A7	13
MT OLIVE A.M.E. CHURCH	721 SE 8TH ST	1/8 - 1/4SE	B9	13
LEWIS OIL CO INC.	605 E DEPOT AV	1/8 - 1/4SSW	10	14
HARVEYS MARKET	802 SE 7TH AVE	1/8 - 1/4ESE	B11	14
GRU-J.R.KELLY GENERATING STATI	605 SE 3RD ST	1/8 - 1/4W	E18	33
ALACHUA CNTY-SHERIFFS OFFICE	913 SE 5TH ST	1/4 - 1/2SSW		35
RINKER MATERIALS-GAINESVILLE P	900 SE 4TH ST	1/4 - 1/2SSW	H26	42
CONTINENTAL IMPORTS	604 SE 2ND ST	1/4 - 1/2 W	E28	47
ANGLIN CONSTRUCTION COMPANY	622 SE 2ND ST	1/4 - 1/2W	E29	52
POOLE ROOFING & SHEET METAL	710 SE 2ND ST	1/4 - 1/2 WSW		53
FERBER & OSTEEN ROOFING & SHEE	710 SE 9TH PL	1/4 - 1/2S	32	59
ALCON CONSTRUCTION GARAGE & SH	916 SE 4TH ST	1/4 - 1/2SSW		63
"A" HERITAGE FAMILY SERVICES,	1010 SE 4TH AVE	1/4 - 1/2 ENE		64
GAINESVILLE WELDING SUPPLY	933 SE 4TH ST	1/4 - 1/2SSW	-	64
CONTINENTAL IMPORTS	105 SE 6TH AVE	1/4 - 1/2W	38	65
GAINESVILLE FOOD STORE	1030 SE 4TH AVE	1/4 - 1/2 ENE		65
JIMMYS AUTO MART	944 SE 4TH ST	1/4 - 1/2SSW		72
D.E. WALLACE CONSTRUCTION CORP	1063 SE 6TH AVE	1/4 - 1/2E	47	78

EDR PROPRIETARY RECORDS

EDR Manufactured Gas Plants: The EDR Proprietary Manufactured Gas Plant Database includes records of coal gas plants (manufactured gas plants) compiled by EDR's researchers. Manufactured gas sites were used in the United States from the 1800's to 1950's to produce a gas that could be distributed and used as fuel. These plants used whale oil, rosin, coal, or a mixture of coal, oil, and water that also produced a significant amount of waste. Many of the byproducts of the gas production, such as coal tar (oily waste containing volatile and non-volatile chemicals), sludges, oils and other compounds are potentially hazardous to human health and the environment. The byproduct from this process was frequently disposed of directly at the plant site and can remain or spread slowly, serving as a continuous source of soil and groundwater contamination.

A review of the Manufactured Gas Plants list, as provided by EDR, has revealed that there is 1 Manufactured Gas Plants site within approximately 1.125 miles of the target property.

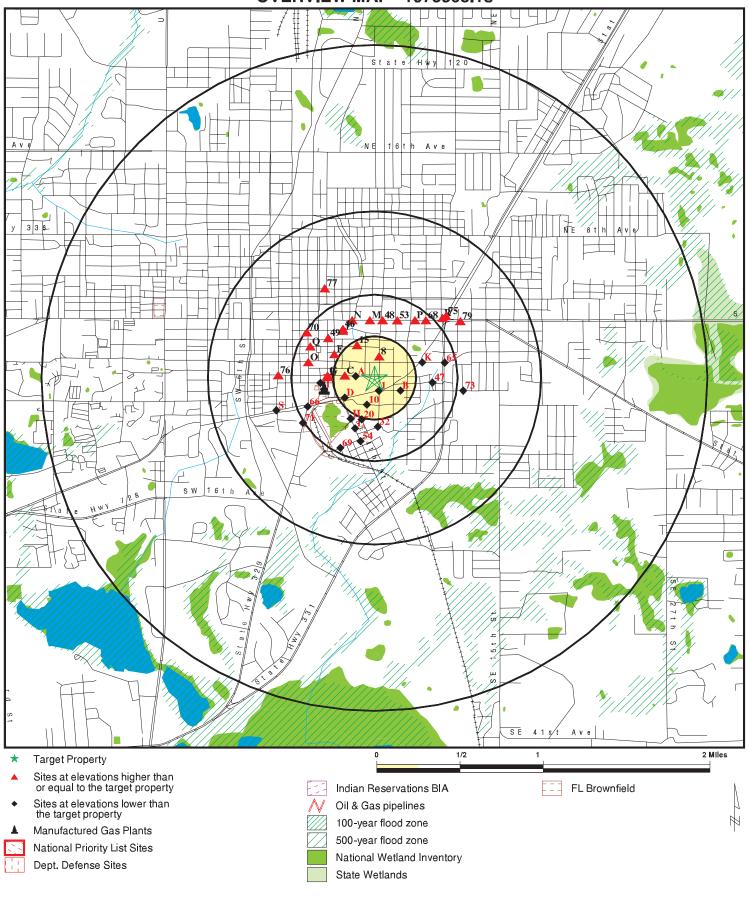
Lower Elevation	Address	Dist / Dir	Map ID	Page
GAINESVILLE GASIFICATION	710 S.E. 2ND STREET	1/4 - 1/2WSV	V 136	64

Due to poor or inadequate address information, the following sites were not mapped:

Site Name	Database(s)
FL RANCH	UST
HISTOLOGY TECH SVC	RCRA-SQG
GAINESVILLE, CITY OF	RCRA-SQG
B W SERVICES INC	RCRA-SQG, FINDS
POLARIS OF GAINESVILLE	FINDS, WASTEWATER
HILLS OF SANTA FE, PHASE III	ALACHUA CO. FL, WASTEWATER
ABBEY GLEN	ALACHUA CO. FL
WELLINGTON PLACE RECREATION CENTER	ALACHUA CO. FL
FLETCHER'S MILL P.U.D. (POD C)	ALACHUA CO. FL
KEMPTON & SELF PLUMBING (WHOLESALE	ALACHUA CO. FL
121 NORTH FARMS SUBDIVISION	ALACHUA CO. FL
HICKORY HILLS PUD (ADDITION)	ALACHUA CO. FL
SBAC - CREDIT UNION ANNEX	ALACHUA CO. FL
BURKHARDT SALES & SERVICE	ALACHUA CO. FL
UNIVERSITY TERRACE WEST	ALACHUA CO. FL
FOREST PARK (ACCESS & PARKING)	ALACHUA CO. FL
COW PATTI'S S/F SUBDIVISION	ALACHUA CO. FL
ELLIS PARK, PUD	ALACHUA CO. FL
BROOKFIELD CLUSTER SUBDIVISION, PH	ALACHUA CO. FL
BROOKFIELD SUBDIVISION PHASE III	ALACHUA CO. FL
BROOKFIELD SUBDIVISION PHASE IV	ALACHUA CO. FL
BROOKFIELD SUBDIVISION, PHASE 2	ALACHUA CO. FL
JAMES STRAMONDO	ALACHUA CO. FL
CITY OF GAINESVILLE PARKING LOT 10	ALACHUA CO. FL
ACEPD SUBJECT LIBRARY	ALACHUA CO. FL
ACEPD TAPE LIBRARY	ALACHUA CO. FL
AL CTY HEALTH DEPT/COMMUNITY SERVI	ALACHUA CO. FL
HOLMAN SUBDIVISION	ALACHUA CO. FL
ASHODIAN RURAL AGR, S/D	ALACHUA CO. FL
WILLIAMS/PROPERTY	ALACHUA CO. FL
PRAIRIE VIEW TRUST	ALACHUA CO. FL
UNIVERSITY TERRACE CONDOMINIUMS	ALACHUA CO. FL
ST. FRANCILS CATHOLIC HIGH SCHOOL	ALACHUA CO. FL
ST. FRANCIS CATHOLIC HIGH SCHOOL M	ALACHUA CO. FL, WASTEWATER
PRAIRIE VIEW TRUST	ALACHUA CO. FL
UNIVERSITY OF FLORIDA ATHLETIC HA	ALACHUA CO. FL
GAINESVILLE TECHNOLOGY CENTER	ALACHUA CO. FL
GATOR BUILDING MATERIALS	ALACHUA CO. FL ALACHUA CO. FL
	ALACHUA CO. FL
GOODYEAR COMMERCIAL TIRE FACILITY BULLARD WAREHOUSE	ALACHUA CO. FL
B & B OFFICE PRODUCTS / BUSINESS M	ALACHUA CO. FL ALACHUA CO. FL
FALLON/PROPERTY	ALACHUA CO. FL ALACHUA CO. FL
NEWNAN'S LAKE FARMS S/F SUBDIVISIO	ALACHUA CO. FL ALACHUA CO. FL
HAMILTON POND SUBDIVISION	ALACHUA CO. FL
PIEDMONT HILLS SUBDIVISION	ALACHUA CO. FL ALACHUA CO. FL
ULMER MILLER SINGLE FAMILY SUBDIVI	
MAGNOLIA PARKE APARTMENTS	ALACHUA CO. FL
ALA CO HOUSEHOLD HAZ WASTE COLL. C	ALACHUA CO. FL
SUMMER CREEK REPLAT, PHASE I & II,	ALACHUA CO. FL
LONGLEAF	ALACHUA CO. FL
COURTLEIGH PARK SUBDIVISION GRANITE PARK STOCKPILE PLAN	ALACHUA CO. FL
	ALACHUA CO. FL
HAMPTON RIDGE	ALACHUA CO. FL
HAILE PLANTATION PHASE VI/ VILLAGE	ALACHUA CO. FL
HAILE PLANTATION UNIT 30	ALACHUA CO. FL
JOHNNY BRASINGTON KANADAHA BOTANICAL CARDENS SUMMED	ALACHUA CO. FL
KANAPAHA BOTANICAL GARDENS SUMMER	ALACHUA CO. FL
KANAPAHA HIGHLANDS (UNIT 4 & 5 & 6	ALACHUA CO. FL
KANAPAHA OAKS SINGLE FAMILY SUBDIV	ALACHUA CO. FL

	ALACHUA CO. FL
THE RESERVE AT KANAPAHA	ALACHUA CO. FL
UF-METHANE DIG	ALACHUA CO. FL
POWELL & TURNER/PROPERTY	ALACHUA CO. FL
RAMBLEWOOD PROPERTIES COMP PLAN	ALACHUA CO. FL
NORTHWOOD COMMERCE PARK DEVELOPMEN	ALACHUA CO. FL
OLD CITY DUMP	ALACHUA CO. FL
GAINESVILLE SHOPPING CENTER	ALACHUA CO. FL
PRIMECO PERSONAL COMMUNICATIONS TO	ALACHUA CO. FL
OLD EDWARDS CONCRETE PLANT	ALACHUA CO. FL
CAUSSEAUX, RORY P. AGENT FOR FARNS	ALACHUA CO. FL
ARLINGTON TERRACE	ALACHUA CO. FL
BROWN & ROOT BUILDING CO.	ALACHUA CO. FL
UF-ATHLETIC ASSOC MAINTENANCE	ALACHUA CO. FL
UNIVERSITY OF FLORIDA-RHINES HALL	ALACHUA CO. FL
UF-ATHLETIC ASSOC MAINTENANCE	ALACHUA CO. FL
HOGTOWN CREEK FDOT - CITY DEV. SIT	ALACHUA CO. FL
KLIX FOTO	ALACHUA CO. FL
CONNEMARA	ALACHUA CO. FL
MESSLER DANCE STUDIO	ALACHUA CO. FL
MORGAN-MITCHELL APARTMENTS	ALACHUA CO. FL
GASTON'S TREE SERVICE	ALACHUA CO. FL
PRAIRIE VIEW TRUST/PROPERTY	ALACHUA CO. FL
IDYLWILD LANE SUBDIVISION	ALACHUA CO. FL
SW 29TH DRIVE EXTENSION	ALACHUA CO. FL
FLORIDA DNR/PAYNES PRAIRIE PRESERV	ALACHUA CO. FL
CITY OF GAINESVILLE	WASTEWATER
ALACHUA COUNTY	WASTEWATER
JEFFERSON 2ND AVENUE	WASTEWATER
THE HOME DEPOT - GAINESVILLE FL	WASTEWATER
THE HOME DEPOT - GAINESVILLE, FL	WASTEWATER

OVERVIEW MAP - 1975568.1s



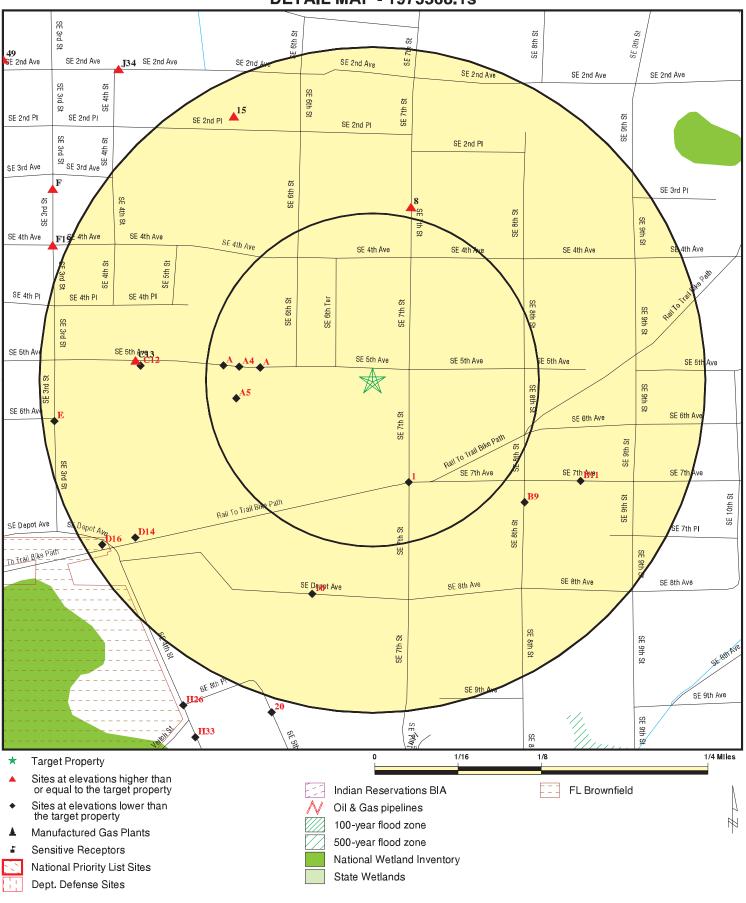
SITE NAME: Three City Parcels
ADDRESS: Intersection of SE 7th St & SE 5th Ave
Gainesville FL 32601

LAT/LONG: 29.6469 / 82.3184 CLIENT: ECT Env. C CONTACT: Kacie Blue ECT Env. Consulting & Tech Inc

INQUIRY#: 1975568.1s

July 11, 2007 9:50 am DATE:

DETAIL MAP - 1975568.1s



SITE NAME: Three City Parcels

ADDRESS: Intersection of SE 7th St & SE 5th Ave

Gainesville FL 32601 LAT/LONG: 29.6469 / 82.3184 CLIENT: ECT Env. Consulting & Tech Inc

CONTACT: Kacie Blue

INQUIRY#: 1975568.1s

DATE: July 11, 2007 9:50 am

MAP FINDINGS SUMMARY

Database	Target Property	Search Distance (Miles)	< 1/8	1/8 - 1/4	1/4 - 1/2	1/2 - 1	> 1	Total Plotted
FEDERAL RECORDS								
NPL Proposed NPL Delisted NPL NPL LIENS CERCLIS CERC-NFRAP CORRACTS RCRA TSD RCRA Lg. Quan. Gen. RCRA Sm. Quan. Gen. ERNS HMIRS US ENG CONTROLS US INST CONTROL DOD FUDS US BROWNFIELDS CONSENT ROD UMTRA ODI TRIS TSCA FTTS SSTS LUCIS DOT OPS ICIS HIST FTTS CDL RADINFO LIENS 2 PADS MLTS MINES FINDS RAATS		1.125 1.125 1.125 0.125 0.625 0.625 1.125 0.625 0.375 0.375 0.125 0.625 1.125 1.125 1.125 1.125 1.125 1.125 1.125 0.625 1.125 0.625 0.125	000000000000000000000000000000000000000	0 0 0 R 0 0 0 0 0 3 R R 0 0 0 0 1 0 0 0 0 R R R R O R R R R R R R R N N N N N N N	0 0 0 R 1 0 0 0 0 3 R R 0 0 0 0 0 0 0 0 0 R R R R	0 0 0 R 0 0 0 0 R R R R 0 0 0 0 0 0 0 0	000	0 0 0 0 1 0 0 0 0 0 0 0 0 0 0 0 0 0 0 0
STATE AND LOCAL RECOR	DS							
State Haz. Waste State Landfill LUST UST AST FL Sites SPILLS ENG CONTROLS		1.125 0.625 0.625 0.375 0.375 1.125 0.125 0.625	0 0 0 0 1 0 0	0 0 1 2 1 0 NR 0	0 0 25 9 2 0 NR 0	0 1 8 NR NR 0 NR 0	0 NR NR NR NR NR	0 1 34 11 4 0 0

MAP FINDINGS SUMMARY

Database	Target Property	Search Distance (Miles)	< 1/8	1/8 - 1/4	1/4 - 1/2	1/2 - 1	> 1	Total Plotted
Inst Control		0.625	0	0	0	0	NR	0
VCP		0.625	0	0	1	0	NR	1
PRIORITYCLEANERS		0.625	0	0	0	1	NR	1
DRYCLEANERS		0.375	0	0	0	NR	NR	0
DEDB		0.625	0	0	0	0	NR	0
BROWNFIELDS		0.625	0	1	0	0	NR	1
Alachua Co. FL		0.375	4	7	27	NR	NR	38
Wastewater		0.125	0	NR	NR	NR	NR	0
AIRS		0.125	0	NR	NR	NR	NR	0
TIER 2		0.125	0	NR	NR	NR	NR	0
FL Cattle Dip. Vats		0.625	0	0	0	0	NR	0
TRIBAL RECORDS								
INDIAN RESERV		1.125	0	0	0	0	0	0
INDIAN LUST		0.625	0	0	0	0	NR	0
INDIAN UST		0.375	0	0	0	NR	NR	0
EDR PROPRIETARY RECOR	<u>IDS</u>							
Manufactured Gas Plants		1.125	0	0	1	0	0	1

NOTES:

TP = Target Property

NR = Not Requested at this Search Distance

Sites may be listed in more than one database

Direction
Distance
Distance (ft.)

Distance (ft.)

Elevation Site

EDR ID Number

EPA ID Number

West GAINESVILLE AREA BROWNFIELDS S105590755
1/8-1/4 N/A

1229 ft. GAINESVILLE, FL

Additional polygons located at: West 1782 ft.

BROWNFIELDS:

Area Id: BF010001000
Acreage: 26
Resolution Date: 01/24/00
DEP District: Northeast
Water Mgmt District: SJRWMD

Federal Code: 1
User Name: Eichen
Dt Graphics Finished: 07/13/01

Source: City of Gainesville

Method: paper PROC Time: 120

Brownfield Area Name:
Brownfield Program Site Id:
Brounfield Site Name:
Brownfield Site Name:
BSRA City:
BSRA County:
BSRA County:
FDEP District:

Gainesville Area
BF010001002
BF01001002
FOrmer-CSX Property
GAINESVILLE
ALACHUA
Northeast

Acreage: 25

Site Remediation Progress: AWAITING CLEANUP

Contaminant Of Concern Found: Not reported Tech/Analyst Who Processed The Graphics: Clarke Date Graphics Finished For Each Feature: 12/09/02

Source Of Info And/or Data For Each Feature: City of Gainesville

Processing Methodology: Graphic was heads up digitized from paper maps

Time (Min) To Process Each Feature: 25

Brownfield Area Name: Gainesville Area
Brownfield Program Site Id: BF010001001

Brownfield Site Name: Gainesville Regional Utilities/Poole Roofing Site

BSRA City:
BSRA County:
ALACHUA
FDEP District:
Acreage:
Site Remediation Progress:
Contaminant Of Concern Found:
Tech/Analyst Who Processed The Graphics:
Date Graphics Finished For Each Feature:

GAINESVILLE
ALACHUA
Northeast

2
ACTIVE
Not reported
Clarke
08/05/02

Source Of Info And/or Data For Each Feature: City of Gainesville

Processing Methodology: Graphic was heads up digitized from paper maps

Time (Min) To Process Each Feature: 10

LEWIS OIL CO INC RCRA-SQG 1000433633
SE 701 SE 7TH STREET FINDS FLD000611889

SSE 701 SE 7TH STREET < 1/8 GAINESVILLE, FL 32601

430 ft.

Relative: Lower

Actual: 145 ft.

TC1975568.1s Page 6

MAP FINDINGS Map ID

Direction Distance Distance (ft.)

EDR ID Number Elevation Site Database(s) **EPA ID Number**

LEWIS OIL CO INC (Continued)

1000433633

RCRAInfo:

HW LEWIS Owner:

(904) 376-3293

EPA ID: FLD000611889 Contact: H W LEWIS (904) 376-3293

Classification: **Small Quantity Generator**

TSDF Activities: Not reported

Violation Status: No violations found

FINDS:

Other Pertinent Environmental Activity Identified at Site

RCRAInfo is a national information system that supports the Resource Conservation and Recovery Act (RCRA) program through the tracking of events and activities related to facilities that generate, transport, and treat, store, or dispose of hazardous waste. RCRAInfo allows RCRA program staff to track the notification, permit, compliance, and corrective action activities required under RCRA.

A2 GRU - OPERATIONS CENTER ALACHUA CO. FL S103913912

AST

N/A

A100267230

N/A

West **555 SE 5TH ST**

< 1/8 GAINESVILLE, FL 32601

449 ft.

Site 1 of 6 in cluster A

Relative: Lower

ALACHUA CO. FL:

ACEPD Number: 0460

Actual: Class: Regulated Hazardous Materials Facilities 144 ft.

Close Date: Not reported

Tanks:

Last Inspection Dt:6/10/2005

А3 **GAINESVILLE CITY-REGIONAL UTIL**

West **555 SE 5TH AVE** GAINESVILLE, FL 32601 < 1/8

449 ft.

Site 2 of 6 in cluster A

Relative: Lower

AST:

Facility Phone: (352) 334-3400

Facility Status: Actual: OPEN 144 ft.

Facility Type: Local Government Type Description: Local Government

DEP Contrctr Own: No

29 50 5 / 82 20 40 Lat/Long (dms):

Positioning Method: **AGPS**

Owner:

25152 Owner Id:

Distance
Distance (ft.)

Distance (ft.)

Elevation Site

EDR ID Number

EPA ID Number

GAINESVILLE CITY-REGIONAL UTIL (Continued)

Owner Name: GAINESVILLE CITY REGIONAL UTILITIES

Owner Address: PO BOX 147117 #O31E

Owner Address 2: Not reported

Owner City, St, Zip: GAINESVILLE, FL 32614

Owner Contact: TOM COOK Owner Phone: (352) 334-3400

Tank Id: 9
Gallons: 10000

Tank Location: ABOVEGROUND

Substance: Misc. petrol-based product Content Description: Misc Petrol-Based Product

Install Date: 01-JUN-1975
Status: In service
Status Date: Not reported

Construction:

Construction Category: Not reported Construction Description: Not reported

Monitoring:

Petro Monitoring Category: Not reported Monitoring Description: Not reported

Piping:

Piping Category: Not reported Piping Description: Not reported

Tank Id: 8
Gallons: 2500

Tank Location: ABOVEGROUND

Substance: Misc. petrol-based product Content Description: Misc Petrol-Based Product

Install Date: 01-APR-1979
Status: In service
Status Date: Not reported

Construction:

Construction Category: Not reported Construction Description: Not reported

Monitoring:

Petro Monitoring Category: Not reported Monitoring Description: Not reported

Piping:

Piping Category: Not reported Piping Description: Not reported

Tank ld: 7
Gallons: 750

Tank Location: ABOVEGROUND

A100267230

Direction
Distance
Distance (ft.)

Distance (ft.)

Elevation Site

EDR ID Number

EPA ID Number

GAINESVILLE CITY-REGIONAL UTIL (Continued)

Substance: Misc. petrol-based product Content Description: Misc Petrol-Based Product

Install Date: 01-MAY-1973
Status: In service
Status Date: Not reported

Construction:

Construction Category: Not reported Construction Description: Not reported

Monitoring:

Petro Monitoring Category: Not reported Monitoring Description: Not reported

Piping:

Piping Category: Not reported Piping Description: Not reported

Tank Id: 6 Gallons: 65

Tank Location: ABOVEGROUND
Substance: Fuel oil-on site heat
Content Description: Fuel Oil - Onsite Heat

Install Date: Not reported Status: Removed Status Date: 01-MAY-2004

Construction:

Construction Category: Not reported Construction Description: Not reported

Monitoring:

Petro Monitoring Category: Not reported Monitoring Description: Not reported

Piping:

Piping Category: Not reported Piping Description: Not reported

Tank Id: 5 Gallons: 65

Tank Location: ABOVEGROUND
Substance: Fuel oil-on site heat
Content Description: Fuel Oil - Onsite Heat

Install Date: Not reported Status: Removed Status Date: 01-MAY-2004

Construction:

Construction Category: Not reported Construction Description: Not reported

A100267230

Direction
Distance
Distance (ft.)
Elevation Site

Distance (ft.)

Elevation Site

EDR ID Number

Database(s)

EPA ID Number

GAINESVILLE CITY-REGIONAL UTIL (Continued)

A100267230

Monitoring:

Petro Monitoring Category: Not reported Monitoring Description: Not reported

Piping:

Piping Category: Not reported Piping Description: Not reported

Tank ld: 4
Gallons: 65

Tank Location: ABOVEGROUND
Substance: Fuel oil-on site heat
Content Description: Fuel Oil - Onsite Heat
Install Date: Not reported

Install Date: Not reported Status: Removed Status Date: 01-MAY-2004

Construction:

Construction Category: Not reported Construction Description: Not reported

Monitoring:

Petro Monitoring Category: Not reported Monitoring Description: Not reported

Piping:

Piping Category: Not reported Piping Description: Not reported

Tank Id: 3 Gallons: 65

Tank Location: ABOVEGROUND
Substance: Fuel oil-on site heat
Content Description: Fuel Oil - Onsite Heat

Install Date: Not reported
Status: Removed
Status Date: 01-MAY-2004

Construction:

Construction Category: Not reported Construction Description: Not reported

Monitoring:

Petro Monitoring Category: Not reported Monitoring Description: Not reported

Piping:

Piping Category: Not reported Piping Description: Not reported

Direction
Distance
Distance (ft.)

Distance (ft.)

Elevation Site

EDR ID Number

Database(s)

EPA ID Number

GAINESVILLE CITY-REGIONAL UTIL (Continued)

Tank Id: 2 Gallons: 65

Tank Location: ABOVEGROUND Substance: Fuel oil-on site heat Content Description: Fuel Oil - Onsite Heat

Install Date: Not reported Status: Removed Status Date: 01-MAY-2004

Construction:

Construction Category: Not reported Construction Description: Not reported

Monitoring:

Petro Monitoring Category: Not reported Monitoring Description: Not reported

Piping:

Piping Category: Not reported Piping Description: Not reported

Tank ld: 10 Gallons: 10000

Tank Location: ABOVEGROUND

Substance: Misc. petrol-based product Content Description: Misc Petrol-Based Product

Install Date: 01-AUG-1982 Status: In service Status Date: Not reported

Construction:

Construction Category: Not reported Construction Description: Not reported

Monitoring:

Petro Monitoring Category: Not reported Monitoring Description: Not reported

Piping:

Piping Category: Not reported Piping Description: Not reported

Tank Id: 1 Gallons: 65

Tank Location: ABOVEGROUND
Substance: Fuel oil-on site heat
Content Description: Fuel Oil - Onsite Heat

Install Date: Not reported Status: In service Status Date: Not reported

A100267230

MAP FINDINGS Map ID

Direction Distance Distance (ft.)

EDR ID Number Elevation Site Database(s) **EPA ID Number**

GAINESVILLE CITY-REGIONAL UTIL (Continued)

A100267230

Construction:

Construction Category: Not reported Construction Description: Not reported

Monitoring:

Petro Monitoring Category: Not reported Monitoring Description: Not reported

Piping:

Piping Category: Not reported Piping Description: Not reported

GRU-WATER DEPT 250 ALACHUA CO. FL S102996238 Α4 West **528 SE 5TH AVE** N/A

< 1/8 GAINESVILLE, FL 32601

531 ft.

Site 3 of 6 in cluster A

Relative: ALACHUA CO. FL: Lower ACEPD Number: 8491

Actual: Class: Exempt Facilities - No Hazardous Materials Stored Onsite Or Development Review Projects

143 ft. Close Date: Not reported Tanks: Not reported

Last Inspection DtNot reported

Α5 **GRU OP CENTER PADS** 1000698406 West **555 SOUTHEAST 5TH AVENUE** RCRA-SQG FLD000735738 < 1/8 GAINESVILLE, FL 32602 **FINDS**

544 ft.

Site 4 of 6 in cluster A

Relative: RCRAInfo: Lower

Owner: RICHARD M CAMERON, DIRECTOR

Actual: (904) 374-2703 142 ft. EPA ID: FLD000735738 RICHARD M Contact:

(904) 374-2703

Classification: **Small Quantity Generator**

TSDF Activities: Not reported

Violation Status: No violations found

FINDS:

Other Pertinent Environmental Activity Identified at Site

RCRAInfo is a national information system that supports the Resource Conservation and Recovery Act (RCRA) program through the tracking of events and activities related to facilities that generate, transport, and treat, store, or dispose of hazardous waste. RCRAInfo allows RCRA program staff to track the notification, permit, compliance, and corrective action activities required under RCRA.

Direction
Distance
Distance (ft.)

Distance (ft.)

Elevation Site

EDR ID Number

Database(s)

EPA ID Number

A6 GRU-J.R. KELLY GENERATING STATION ALACHUA CO. FL S106730068
West 515 SE 5 ST N/A

515 SE 5 ST GAINESVILLE, FL 32602

< 1/8 577 ft.

Site 5 of 6 in cluster A

Relative: Lower ALACHUA CO. FL: ACEPD Number: 0483

Actual: Class: Regulated Hazardous Materials Facilities

141 ft. Close Date: Not reported

Tanks: 11 Last Inspection Dt2/14/2007

A7 CITY OF GAINESVILLE WATER DISTRICT DEPT ALACHUA CO. FL \$106255978

West 508 SE 5TH ST

< 1/8 GAINESVILLE, FL 32601

594 ft.

Site 6 of 6 in cluster A

Relative: Lower ALACHUA CO. FL: ACEPD Number: 8546

Actual: Class: Exempt Facilities - No Hazardous Materials Stored Onsite Or Development Review Projects

141 ft. Close Date: Not reported

Tanks: Not reported Last Inspection DtNot reported

8 MAGNOLIA PLANTATION B & B ALACHUA CO. FL S101882895

NNE 309 SE 7TH ST

1/8-1/4 GAINESVILLE, FL 32601

702 ft.

Relative: ALACHUA CO. FL: ACEPD Number: 8164

Class: Exempt Facilities - No Hazardous Materials Stored Onsite Or Development Review Projects

Actual: Close Date: Not reported
159 ft. Tanks: Not reported
Last Inspection DtNot reported

B9 MT OLIVE A.M.E. CHURCH ALACHUA CO. FL S101883060

SE 721 SE 8TH ST N/A

1/8-1/4 GAINESVILLE, FL 32601

773 ft.

Site 1 of 2 in cluster B

Relative: Lower ALACHUA CO. FL: ACEPD Number: 8342

Actual: Class: Exempt Facilities - No Hazardous Materials Stored Onsite Or Development Review Projects

143 ft. Close Date: Not reported

Tanks: Not reported
Last Inspection Dt:Not reported

N/A

N/A

MAP FINDINGS Map ID

Direction Distance Distance (ft.)

EDR ID Number Elevation Site Database(s) **EPA ID Number**

10 LEWIS OIL CO INC. ALACHUA CO. FL S104137522 SSW **605 E DEPOT AV** N/A

1/8-1/4 GAINESVILLE, FL 32602

881 ft.

ALACHUA CO. FL: Relative:

ACEPD Number: 0008-00 Lower

Regulated Hazardous Materials Facilities Class:

Actual: Close Date: Not reported

134 ft. Tanks: 11

Last Inspection Dt5/24/2005

ACEPD Number: 0008-01

Regulated Hazardous Materials Facilities Class:

Close Date: Not reported Tanks: Not reported Last Inspection Dt3/23/2005

U001340559 **B11** HARVEYS MARKET ALACHUA CO. FL

ESE 802 SE 7TH AVE UST N/A

1/8-1/4 GAINESVILLE, FL 32601 916 ft.

Site 2 of 2 in cluster B Relative:

ALACHUA CO. FL: Lower ACEPD Number: 0670

Actual: Class: Exempt Facilities - No Hazardous Materials Stored Onsite Or Development Review Projects

144 ft. Close Date: Not reported

Tanks: Not reported Last Inspection Dt3/28/1991

UST:

Facility ID: 9100187 Facility Phone: Not reported Facility Status: CLOSED

Facility Type: Fuel User / Non-retail Type Description: Fuel user/Non-retail

DEP Contrctr Own: No

29 39 7 / 82 19 11 Lat/Long (dms):

Positioning Method: **UNVR**

Owner:

Owner Id: 6983 Owner Name: FENS, BOB Owner Address: 802 SE 7TH AVE Owner Address 2: Not reported

Owner City, St, Zip: GAINESVILLE, FL 32601

Owner Contact: **BOB FENS** Owner Phone: (904) 372-2227

Tank Id: Vessel Indicator: TANK Gallons: 550

UNDERGROUND Tank Location: Substance: Unleaded gas Content Description: Unleaded Gas Install Date: Not reported Removed Status: Status Date: 31-MAR-1991

Direction
Distance
Distance (ft.)
Elevation Site

Distance (ft.)

Elevation Site

EDR ID Number

EPA ID Number

HARVEYS MARKET (Continued)

U001340559

Construction:

Construction Category: Not reported Construction Description: Not reported

Monitoring:

Petro Monitoring Category: Not reported Monitoring Description: Not reported

Piping:

Piping Category: Not reported Piping Description: Not reported

Tank Id: 2
Vessel Indicator: TANK
Gallons: 550

Tank Location: UNDERGROUND
Substance: Unleaded gas
Content Description: Unleaded Gas
Install Date: Not reported
Status: Removed
Status Date: 31-MAR-1991

Construction:

Construction Category: Not reported Construction Description: Not reported

Monitoring:

Petro Monitoring Category: Not reported Monitoring Description: Not reported

Piping:

Piping Category: Not reported Piping Description: Not reported

Tank Id: 3 Vessel Indicator: TANK Gallons: 287

Tank Location: UNDERGROUND
Substance: Kerosene
Content Description: Kerosene
Install Date: Not reported
Status: Removed
Status Date: 31-MAR-1991

Construction:

Construction Category: Not reported Construction Description: Not reported

Monitoring:

Petro Monitoring Category: Not reported Monitoring Description: Not reported

Direction
Distance
Distance (ft.)

Distance (ft.)

Elevation Site

EDR ID Number

EPA ID Number

EPA ID Number

HARVEYS MARKET (Continued) U001340559

Piping:

Piping Category: Not reported Piping Description: Not reported

C12 GRU UTILITIES FLEET MGT RCRA-SQG 1000700534
West 405 S E 5 AVENUE FINDS FLD982118390

1/8-1/4 GAINESVILLE, FL 32602

922 ft.

Site 1 of 2 in cluster C

Relative: Lower RCRAInfo:

Owner: REID MILTON-FLT MGR

Actual: (904) 374-2261 **148 ft.** EPA ID: FLD982118390

Contact: Not reported

Classification: Small Quantity Generator

TSDF Activities: Not reported

Violation Status: No violations found

FINDS:

Other Pertinent Environmental Activity Identified at Site

RCRAInfo is a national information system that supports the Resource Conservation and Recovery Act (RCRA) program through the tracking of events and activities related to facilities that generate, transport, and treat, store, or dispose of hazardous waste. RCRAInfo allows RCRA program staff to track the notification, permit, compliance, and corrective action activities required under RCRA.

Site 2 of 2 in cluster C

Relative: Equal ALACHUA CO. FL: ACEPD Number: 0210

Actual: Class: Regulated Hazardous Materials Facilities

149 ft. Close Date: Not reported

Tanks: 7

Last Inspection Dt:1/3/2006

LUST:

Region: STATE
Datum: 8518120
2nd Facility Addr: Not reported
District: Northeast District
Facility Status: OPEN

Facility Status: OPEN

Facility Type: H - Local Government -

Direction
Distance
Distance (ft.)

Distance (ft.)

Elevation Site

EDR ID Number

Database(s)

EPA ID Number

GAINESVILLE CITY-FLEET MAINT FACILITY (Continued)

U001545861

Operator: DEXTER MARTIN Facility Phone: (352) 334-2979 Name Update: 04-13-2001 Address Update: Not reported

Lat/Long (dms): 29 38 51.671 / 82 19 16.8477

Feature: Not reported Method: AGPS
Datum: 0
Section: 004
Township: 10S
Range: 20E

Score When Ranked: 10
Score Effective Date: 06-23-2004
Score When Ranked: 10
Facility Cleanup Rank: 8533
Related Party ID: 36197

Related Party Role: ACCOUNT OWNER

Related Party Begin: 10-17-1996

Related Party: GAINESVILLE REGIONAL UTIL FLEET MGMT

Related Party Addr:
Related Party Addr 2:
Related Party City, St, Zip:
Related Prty Contact:
Related Party Phone:

PO BOX 490 SSM STATION 54
ATTN: DEXTER MARTIN
GAINESVILLE, FL 32602
DEXTER MARTIN
(352) 334-2848

RP Bad Address: No

Facscore:

10 Highest current score: Score Effective Date: 6/23/2004 Discharge Score Effective: 6/23/2004 Lat dd: 29 Lat mm: 38 Lat ss: 51.671 Long dd: 82 Long mm: 19 16.8477 Long ss: Facility Status: OPEN

Facility Type: H - Local Government

Facility Cleanup Status: ONGO Srp Stcm Related Party Id: 36197

Fprtc FacParty Related Type Id: ACCOUNT OWNER Contact: DEXTER MARTIN

Contact Company: GAINESVILLE REGIONAL UTIL FLEET MGMT

Contact Address: PO BOX 490 SSM STATION 54

Contact City: GAINESVILLE

 Contact Stat:
 FL

 Contact Zip:
 32602

 Phone:
 3523342848

Bad Address Ind: N

District: NED
Facility ID: 8518120
Discharge Date: 01-29-1987
Pct Discharge Combined With: Not reported

Cleanup Required: R - CLEANUP REQUIRED

Discharge Cleanup Status: RA - RA ONGOING

Disch Cleanup Status Dt: 10-09-2000
Cleanup Work Status: INACTIVE

Direction
Distance
Distance (ft.)

Distance (ft.)

Elevation Site

EDR ID Number

Database(s)

EPA ID Number

GAINESVILLE CITY-FLEET MAINT FACILITY (Continued)

U001545861

Information Source: E - EDI
Other Source Description: Not reported

Eligibility Indicator:

Site Manager: Not reported Site Mgr End Date: Not reported

Tank Office:

Score When Ranked:

Score Effective Date:

Facility Cleanup Rank:

District:

Facility ID:

Discharge Date:

Pt Discharge Combined With:

Store Effective Date:

06-23-2004

8533

NED

8518120

01-29-1987

Pt Discharge Combined With:

Not reported

Cleanup Required: R - CLEANUP REQUIRED Discharge Cleanup Status: RA - RA ONGOING

Disch Cleanup Status Dt: 10-09-2000
Cleanup Work Status: INACTIVE
Information Source: E - EDI
Other Source Description: Not reported
Application Received Dt: 02-06-1987

Cleanup Program: E - EARLY DETECTION INCENTIVE

 Eligibility Status:
 E - ELIGIBLE

 Elig Status Date:
 05-28-1987

 Letter Of Intent Dt:
 02-11-1987

 Elig Letter Sent:
 05-28-1987

 Redetermined:
 No

 Inspection Date:
 03-20-1987

 Site Manager:
 Not reported

Site Mgr End Date:

Tank Office:
Score When Ranked:
Score Effective Date:
Facility Cleanup Rank:
Deductible Amount:
Deductible Paid To Date:

Co-Pay Paid To Date:

Not reported
\$0.00
Not reported
Not reported

Co-Pay Amount:

Co-Pay Paid To Date:

Co-Pay Paid To Date:

So.00

Cap Amount:

Not reported

Not reported

NED

Facility ID:

Discharge Date:

Pct Discharge Combined With:

Not reported

Not reported

Not reported

Not reported

Cleanup Required: R - CLEANUP REQUIRED Discharge Cleanup Status: RA - RA ONGOING

Disch Cleanup Status Dt: 10-09-2000
Cleanup Work Status: INACTIVE
Information Source: E - EDI
Other Source Description: E - ELIGIBLE
Site Manager: Not reported
Site Mgr End Date: Not reported

Tank Office: Score When Ranked: 10

Score Effective Date: 06-23-2004
Facility Cleanup Rank: 8533
Contaminated Drinking Wells: 0
Contaminated Monitoring Well: Yes

Direction
Distance
Distance (ft.)

Distance (ft.)

Elevation Site

EDR ID Number

Database(s)

EPA ID Number

GAINESVILLE CITY-FLEET MAINT FACILITY (Continued)

U001545861

Contaminated Soil: No Contaminated Surface Water: No Contaminated Ground Water: No

Pollutant: A - LEADED GAS
Pollutant Other Description: Not reported
Gallons Discharged: Not reported
District: NED
Facility ID: 8518120
Discharge Date: 01-29-1987
Pct Discharge Combined With: Not reported

Cleanup Required: R - CLEANUP REQUIRED Discharge Cleanup Status: RA - RA ONGOING

Disch Cleanup Status Dt: 10-09-2000
Cleanup Work Status: INACTIVE
Information Source: E - EDI
Other Source Description: Not reported
Elig Indicator: E - ELIGIBLE
Site Manager: Not reported
Site Mgr End Date: Not reported

Tank Office:

Score When Ranked: 10
Score Effective Date: 06-23-2004
Facility Cleanup Rank: 8533
Contaminated Drinking Wells: 0
Contaminated Monitoring Well: Yes
Contaminated Soil: No
Contaminated Surface Water: No
Contaminated Ground Water: No

Pollutant: B - UNLEADED GAS
Pollutant Other Description: Not reported
Gallons Discharged: Not reported
District: NED
Facility ID: 8518120
Discharge Date: 01-29-1987

Cleanup Required: R - CLEANUP REQUIRED Discharge Cleanup Status: RA - RA ONGOING

Disch Cleanup Status Dt: 10-09-2000
Cleanup Work Status: INACTIVE
Information Source: E - EDI
Other Source Description: E - ELIGIBLE
Site Manager: Not reported
Site Mgr End Date: Not reported

Pct Discharge Combined With: Not reported

Tank Office:

Score When Ranked: 10
Score Effective Date: 06-23-2004
Facility Cleanup Rank: 8533
Contaminated Drinking Wells: 0
Contaminated Monitoring Well: Yes
Contaminated Soil: No
Contaminated Surface Water: No
Contaminated Ground Water: No

Pollutant: D - VEHICULAR DIESEL

Pollutant Other Description: Not reported Gallons Discharged: Not reported District: NED

Direction
Distance
Distance (ft.)

Distance (ft.)

Elevation Site

EDR ID Number

EPA ID Number

GAINESVILLE CITY-FLEET MAINT FACILITY (Continued)

U001545861

Facility ID: 8518120 Facility Status: OPEN

Facility Type: H - Local Government - Local Government

Score When Ranked: 10
Discharge Date: 01-29-1987
Pct Discharge Combined With: Not reported

Cleanup Required: R - CLEANUP REQUIRED Discharge Cleanup Status: RA - RA ONGOING

Disch Cleanup Status Dt: 10-09-2000
Cleanup Work Status: INACTIVE
Eligibility Indicator: E

Site Manager: Not reported Site Mgr End Date: Not reported

Tank Office: -SR Task ID: 8522

SR Cleanup Responsible: RP - RESPONSIBLE PARTY

SR Funding Elig Type: -

SR Actual Cost: \$6,152.00
SR Actual Completion Date: 03-01-1989
SR Payment Date: 03-01-1989
SR Oral Date: Not reported
SR Written Date: Not reported
Soil Removal: Yes
Free Product Removal: Not reported

Free Product Removal:

Soil Tonnage Removed:

Soil Treatment:

Other Treatment:

SR Alt Procedure Recieved:

SR Alt Procedure Status:

SR Alt Procedure Status Date:

SR Alt Procedure Comments:

Not reported

Not reported

Not reported

SA ID: 8523

SA Cleanup Responsible: RP - RESPONSIBLE PARTY

SA Funding Elig Type: -

SA Actual Cost:
SA Actual Completion Date:
SA Payment Date:
O7-11-1990
O7-17-1992
RAP Task ID:
8524

RAP Cleanup Responsible ID: RP - RESPONSIBLE PARTY

RAP Funding Elig Type: -

RAP Actual Cost: \$57,375.26 RAP Actual Completion Date: Not reported RAP Payment Date: 07-17-1992 RAP Last Order Approved: 9/19/1990 RA Task ID: 8525

RA Cleanup Responsible: RP - RESPONSIBLE PARTY

RA Funding Elig Type:

Ra Years to Complete: Not reported RA Actual Cost: Not reported

SRC Action Type:

SRC Submit Date: Not reported SRC Review Date: Not reported

SRC Completion Status: -

SRC Completion Status Dt: Not reported SRC Issue Date: Not reported SRC Comment: Not reported

Direction
Distance
Distance (ft.)

Distance (ft.)

Elevation Site

EDR ID Number

EPA ID Number

GAINESVILLE CITY-FLEET MAINT FACILITY (Continued)

U001545861

UST:

Facility ID: 8518120 Facility Phone: (352) 334-2979

Facility Status: OPEN

Facility Type: Local Government Type Description: Local Government

DEP Contrctr Own: No

Lat/Long (dms): 29 38 50 / 82 19 13

Positioning Method: AGPS

Owner:

Owner Id: 36197

Owner Name: GAINESVILLE REGIONAL UTIL FLEET MGMT

Owner Address: PO BOX 490 SSM STATION 54
Owner Address 2: ATTN: DEXTER MARTIN
Owner City,St,Zip: GAINESVILLE, FL 32602
Owner Contact: DEXTER MARTIN
Owner Phone: (352) 334-2848

Tank ld: 1

Vessel Indicator: TANK Gallons: 2000

Tank Location: UNDERGROUND Substance: Kerosene Content Description: Install Date: Not reported Status: Removed Status Date: 28-FEB-1987

Construction:

Construction Category: Not reported Construction Description: Not reported

Monitoring:

Petro Monitoring Category: Not reported Monitoring Description: Not reported

Piping:

Piping Category: Not reported Piping Description: Not reported

Tank Id: 15 Vessel Indicator: TANK Gallons: 1000

Tank Location: UNDERGROUND
Substance: Leaded gas
Content Description: Leaded Gas
Install Date: Not reported
Status: Removed
Status Date: 30-APR-1991

Construction:

Construction Category: Not reported Construction Description: Not reported

Direction
Distance
Distance (ft.)

Distance (ft.)

Elevation Site

EDR ID Number

Database(s)

EPA ID Number

GAINESVILLE CITY-FLEET MAINT FACILITY (Continued)

U001545861

Monitoring:

Petro Monitoring Category: Not reported Monitoring Description: Not reported

Piping:

Piping Category: Not reported Piping Description: Not reported

Tank Id: 16 Vessel Indicator: TANK Gallons: 560

Tank Location: UNDERGROUND
Substance: Vehicular diesel
Content Description: Vehicular Diesel
Install Date: Not reported
Status: Removed
Status Date: 30-APR-1991

Construction:

Construction Category: Not reported Construction Description: Not reported

Monitoring:

Petro Monitoring Category: Not reported Monitoring Description: Not reported

Piping:

Piping Category: Not reported Piping Description: Not reported

Tank Id: 1R1 Vessel Indicator: TANK Gallons: 20000

Tank Location: UNDERGROUND
Substance: Vehicular diesel
Content Description: Vehicular Diesel
Install Date: 01-APR-1987
Status: In service
Status Date: Not reported

Construction:

Construction Category: Not reported Construction Description: Not reported

Monitoring:

Petro Monitoring Category: Not reported Monitoring Description: Not reported

Piping:

Piping Category: Not reported Piping Description: Not reported

Direction
Distance
Distance (ft.)
Elevation Site

e (ft.) EDR ID Number on Site Database(s) EPA ID Number

GAINESVILLE CITY-FLEET MAINT FACILITY (Continued)

U001545861

Tank Id: 2
Vessel Indicator: TANK
Gallons: 10000

Tank Location: UNDERGROUND
Substance: Leaded gas
Content Description: Leaded Gas
Install Date: Not reported
Status: Removed
Status Date: 28-FEB-1987

Construction:

Construction Category: Not reported Construction Description: Not reported

Monitoring:

Petro Monitoring Category: Not reported Monitoring Description: Not reported

Piping:

Piping Category: Not reported Piping Description: Not reported

Tank ld: 2R1 Vessel Indicator: TANK Gallons: 15000

Tank Location: UNDERGROUND
Substance: Unleaded gas
Content Description: Unleaded Gas
Install Date: 01-APR-1987
Status: In service
Status Date: Not reported

Construction:

Construction Category: Not reported Construction Description: Not reported

Monitoring:

Petro Monitoring Category: Not reported Monitoring Description: Not reported

Piping:

Piping Category: Not reported Piping Description: Not reported

Tank Id: 3 Vessel Indicator: TANK Gallons: 5000

Tank Location: UNDERGROUND
Substance: Vehicular diesel
Content Description: Vehicular Diesel
Install Date: Not reported
Status: Removed
Status Date: 28-FEB-1987

Direction
Distance
Distance (ft.)

Distance (ft.)

Elevation Site

EDR ID Number

EPA ID Number

GAINESVILLE CITY-FLEET MAINT FACILITY (Continued)

U001545861

Construction:

Construction Category: Not reported Construction Description: Not reported

Monitoring:

Petro Monitoring Category: Not reported Monitoring Description: Not reported

Piping:

Piping Category: Not reported Piping Description: Not reported

Tank Id: 3R1 Vessel Indicator: TANK Gallons: 6000

Tank Location: UNDERGROUND
Substance: Unleaded gas
Content Description: Unleaded Gas
Install Date: 01-APR-1987
Status: In service
Status Date: Not reported

Construction:

Construction Category: Not reported Construction Description: Not reported

Monitoring:

Petro Monitoring Category: Not reported Monitoring Description: Not reported

Piping:

Piping Category: Not reported Piping Description: Not reported

Tank ld: 4
Vessel Indicator: TANK
Gallons: 10000

Tank Location: UNDERGROUND
Substance: Vehicular diesel
Content Description: Vehicular Diesel
Install Date: Not reported
Status: Removed
Status Date: 28-FEB-1987

Construction:

Construction Category: Not reported Construction Description: Not reported

Monitoring:

Petro Monitoring Category: Not reported Monitoring Description: Not reported

Direction
Distance
Distance (ft.)
Elevation Site

EDR ID Number
Database(s) EPA ID Number

.

GAINESVILLE CITY-FLEET MAINT FACILITY (Continued)

U001545861

Piping:

Piping Category: Not reported Piping Description: Not reported

Tank Id: 5
Vessel Indicator: TANK
Gallons: 10000

Tank Location: UNDERGROUND
Substance: Unleaded gas
Content Description: Unleaded Gas
Install Date: Not reported
Status: Removed
Status Date: 28-FEB-1987

Construction:

Construction Category: Not reported Construction Description: Not reported

Monitoring:

Petro Monitoring Category: Not reported Monitoring Description: Not reported

Piping:

Piping Category: Not reported Piping Description: Not reported

Tank ld: 6
Vessel Indicator: TANK
Gallons: 2000

Tank Location: UNDERGROUND
Substance: Unleaded gas
Content Description: Unleaded Gas
Install Date: Not reported
Status: Removed
Status Date: 28-FEB-1987

Construction:

Construction Category: Not reported Construction Description: Not reported

Monitoring:

Petro Monitoring Category: Not reported Monitoring Description: Not reported

Piping:

Piping Category: Not reported Piping Description: Not reported

Tank Id: 7
Vessel Indicator: TANK
Gallons: 888

Tank Location: UNDERGROUND Substance: Unknown/Not reported

Direction
Distance
Distance (ft.)

Distance (ft.) EDR ID Number Elevation Site EPA ID Number

GAINESVILLE CITY-FLEET MAINT FACILITY (Continued)

Content Description: Unknown/Not Reported

Install Date: Not reported Status: Removed Status Date: Not reported

Construction:

Construction Category: Not reported Construction Description: Not reported

Monitoring:

Petro Monitoring Category: Not reported Monitoring Description: Not reported

Piping:

Piping Category: Not reported Piping Description: Not reported

Tank ld: 8
Vessel Indicator: TANK
Gallons: 888

Tank Location: UNDERGROUND
Substance: Unknown/Not reported
Content Description: Unknown/Not Reported

Install Date: Not reported Status: Removed Status Date: Not reported

Construction:

Construction Category: Not reported Construction Description: Not reported

Monitoring:

Petro Monitoring Category: Not reported Monitoring Description: Not reported

Piping:

Piping Category: Not reported Piping Description: Not reported

AST:

Facility Phone: (352) 334-2979

Facility Status: OPEN

Facility Type: Local Government
Type Description: Local Government

DEP Contrctr Own: No

Lat/Long (dms): 29 38 50 / 82 19 13

Positioning Method: AGPS

Owner:

Owner Id: 36197

Owner Name: GAINESVILLE REGIONAL UTIL FLEET MGMT

Owner Address: PO BOX 490 SSM STATION 54
Owner Address 2: ATTN: DEXTER MARTIN

U001545861

Direction
Distance
Distance (ft.)

Distance (ft.)

Elevation Site

EDR ID Number

Database(s)

EPA ID Number

GAINESVILLE CITY-FLEET MAINT FACILITY (Continued)

Owner City,St,Zip: GAINESVILLE, FL 32602
Owner Contact: DEXTER MARTIN
Owner Phone: (352) 334-2848

Tank Id: 9
Gallons: 500

Tank Location: ABOVEGROUND Substance: Fuel oil-on site heat Content Description: Fuel Oil - Onsite Heat

Install Date: Not reported Status: Removed Status Date: 01-DEC-2003

Construction:

Construction Category: Not reported Construction Description: Not reported

Monitoring:

Petro Monitoring Category: Not reported Monitoring Description: Not reported

Piping:

Piping Category: Not reported Piping Description: Not reported

Tank ld: 14 Gallons: 100

Tank Location: ABOVEGROUND

Substance: Misc. petrol-based product Content Description: Misc Petrol-Based Product

Install Date: Not reported Status: In service Status Date: Not reported

Construction:

Construction Category: Not reported Construction Description: Not reported

Monitoring:

Petro Monitoring Category: Not reported Monitoring Description: Not reported

Piping:

Piping Category: Not reported Piping Description: Not reported

Tank Id: 13 Gallons: 250

Tank Location: ABOVEGROUND Substance: Waste oil Content Description: Waste Oil Install Date: Not reported

U001545861

Direction
Distance
Distance (ft.)

Distance (ft.)

Elevation Site

EDR ID Number

EPA ID Number

GAINESVILLE CITY-FLEET MAINT FACILITY (Continued)

U001545861

Status: In service
Status Date: Not reported

Construction:

Construction Category: Not reported Construction Description: Not reported

Monitoring:

Petro Monitoring Category: Not reported Monitoring Description: Not reported

Piping:

Piping Category: Not reported Piping Description: Not reported

Tank ld: 12 Gallons: 500

Tank Location: ABOVEGROUND
Substance: Waste oil
Content Description: Waste Oil
Install Date: Not reported
Status: In service
Status Date: Not reported

Construction:

Construction Category: Not reported Construction Description: Not reported

Monitoring:

Petro Monitoring Category: Not reported Monitoring Description: Not reported

Piping:

Piping Category: Not reported Piping Description: Not reported

Tank ld: 11 Gallons: 500

Tank Location: ABOVEGROUND Substance: Fuel oil-on site heat Content Description: Fuel Oil - Onsite Heat

Install Date: Not reported Status: In service Status Date: Not reported

Construction:

Construction Category: Not reported Construction Description: Not reported

Monitoring:

Petro Monitoring Category: Not reported

Direction
Distance
Distance (ft.)

Distance (ft.)

Elevation Site

EDR ID Number

Database(s)

EPA ID Number

GAINESVILLE CITY-FLEET MAINT FACILITY (Continued)

U001545861

Monitoring Description: Not reported

Piping:

Piping Category: Not reported Piping Description: Not reported

Tank Id: 10 Gallons: 500

Tank Location: ABOVEGROUND Substance: Fuel oil-on site heat Content Description: Fuel Oil - Onsite Heat

Install Date: Not reported Status: In service Status Date: Not reported

Construction:

Construction Category: Not reported Construction Description: Not reported

Monitoring:

Petro Monitoring Category: Not reported Monitoring Description: Not reported

Piping:

Piping Category: Not reported Piping Description: Not reported

D14 FORMER RINKLER/CSX PROPERTY

WSW 900 S.E. 4TH STREET 1/8-1/4 GAINESVILLE, FL 32602 1129 ft.

Site 1 of 2 in cluster D

Relative: Lower

140 ft.

er US BROWNFIELDS:

Recipient Name: Florida Dept. of Environmental Protection

Actual: Florida DEP (ST03)

Name: Former Rinkler/CSX Property Parcel #: 16004-000-000

 Parcel size:
 2.77

 Latitude:
 29.64518

 Longitude:
 -82.32136

HCM: Address Matching-House Number

Map scale: 1:24,000

Point of reference: Center of a Facility or Station Horiz. collect. method: North American Datum of 1983

ACRES property ID: 42303 Start date: 8/1/2000 Complete date: 08/01/00

Accomplishment: Phase I Environmental Assessment

Ownership entity: Government

Recipient Name: Florida Dept. of Environmental Protection

Project Name: Florida DEP (ST03)

Name: Former Rinkler/CSX Property

1009912673

N/A

US BROWNFIELDS

Direction
Distance
Distance (ft.)

Distance (ft.)

Elevation Site

EDR ID Number

EPA ID Number

FORMER RINKLER/CSX PROPERTY (Continued)

Parcel #: 16004-000-000

 Parcel size:
 2.77

 Latitude:
 29.64518

 Longitude:
 -82.32136

HCM: Address Matching-House Number

Map scale: 1:24,000

Point of reference: Center of a Facility or Station Horiz. collect. method: North American Datum of 1983

ACRES property ID: 42303 Start date: 12/1/2006 Complete date: 12/01/06

Accomplishment: Phase II Environmental Assessment

Ownership entity: Government

Recipient Name: Florida Dept. of Environmental Protection

Project Name: Florida DEP (ST03)

Name: Former Rinkler/CSX Property

Parcel #: 16004-000-000

 Parcel size:
 2.77

 Latitude:
 29.64518

 Longitude:
 -82.32136

HCM: Address Matching-House Number

Map scale: 1:24,000

Point of reference: Center of a Facility or Station Horiz. collect. method: North American Datum of 1983

ACRES property ID: 42303 Start date: 1/8/1996 Complete date: 01/08/96

Accomplishment: Phase II Environmental Assessment

Ownership entity: Government

Recipient Name: Florida Dept. of Environmental Protection

Project Name: Florida DEP (ST03)

Name: Former Rinkler/CSX Property

Parcel #: 16004-000-000

 Parcel size:
 2.77

 Latitude:
 29.64518

 Longitude:
 -82.32136

HCM: Address Matching-House Number

Map scale: 1:24,000

Point of reference: Center of a Facility or Station Horiz. collect. method: North American Datum of 1983

ACRES property ID: 42303
Start date: 4/1/2002
Complete date: 04/01/02

Accomplishment: Phase II Environmental Assessment

Ownership entity: Government

1009912673

MAP FINDINGS Map ID

Direction Distance Distance (ft.)

EDR ID Number Elevation Site Database(s) **EPA ID Number**

15 KRIKLAND COISH DECORATIVE PAINTING ALACHUA CO. FL S104410490 N/A

NNW 531 SE 2ND PL 1/8-1/4 GAINESVILLE, FL 32601

1181 ft.

ALACHUA CO. FL: Relative: ACEPD Number: 8410 Higher

Exempt Facilities - No Hazardous Materials Stored Onsite Or Development Review Projects Class:

Actual: Close Date: Not reported 152 ft. Tanks: Not reported Last Inspection DtNot reported

D16 TEXACO #246710220 RCRA-SQG 1000701715 wsw **621 SE DEPOT AVE FINDS** FLD984190934

1/8-1/4 GAINESVILLE, FL 32794

1256 ft.

Site 2 of 2 in cluster D

Relative: Lower

RCRAInfo:

Owner: KEN WHITE Actual:

(408) 875-7600 FLD984190934

140 ft. EPA ID: KEN WHITE Contact:

(408) 875-7600

Classification: **Small Quantity Generator**

TSDF Activities: Not reported

Violation Status: No violations found

FINDS:

Other Pertinent Environmental Activity Identified at Site

RCRAInfo is a national information system that supports the Resource Conservation and Recovery Act (RCRA) program through the tracking of events and activities related to facilities that generate, transport, and treat, store, or dispose of hazardous waste. RCRAInfo allows RCRA program staff to track the notification, permit, compliance, and

corrective action activities required under RCRA.

E17 JOHN R KELLY GENERATING STATION

West **605 SE 3RD ST**

1/8-1/4 GAINESVILLE, FL 32602

1272 ft.

Site 1 of 6 in cluster E

Relative: Lower

Actual: 147 ft.

TC1975568.1s Page 31

1000698407

FLD000735753

RCRA-SQG

FINDS

Map ID MAP FINDINGS
Direction
Distance

Distance (ft.)
Elevation Site

Database(s)

EDR ID Number EPA ID Number

JOHN R KELLY GENERATING STATION (Continued)

1000698407

RCRAInfo:

Owner: CHARLES HEIDT

(904) 374-2920

EPA ID: FLD000735753

Contact: CHARLES HEIDT

(904) 374-2920

Classification: Small Quantity Generator

TSDF Activities: Not reported

Violation Status: No violations found

FINDS:

Other Pertinent Environmental Activity Identified at Site

PCS (Permit Compliance System) is a computerized management information system that contains data on National Pollutant Discharge Elimination System (NPDES) permit holding facilities. PCS tracks the permit, compliance, and enforcement status of NPDES facilities.

EGRID

FRP

AFS (Aerometric Information Retrieval System (AIRS) Facility Subsystem) replaces the former Compliance Data System (CDS), the National Emission Data System (NEDS), and the Storage and Retrieval of Aerometric Data (SAROAD). AIRS is the national repository for information concerning airborne pollution in the United States. AFS is used to track emissions and compliance data from industrial plants. AFS data are utilized by states to prepare State Implementation Plans to comply with regulatory programs and by EPA as an input for the estimation of total national emissions. AFS is undergoing a major redesign to support facility operating permits required under Title V of the Clean Air Act.

The NEI (National Emissions Inventory) database contains information on stationary and mobile sources that emit criteria air pollutants and their precursors, as well as hazardous air pollutants (HAPs).

RACT/BACT/LAER Clearinghouse (RBLC) data base contains case-specific information on the 'Best Available' air pollution technologies that have been required to reduce the emission of air pollutants from stationary sources (e.g., power plants, steel mills, chemical plants, etc.). This information has been provided by State and local permitting agencies. The Clearinghouse also contains a regulation data base that summarizes EPA emission limits required in New Source Performance Standards (NSPS), National Emission Standards for Hazardous Air Pollutants (NESHAP), and Maximum Achievable Control Technology (MACT) standards.

CAMDBS (Clean Air Markets Division Business System) is a national information system that supports the implementation of market-based air pollution control programs administered by the Clean Air Markets Division, within the Office of Air and Radiation. These programs include the Acid Rain Program, established by Title IV of the Clean Air Act Amendments of 1990, and regional programs designed reduce the

Map ID MAP FINDINGS Direction

Distance Distance (ft.)

EDR ID Number Elevation Site Database(s) **EPA ID Number**

JOHN R KELLY GENERATING STATION (Continued)

1000698407

transport of ozone. These emissions trading programs allows regulated facilities (primarily electric utilities) to adopt the most cost-effective strategies to reduce emissions at their units. Units that reduce their emissions below the number of allowances they hold -- each allowance is equivalent to one ton of sulfur dioxide or nitrogen oxides -- may trade allowances with other units in their system, sell them to other utilities on the open market or through EPA auctions, or bank them to cover emissions in future years. CAMDBS functions include registering responsible officials, establishing allowance accounts, reporting hourly emissions data, and transferring allowances between accounts.

NCDB (National Compliance Data Base) supports implementation of the Federal Insecticide, Fungicide, and Rodenticide Act (FIFRA) and the Toxic Substances Control Act (TSCA). The system tracks inspections in regions and states with cooperative agreements, enforcement actions, and settlements.

RCRAInfo is a national information system that supports the Resource Conservation and Recovery Act (RCRA) program through the tracking of events and activities related to facilities that generate, transport, and treat, store, or dispose of hazardous waste. RCRAInfo allows RCRA program staff to track the notification, permit, compliance, and corrective action activities required under RCRA.

TRIS (Toxics Release Inventory System) contains information from facilities on the amounts of over 300 listed toxic chemicals that these facilities release directly to air, water, land, or that are transported off-site.

E18 **GRU-J.R.KELLY GENERATING STATION** West

605 SE 3RD ST

1/8-1/4 **GAINESVILLE, FL 32602**

1272 ft.

Site 2 of 6 in cluster E

Relative: Lower

ALACHUA CO. FL:

ACEPD Number: 0483-G

Actual: Class: Exempt Facilities - No Hazardous Materials Stored Onsite Or Development Review Projects 147 ft.

Close Date: Not reported Tanks: Not reported Last Inspection DtNot reported

WASTEWATER:

INDUSTRIAL Flag:

S106730165

N/A

ALACHUA CO. FL

WASTEWATER

MAP FINDINGS Map ID

Direction Distance Distance (ft.)

EDR ID Number Elevation Site Database(s) **EPA ID Number**

GRU-J.R.KELLY GENERATING STATION (Continued)

S106730165

District Office: NED FL0026646 Facility ID: NPDES Permitted Site: Yes

Facility Type: Industrial Wastewater

Status: Active - Existing, permitted facility/site for which effluent,

reclaimed water or wastewater residual discharge into the environment

and/or monitoring is taking place.

Facility Address: Not reported Unknown ownership. Owner Type:

Permit Capacity: 0.005 Domestic Water Class: Not reported

Party Name: Regina Embry, Electric Utility Environmental Engineer

Company Name: Gainesville Regional Utilities

RP Address: PO Box 147117 RP Address 2: Not reported

PR City, Stat, Zip: Gainesville FL 32614-7117

Telephone: 3523931299 Email: Not reported Issue Date: 10/22/2004 **Expiration Date:** 10/21/2009 DOC Description: Wastewater Permit

Treatment: Intermittently Operated Batch Treatment System For Low Vol & Metal

Cleaning W.W.

F19 **GAINESVILLE REGIONAL UTIL-ADMIN BLDG** AST A100271407 N/A

WNW 1/4-1/2 **301 SE 4TH AVE** GAINESVILLE, FL 32614

1376 ft.

Site 1 of 3 in cluster F

Relative:

Higher

AST: Facility Phone:

Facility Status: OPEN

Actual: 160 ft. Facility Type:

Local Government Type Description: Local Government

DEP Contrctr Own: No

Lat/Long (dms): Not reported Positioning Method: Not reported

Owner:

Owner Id: 50035

Owner Name: **GAINESVILLE REGIONAL UTILITIES**

(352) 393-1299

Owner Address: PO BOX 147117 #A136 Owner Address 2: ATTN: REGINA EMBRY Owner City, St, Zip: GAINESVILLE, FL 32614 Owner Contact: **REGINA EMBRY**

Owner Phone: (352) 393-1299

Tank Id: 1 Gallons: 4200

ABOVEGROUND Tank Location: Diesel-emergen generator Substance: Content Description: **Emerg Generator Diesel**

01-NOV-2004 Install Date: Status: In service Status Date: 01-NOV-2004

Direction
Distance
Distance (ft.)

Distance (ft.)

Elevation Site

EDR ID Number

Database(s)

EPA ID Number

GAINESVILLE REGIONAL UTIL-ADMIN BLDG (Continued)

A100271407

Construction:

Construction Category: Primary Construction

Construction Description: Steel

Construction Category: Secondary Containment

Construction Description: Double wall

Construction Category: Overfill/Spill

Construction Description: Spill containment bucket

Monitoring:

Petro Monitoring Category: Tank Monitoring

Monitoring Description: Monitor dbl wall tank space

Petro Monitoring Category: Tank Monitoring

Monitoring Description: Manual tank gauging - USTs

Petro Monitoring Category: Miscellaneous

Monitoring Description: Continuous electronic sensing

Piping:

Piping Category: Miscellaneous Attributes
Piping Description: Suction piping system

Piping Category: Primary Construction
Piping Description: Approved synthetic material

20 ALACHUA CNTY-SHERIFFS OFFICE

SSW 913 SE 5TH ST

1/4-1/2 GAINESVILLE, FL 32601

1378 ft.

Relative: ALACHUA CO. FL: ACEPD Number: 0299

Class: Exempt Facilities - No Hazardous Materials Stored Onsite Or Development Review Projects

Actual: Close Date: Not reported 133 ft. Close Date: Not reported Last Inspection Dt:7/21/1992

LUST:

Region: STATE
Datum: 8625814
2nd Facility Addr: Not reported
District: Northeast District

Facility Status: CLOSED

Facility Type: I - County Government Operator: WALLACE, GENE
Facility Phone: (904) 378-1641
Name Update: 01-30-2006
Address Update: Not reported

Lat/Long (dms): 29 38 34.5386 / 82 19 7.3912

Feature: Not reported Method: UNVR Datum: 0 Section: 009

ALACHUA CO. FL

LUST

UST

U001340253

N/A

Direction
Distance
Distance (ft.)

Distance (ft.)

Elevation Site

EDR ID Number

EPA ID Number

ALACHUA CNTY-SHERIFFS OFFICE (Continued)

U001340253

Township: 10S Range: 20E

Score When Ranked: 31

Score Effective Date: 04-21-2006

Score When Ranked: 72
Facility Cleanup Rank: 1043
Related Party ID: 391

Related Party Role: ACCOUNT OWNER

Related Party Begin: 05-27-1986

Related Party: ALACHUA CNTY BD OF COMMISSIONERS

Related Party Addr: PO BOX 1467
Related Party Addr 2: Not reported

Related Party City, St, Zip: GAINESVILLE, FL 32602 1467

Related Prty Contact: MIKE SEATON Related Party Phone: (352) 491-4481

RP Bad Address: No

Facscore:

Highest current score: 31 Score Effective Date: 4/21/2006 Discharge Score Effective: 4/21/2006 Lat dd: 29 Lat mm: 38 Lat ss: 34.5386 Long dd: 82 19 Long mm: Long ss: 7.3912 Facility Status: CLOSED

Facility Type: I - County Government

Facility Cleanup Status: ONGO Srp Stcm Related Party Id: 391

Fprtc FacParty Related Type Id:ACCOUNT OWNER Contact: MIKE SEATON

Contact Company: ALACHUA CNTY BD OF COMMISSIONERS

Contact Address: PO BOX 1467 Contact City: GAINESVILLE

 Contact Stat:
 FL

 Contact Zip:
 32602

 Phone:
 3524914481

Bad Address Ind: N

District: NED
Facility ID: 8625814
Discharge Date: 03-07-1988
Pct Discharge Combined With: Not reported

Cleanup Required: R - CLEANUP REQUIRED

Discharge Cleanup Status: RA - RA ONGOING

Disch Cleanup Status Dt: 10-09-2001
Cleanup Work Status: ACTIVE
Information Source: E - EDI
Other Source Description: Not reported

Eligibility Indicator:

Site Manager: KUCHIBHOTL_P
Site Mgr End Date: Not reported

Tank Office: PCLP1 - Alachua County

Score When Ranked: 31

Score Effective Date: 04-21-2006 Facility Cleanup Rank: 1043

Direction
Distance
Distance (ft.)

Distance (ft.)

Elevation Site

EDR ID Number

Database(s)

EPA ID Number

ALACHUA CNTY-SHERIFFS OFFICE (Continued)

U001340253

District: NED
Facility ID: 8625814
Discharge Date: 03-07-1988
Pct Discharge Combined With: Not reported

Cleanup Required: R - CLEANUP REQUIRED
Discharge Cleanup Status: RA - RA ONGOING
Disch Cleanup Status Dt: 10-09-2001
Cleanup Work Status: ACTIVE
Information Source: E - EDI
Other Source Description: Not reported
Application Received Dt: 03-08-1988

Cleanup Program: E - EARLY DETECTION INCENTIVE

Eligibility Status: E - ELIGIBLE
Elig Status Date: 06-17-1988
Letter Of Intent Dt: Not reported
Elig Letter Sent: 06-17-1988
Redetermined: No

Inspection Date: 05-26-1988
Site Manager: KUCHIBHOTL_P
Site Mgr End Date: Not reported

Tank Office: PCLP1 - Alachua County

Score When Ranked: 31

04-21-2006 Score Effective Date: Facility Cleanup Rank: 1043 Deductible Amount: Not reported Deductible Paid To Date: \$0.00 Co-Pay Amount: Not reported Co-Pay Paid To Date: \$0.00 Cap Amount: Not reported District: NED Facility ID: 8625814 Discharge Date: 03-07-1988 Pct Discharge Combined With: Not reported

Cleanup Required: R - CLEANUP REQUIRED Discharge Cleanup Status: RA - RA ONGOING

Disch Cleanup Status Dt: 10-09-2001
Cleanup Work Status: ACTIVE
Information Source: E - EDI
Other Source Description: Not reported
Elig Indicator: E - ELIGIBLE
Site Manager: KUCHIBHOTL_P
Site Mgr End Date: Not reported

Tank Office: PCLP1 - Alachua County

Score When Ranked: 31

Score Effective Date: 04-21-2006
Facility Cleanup Rank: 1043
Contaminated Drinking Wells: 0
Contaminated Monitoring Well: Yes
Contaminated Soil: No
Contaminated Surface Water: No
Contaminated Ground Water: Yes

Pollutant: A - LEADED GAS
Pollutant Other Description: Not reported
Gallons Discharged: Not reported
District: NED
Facility ID: 8625814
Discharge Date: 03-07-1988

Direction
Distance
Distance (ft.)

Distance (ft.)

Elevation Site

EDR ID Number

Database(s)

EPA ID Number

ALACHUA CNTY-SHERIFFS OFFICE (Continued)

Pct Discharge Combined With: Not reported

Cleanup Required: R - CLEANUP REQUIRED Discharge Cleanup Status: RA - RA ONGOING

Disch Cleanup Status Dt: 10-09-2001
Cleanup Work Status: ACTIVE
Information Source: E - EDI
Other Source Description: Not reported
Elig Indicator: E - ELIGIBLE
Site Manager: KUCHIBHOTL_P
Site Mgr End Date: Not reported

Tank Office: PCLP1 - Alachua County

Score When Ranked: 31
Score Effective Date: 04-21-2006
Facility Cleanup Rank: 1043

Facility Cleanup Rank: 1043
Contaminated Drinking Wells: 0
Contaminated Monitoring Well: Yes
Contaminated Soil: No
Contaminated Surface Water: No
Contaminated Ground Water: Yes

Pollutant: B - UNLEADED GAS

Pollutant Other Description: Not reported
Gallons Discharged: Not reported
District: NED
Facility ID: 8625814
Facility Status: CLOSED

Facility Type: I - County Government - County Government

Score When Ranked: 31
Discharge Date: 03-07-1988
Pct Discharge Combined With: Not reported

Cleanup Required: R - CLEANUP REQUIRED Discharge Cleanup Status: RA - RA ONGOING

Disch Cleanup Status Dt: 10-09-2001
Cleanup Work Status: ACTIVE
Eligibility Indicator: E

Site Manager: KUCHIBHOTL_P
Site Mgr End Date: Not reported

Tank Office: PCLP1 - Alachua County

SR Task ID: 8392

SR Cleanup Responsible: LP - LOCAL PROGRAM

SR Funding Elig Type: -

SR Actual Cost: Not reported SR Actual Completion Date: Not reported SR Payment Date: Not reported SR Oral Date: Not reported SR Written Date: Not reported Soil Removal: Not reported Free Product Removal: Not reported Soil Tonnage Removed: Not reported Soil Treatment: Not reported Not reported Other Treatment: SR Alt Procedure Recieved: Not reported SR Alt Procedure Status: Not reported SR Alt Procedure Status Date: Not reported SR Alt Procedure Comments: Not reported SA ID: 8393

SA Cleanup Responsible: LP - LOCAL PROGRAM

SA Funding Elig Type: -

U001340253

MAP FINDINGS Map ID

Direction Distance Distance (ft.)

EDR ID Number Elevation Site Database(s) **EPA ID Number**

ALACHUA CNTY-SHERIFFS OFFICE (Continued)

U001340253

SA Actual Cost: Not reported SA Actual Completion Date: 02-04-1994 SA Payment Date: Not reported RAP Task ID: 8394

RAP Cleanup Responsible ID: LP - LOCAL PROGRAM

RAP Funding Elig Type:

RAP Actual Cost: Not reported RAP Actual Completion Date: Not reported RAP Payment Date: Not reported RAP Last Order Approved: Not reported

RA Task ID: 8395

RA Cleanup Responsible: LP - LOCAL PROGRAM

RA Funding Elig Type:

Ra Years to Complete: Not reported **RA Actual Cost:** Not reported

SRC Action Type:

SRC Submit Date: Not reported SRC Review Date: Not reported

SRC Completion Status:

Not reported SRC Completion Status Dt: SRC Issue Date: Not reported SRC Comment: Not reported

UST:

Facility ID: 8625814 Facility Phone: (904) 378-1641 Facility Status: CLOSED

Facility Type: County Government Type Description: County Government

DEP Contrctr Own: No

29 47 30 / 82 29 35 Lat/Long (dms):

Positioning Method: **UNVR**

Owner:

Owner Id: 391

Owner Name: ALACHUA CNTY BD OF COMMISSIONERS

Owner Address: PO BOX 1467 Owner Address 2: Not reported

Owner City, St, Zip: GAINESVILLE, FL 32602

Owner Contact: MIKE SEATON Owner Phone: (352) 491-4481

Tank Id: Vessel Indicator: **TANK** Gallons: 2000

Tank Location: **UNDERGROUND** Substance: Unleaded gas Unleaded Gas Content Description: Install Date: Not reported Status: Removed Status Date: 31-AUG-1988

Construction:

Construction Category: Not reported Construction Description: Not reported

Direction
Distance
Distance (ft.)
Elevation Site

EDR ID Number
Database(s) EPA ID Number

ALACHUA CNTY-SHERIFFS OFFICE (Continued)

U001340253

Monitoring:

Petro Monitoring Category: Not reported Monitoring Description: Not reported

Piping:

Piping Category: Not reported Piping Description: Not reported

Tank Id: 2
Vessel Indicator: TANK
Gallons: 1000

Tank Location: UNDERGROUND
Substance: Unleaded gas
Content Description: Unleaded Gas
Install Date: Not reported
Status: Removed
Status Date: 31-AUG-1988

Construction:

Construction Category: Not reported Construction Description: Not reported

Monitoring:

Petro Monitoring Category: Not reported Monitoring Description: Not reported

Piping:

Piping Category: Not reported Piping Description: Not reported

Tank ld: 3 Vessel Indicator: TANK Gallons: 1000

Tank Location: UNDERGROUND
Substance: Unleaded gas
Content Description: Unleaded Gas
Install Date: Not reported
Status: Removed
Status Date: 31-AUG-1988

Construction:

Construction Category: Not reported Construction Description: Not reported

Monitoring:

Petro Monitoring Category: Not reported Monitoring Description: Not reported

Piping:

Piping Category: Not reported Piping Description: Not reported

Direction Distance Distance (ft.)

EDR ID Number Elevation Site Database(s) **EPA ID Number**

F21 **ARLINGTON SQUARE APARTMENTS** ALACHUA CO. FL S101881035 WNW

320 SE 3RD ST N/A

GAINESVILLE, FL 32601 1/4-1/2

1477 ft.

Site 2 of 3 in cluster F

Relative: ALACHUA CO. FL: Higher ACEPD Number: 7703

Actual: Class: Exempt Facilities - No Hazardous Materials Stored Onsite Or Development Review Projects

161 ft. Close Date: Not reported Tanks: Not reported Last Inspection Dt:4/4/2005

F22 **ARLINGTON SQUARE APARTMENTS** ALACHUA CO. FL S101881036

WNW **321 SE 3RD ST**

1/4-1/2 GAINESVILLE, FL 32601

1477 ft.

Site 3 of 3 in cluster F

Relative: ALACHUA CO. FL: Higher ACEPD Number: 7704

Actual: Class: Exempt Facilities - No Hazardous Materials Stored Onsite Or Development Review Projects

161 ft. Close Date: Not reported

Tanks: Not reported Last Inspection Dt:Not reported

E23 **JEFF'S MOTORCYCLES** ALACHUA CO. FL S101882613 N/A

West 518 SE 2ND ST

GAINESVILLE, FL 32601 1/4-1/2 1486 ft.

Site 3 of 6 in cluster E

Relative: Higher

ALACHUA CO. FL:

ACEPD Number: 0920-00

Regulated Hazardous Materials Facilities Actual: Class:

151 ft. Close Date: 09/30/1997 Tanks: Not reported Last Inspection Dt:5/4/1998

ACEPD Number: 0920-10

Regulated Hazardous Materials Facilities Class:

Close Date: Not reported Not reported Tanks: Last Inspection Dt:10/14/2005

G24 GOLDEN UPHOLSTERY ALACHUA CO. FL S101882249 N/A

West **501 SE 2ND ST**

1/4-1/2 GAINESVILLE, FL 32601

1487 ft. Relative:

Site 1 of 2 in cluster G

ALACHUA CO. FL: Higher

ACEPD Number: 7529

Actual: Class: Exempt Facilities - No Hazardous Materials Stored Onsite Or Development Review Projects

152 ft. Close Date: Not reported

> Not reported Tanks: Last Inspection Dt:Not reported

N/A

Direction Distance Distance (ft.)

EDR ID Number Elevation Site Database(s) **EPA ID Number**

G25 GAINESVILLE / CITY OF ALACHUA CO. FL S103913839

N/A

LUST

N/A

West 200 SE 5TH AVE 1/4-1/2 **GAINESVILLE, FL** 1492 ft.

Site 2 of 2 in cluster G

Relative: ALACHUA CO. FL: Higher ACEPD Number: 0719

Actual: Class: Exempt Facilities - No Hazardous Materials Stored Onsite Or Development Review Projects

152 ft. Close Date: Not reported Tanks: Not reported Last Inspection Dt:10/31/1991

H26 **RINKER MATERIALS-GAINESVILLE PLT** ALACHUA CO. FL U001545857

SSW 900 SE 4TH ST

GAINESVILLE, FL 32601 UST 1/4-1/2 1492 ft. **AST**

Site 1 of 2 in cluster H

Relative:

ALACHUA CO. FL: Lower ACEPD Number: 0204

Actual: Class: Regulated Hazardous Materials Facilities

135 ft. Close Date: 09/23/2004 Tanks: Not reported Last Inspection Dt:11/25/2003

ACEPD Number: 0480

Exempt Facilities - No Hazardous Materials Stored Onsite Or Development Review Projects Class:

Close Date: Not reported Tanks: Not reported Last Inspection Dt2/21/1989

LUST:

Region: STATE Datum: 8518104 2nd Facility Addr: Not reported Northeast District District:

Facility Status: **CLOSED**

C - Fuel user/Non-retail -Facility Type: Operator: **EARL CAUTHEN** Facility Phone: (352) 372-4844 Name Update: 06-07-2001 Address Update: 01-16-1996

Lat/Long (dms): 29 38 37.7491 / 82 19 17.7047

Feature: Not reported AGPS. Method: Datum: 0 Section: 004 Township: 010 020 Range:

Score When Ranked: 5

Score Effective Date: 12-01-1999 Score When Ranked: 5

Facility Cleanup Rank: 14410 Related Party ID: 12910

Related Party Role: ACCOUNT OWNER

Related Party Begin: 07-18-2002

Related Party: LEWIS OIL CO INC Related Party Addr: PO BOX 1282

Direction
Distance
Distance (ft.)

Distance (ft.)

Elevation Site

EDR ID Number

EPA ID Number

RINKER MATERIALS-GAINESVILLE PLT (Continued)

U001545857

Related Party Addr 2: ATTN: WENDA LEWIS
Related Party City, St, Zip: GAINESVILLE, FL 32602 7041

Related Prty Contact: WENDA LEWIS
Related Party Phone: (352) 376-3293 225

RP Bad Address: No
District: NED
Facility ID: 8518104
Discharge Date: 12-08-1995
Pct Discharge Combined With: Not reported

Cleanup Required: R - CLEANUP REQUIRED

Discharge Cleanup Status: SRCR - SRCR COMPLETE

Disch Cleanup Status Dt: 04-06-2005 Cleanup Work Status: COMPLETED

Information Source: D - DISCHARGE NOTIFICATION

Other Source Description: Not reported

Eligibility Indicator: E

Site Manager: RAMSEY_T Site Mgr End Date: 04-06-2005

Tank Office: PCLP1 - Alachua County

Score When Ranked: 5

Score Effective Date: 12-01-1999
Facility Cleanup Rank: 14410
District: NED
Facility ID: 8518104
Discharge Date: 12-08-1995
Pct Discharge Combined With: Not reported

Cleanup Required: R - CLEANUP REQUIRED
Discharge Cleanup Status: SRCR - SRCR COMPLETE

Disch Cleanup Status Dt: 04-06-2005 Cleanup Work Status: 04-06-2005

Information Source: D - DISCHARGE NOTIFICATION

Other Source Description: Not reported Application Received Dt: 01-11-1996

Cleanup Program: P - PETROLEUM LIABILITY AND RESTORATION INSURANCE PROGRAM

Eligibility Status: E - ELIGIBLE
Elig Status Date: 01-17-1996
Letter Of Intent Dt: 01-11-1996
Elig Letter Sent: 01-17-1996
Redetermined: No
Inspection Date: 12-08-1995

Site Manager: RAMSEY_T
Site Mgr End Date: 04-06-2005

Tank Office: PCLP1 - Alachua County

Score When Ranked: 5

Score Effective Date: 12-01-1999 Facility Cleanup Rank: 14410 Deductible Amount: \$10,000.00 Deductible Paid To Date: \$0.00 Co-Pay Amount: \$0.00 Co-Pay Paid To Date: \$0.00 Cap Amount: \$300,000.00 District: NED Facility ID: 8518104 Discharge Date: 12-08-1995 Pct Discharge Combined With: Not reported

Cleanup Required: R - CLEANUP REQUIRED
Discharge Cleanup Status: SRCR - SRCR COMPLETE

Direction
Distance
Distance (ft.)

Distance (ft.)

Elevation Site

EDR ID Number

EPA ID Number

RINKER MATERIALS-GAINESVILLE PLT (Continued)

Disch Cleanup Status Dt: 04-06-2005 Cleanup Work Status: COMPLETED

Information Source: D - DISCHARGE NOTIFICATION

Other Source Description: Not reported Elig Indicator: E - ELIGIBLE Site Manager: RAMSEY_T Site Mgr End Date: 04-06-2005

Tank Office: PCLP1 - Alachua County

Score When Ranked: 5

Score Effective Date: 12-01-1999
Facility Cleanup Rank: 14410
Contaminated Drinking Wells: 0
Contaminated Monitoring Well: No
Contaminated Soil: Yes
Contaminated Surface Water: No
Contaminated Ground Water: No

Pollutant: D - VEHICULAR DIESEL

Pollutant Other Description: Not reported Sallons Discharged: Not reported District: NED Facility ID: 8518104 Facility Status: CLOSED

Facility Type: C - Fuel user/Non-retail - Fuel user/Non-retail

Score When Ranked:

Discharge Date: 12-08-1995
Pct Discharge Combined With: Not reported

Cleanup Required: R - CLEANUP REQUIRED
Discharge Cleanup Status: SRCR - SRCR COMPLETE

Disch Cleanup Status Dt: 04-06-2005 Cleanup Work Status: COMPLETED

Eligibility Indicator:

Site Manager: RAMSEY_T Site Mgr End Date: 04-06-2005

Tank Office: PCLP1 - Alachua County

SR Task ID: Not reported

SR Cleanup Responsible: - SR Funding Elig Type: -

SR Actual Cost: Not reported SR Actual Completion Date: Not reported SR Payment Date: Not reported Not reported SR Oral Date: SR Written Date: Not reported Soil Removal: Not reported Free Product Removal: Not reported Not reported Soil Tonnage Removed: Soil Treatment: Not reported Other Treatment: Not reported SR Alt Procedure Recieved: Not reported SR Alt Procedure Status: Not reported SR Alt Procedure Status Date: Not reported SR Alt Procedure Comments: Not reported SA ID: 75783

SA Cleanup Responsible: -SA Funding Elig Type: -

SA Actual Cost:
SA Actual Completion Date:
Not reported
Not reported
Not reported
Not reported

U001545857

MAP FINDINGS Map ID

Direction Distance Distance (ft.)

EDR ID Number Elevation Site Database(s) **EPA ID Number**

RINKER MATERIALS-GAINESVILLE PLT (Continued)

U001545857

RAP Task ID: Not reported

RAP Cleanup Responsible ID: RAP Funding Elig Type:

Ra Years to Complete:

RAP Actual Cost: Not reported **RAP Actual Completion Date:** Not reported **RAP Payment Date:** Not reported RAP Last Order Approved: Not reported 76430 RA Task ID: RA Cleanup Responsible: RA Funding Elig Type: 0

RA Actual Cost: Not reported

SRCR - SITE REHABILITATION COMPLETION REPORT SRC Action Type:

SRC Submit Date: 01-26-2005 SRC Review Date: 03-03-2005 SRC Completion Status: A - APPROVED SRC Completion Status Dt: 04-06-2005 SRC Issue Date: 04-06-2005 SRC Comment: Not reported

UST:

Facility ID: 8518104 Facility Phone: (352) 372-4844 Facility Status: CLOSED

Facility Type: Fuel User / Non-retail Type Description: Fuel user/Non-retail

DEP Contrctr Own: No

Lat/Long (dms): 29 39 59 / 82 19 37

Positioning Method: **AGPS**

Owner:

Owner Id: 12910

LEWIS OIL CO INC Owner Name: Owner Address: PO BOX 1282

Owner Address 2: ATTN: WENDA LEWIS Owner City,St,Zip: GAINESVILLE, FL 32602

Owner Contact: WENDA LEWIS Owner Phone: (352) 376-3293

Tank Id: Vessel Indicator: TANK Gallons: 2000

UNDERGROUND Tank Location: Vehicular diesel Substance: Content Description: Vehicular Diesel Install Date: 01-MAY-1977 Status: Removed Status Date: 01-NOV-2003

Construction:

Construction Category: Not reported Construction Description: Not reported

Monitoring:

Petro Monitoring Category: Not reported Monitoring Description: Not reported

MAP FINDINGS Map ID

Direction Distance Distance (ft.)

EDR ID Number Elevation Site Database(s) **EPA ID Number**

RINKER MATERIALS-GAINESVILLE PLT (Continued)

U001545857

Piping:

Piping Category: Not reported Piping Description: Not reported

Tank Id: 2 Vessel Indicator: TANK Gallons: 3000

Tank Location: UNDERGROUND Substance: Vehicular diesel Content Description: Vehicular Diesel 01-MAY-1977 Install Date: Removed Status: 01-NOV-2003 Status Date:

Construction:

Construction Category: Not reported Construction Description: Not reported

Monitoring:

Petro Monitoring Category: Not reported Monitoring Description: Not reported

Piping:

Piping Category: Not reported Piping Description: Not reported

AST:

Facility Phone: Not reported Facility Status: **CLOSED**

Facility Type: Fuel User / Non-retail Type Description: Fuel user/Non-retail

DEP Contrctr Own: No

Lat/Long (dms): Not reported Positioning Method: Not reported

Owner:

18820 Owner Id:

Owner Name: **ROZIERS OIL CO** Owner Address: PO BOX 1037 Owner Address 2: Not reported

Owner City, St, Zip: PALATKA, FL 32178 Owner Contact: W W ROBERTS Owner Phone: (904) 325-2064

Tank Id: Gallons: 275

ABOVEGROUND Tank Location: Substance: Vehicular diesel Content Description: Vehicular Diesel Install Date: Not reported Status: Removed Status Date: 31-JUL-1988

Direction
Distance
Distance (ft.)

Distance (ft.)

Elevation Site

EDR ID Number

EPA ID Number

EPA ID Number

RINKER MATERIALS-GAINESVILLE PLT (Continued)

U001545857

1000821495

FLD984244657

FINDS

Construction:

Construction Category: Not reported Construction Description: Not reported

Monitoring:

Petro Monitoring Category: Not reported Monitoring Description: Not reported

Piping:

Piping Category: Not reported Piping Description: Not reported

E27 AHRENS Z CAR SPECIALIST INC RCRA-SQG

West 604 SE 2ND ST

1/4-1/2 GAINESVILLE, FL 32601

1493 ft.

Site 4 of 6 in cluster E

Relative: Lower RCRAInfo:

Owner: DONALD AHRENS, OWNER

Actual: (904) 378-5710 **147 ft.** EPA ID: FLD984244657

Contact: DONALD AHRENS

(904) 378-5710

Classification: Small Quantity Generator

TSDF Activities: Not reported

Violation Status: No violations found

FINDS:

Other Pertinent Environmental Activity Identified at Site

RCRAInfo is a national information system that supports the Resource Conservation and Recovery Act (RCRA) program through the tracking of events and activities related to facilities that generate, transport, and treat, store, or dispose of hazardous waste. RCRAInfo allows RCRA program staff to track the notification, permit, compliance, and

corrective action activities required under RCRA.

E28 CONTINENTAL IMPORTS ALACHUA CO. FL U000133603
West 604 SE 2ND ST LUST N/A

1/4-1/2 GAINESVILLE, FL 32601

1493 ft.

Site 5 of 6 in cluster E

Relative: Lower ALACHUA CO. FL:

ACEPD Number: 0579-10

Actual: Class: Regulated Hazardous Materials Facilities

147 ft. Close Date: Not reported

Tanks: 2

TC1975568.1s Page 47

UST

Direction
Distance
Distance (ft.)

Distance (ft.)

Elevation Site

EDR ID Number

EPA ID Number

CONTINENTAL IMPORTS (Continued)

U000133603

Last Inspection Dt:5/25/2005

LUST:

Region: STATE
Datum: 8944398
2nd Facility Addr: Not reported
District: Northeast District

Facility Status: CLOSED

Facility Type: C - Fuel user/Non-retail Operator: BROTHERTON STEVE
Facility Phone: (904) 373-6629

Facility Phone: (904) 373-662 Name Update: Not reported Address Update: Not reported

Lat/Long (dms): 29 38 46.7956 / 82 19 23.7353

Feature: Not reported
Method: UNVR
Datum: 0
Section: 005
Township: 10S
Range: 20E

Score When Ranked: 56
Score Effective Date: 11-04-1997
Score When Ranked: Not reported
Facility Cleanup Rank: Not reported
Related Party ID: 18181

Related Party Role: ACCOUNT OWNER

Related Party Begin: 07-20-1989

Related Party: RHOADS, ALAN & DEBBIE Related Party Addr: 7138 PAR CIRCLE S #11

Related Party Addr 2: Not reported

Related Party City, St, Zip: ALACHUA, FL 32615 9493
Related Prty Contact: ALAN & DEBBIE RHOADS

Related Party Phone: (904) 371-5708

RP Bad Address:

District:

NED

Facility ID:

B944398

Discharge Date:

Pct Discharge Combined With:

Not reported

Cleanup Required: R - CLEANUP REQUIRED

Discharge Cleanup Status: NFA - NFA COMPLETE

Disch Cleanup Status Dt: 03-24-1992
Cleanup Work Status: COMPLETED
Information Source: E - EDI
Other Source Description: Not reported

Eligibility Indicator:

Site Manager: Not reported Site Mgr End Date: Not reported

Tank Office: Score When Ranked: 56

Score Effective Date: 11-04-1997
Facility Cleanup Rank: Not reported
District: NED
Facility ID: 8944398
Discharge Date: 12-30-1988
Pct Discharge Combined With: Not reported

Cleanup Required: R - CLEANUP REQUIRED Discharge Cleanup Status: NFA - NFA COMPLETE

Direction
Distance
Distance (ft.)

Distance (ft.)

Elevation Site

EDR ID Number

Database(s)

EPA ID Number

CONTINENTAL IMPORTS (Continued)

U000133603

Disch Cleanup Status Dt: 03-24-1992
Cleanup Work Status: COMPLETED
Information Source: E - EDI
Other Source Description: Not reported
Application Received Dt: 01-03-1989

Cleanup Program: E - EARLY DETECTION INCENTIVE

Eligibility Status: E - ELIGIBLE
Elig Status Date: 09-29-1989
Letter Of Intent Dt: Not reported
Elig Letter Sent: 09-29-1989
Redetermined: No

Inspection Date: 05-09-1989
Site Manager: Not reported
Site Mgr End Date: Not reported

Tank Office: Score When Ranked: 56

11-04-1997 Score Effective Date: Facility Cleanup Rank: Not reported Deductible Amount: Not reported Deductible Paid To Date: \$0.00 Co-Pay Amount: Not reported Co-Pay Paid To Date: \$0.00 Not reported Cap Amount: District: **NED** Facility ID: 8944398 Discharge Date: 12-30-1988 Pct Discharge Combined With: Not reported

Cleanup Required: R - CLEANUP REQUIRED Discharge Cleanup Status: NFA - NFA COMPLETE

Disch Cleanup Status Dt: 03-24-1992
Cleanup Work Status: COMPLETED
Information Source: E - EDI
Other Source Description: Not reported
Elig Indicator: E - ELIGIBLE
Site Manager: Not reported
Site Mgr End Date: Not reported

Tank Office: Score When Ranked: 56

Score Effective Date: 11-04-1997
Facility Cleanup Rank: Not reported

Contaminated Drinking Wells: 0
Contaminated Monitoring Well: No
Contaminated Soil: Yes
Contaminated Surface Water: No
Contaminated Ground Water: No

Pollutant: Z - OTHER NON REGULATED

Pollutant Other Description: Not reported Gallons Discharged: Not reported District: NED Facility ID: 8944398 Facility Status: CLOSED

Facility Type: C - Fuel user/Non-retail - Fuel user/Non-retail

Score When Ranked: 56
Discharge Date: 12-30-1988
Pct Discharge Combined With: Not reported

Cleanup Required: R - CLEANUP REQUIRED Discharge Cleanup Status: NFA - NFA COMPLETE

Direction
Distance
Distance (ft.)

Distance (ft.)

Elevation Site

EDR ID Number

Database(s)

EPA ID Number

CONTINENTAL IMPORTS (Continued)

Disch Cleanup Status Dt: 03-24-1992 Cleanup Work Status: COMPLETED

Eligibility Indicator:

Site Manager: Not reported Site Mgr End Date: Not reported

Tank Office: -SR Task ID: 8030

SR Cleanup Responsible: LP - LOCAL PROGRAM

SR Funding Elig Type: -

SR Actual Cost:

SR Actual Completion Date:

SR Payment Date:

SR Oral Date:

SR Written Date:

Not reported

Not reported

Not reported

Not reported

Not reported

Not reported

Yes

Free Product Removal: Not reported

Soil Tonnage Removed: 471

Soil Treatment: Not reported
Other Treatment: Not reported
SR Alt Procedure Recieved: Not reported
SR Alt Procedure Status: Not reported
SR Alt Procedure Status Date: Not reported
SR Alt Procedure Comments: Not reported

SA ID: 8031

SA Cleanup Responsible: LP - LOCAL PROGRAM

SA Funding Elig Type:

SA Actual Cost:
SA Actual Completion Date:
SA Payment Date:
RAP Task ID:
Not reported
Not reported
8032

RAP Cleanup Responsible ID: LP - LOCAL PROGRAM

RAP Funding Elig Type: -

RAP Actual Cost:

RAP Actual Completion Date:

RAP Payment Date:

RAP Last Order Approved:

Not reported

Not reported

Not reported

RA Task ID: 8033

RA Cleanup Responsible: LP - LOCAL PROGRAM

RA Funding Elig Type:

Ra Years to Complete: Not reported RA Actual Cost: Not reported

SRC Action Type: NFA - NO FURTHER ACTION

SRC Submit Date: 05-30-1991
SRC Review Date: 06-11-1991
SRC Completion Status: A - APPROVED
SRC Completion Status Dt: 03-24-1992
SRC Issue Date: 03-24-1992
SRC Comment: Not reported

UST:

Facility ID: 8944398
Facility Phone: (904) 373-6629
Facility Status: CLOSED

Facility Type: Fuel User / Non-retail Type Description: Fuel user/Non-retail

DEP Contrctr Own: No

Lat/Long (dms): 29 38 49 / 82 19 25

U000133603

Direction
Distance
Distance (ft.)

Distance (ft.)

Elevation Site

EDR ID Number

Database(s)

EPA ID Number

CONTINENTAL IMPORTS (Continued)

U000133603

Positioning Method: UNVR

Owner:

Owner Id: 18181

Owner Name: RHOADS, ALAN & DEBBIE Owner Address: 7138 PAR CIRCLE S #11

Owner Address 2: Not reported

Owner City,St,Zip: ALACHUA, FL 32615 Owner Contact: ALAN & DEBBIE RHOADS

Owner Phone: (904) 371-5708

Tank ld: 1
Vessel Indicator: TANK
Gallons: 3000

Tank Location: UNDERGROUND
Substance: Waste oil
Content Description: Waste Oil
Install Date: Not reported
Status: Removed
Status Date: 31-OCT-1989

Construction:

Construction Category: Not reported Construction Description: Not reported

Monitoring:

Petro Monitoring Category: Not reported Monitoring Description: Not reported

Piping:

Piping Category: Not reported Piping Description: Not reported

Tank Id: 2 Vessel Indicator: TANK Gallons: 3000

Tank Location: UNDERGROUND
Substance: Waste oil
Content Description: Waste Oil
Install Date: Not reported
Status: Removed
Status Date: 31-OCT-1989

Construction:

Construction Category: Not reported Construction Description: Not reported

Monitoring:

Petro Monitoring Category: Not reported Monitoring Description: Not reported

Piping:

Piping Category: Not reported Piping Description: Not reported

Direction
Distance
Distance (ft.)

Distance (ft.)

Elevation Site

EDR ID Number

EPA ID Number

CONTINENTAL IMPORTS (Continued)

U000133603

Tank Id: 3
Vessel Indicator: TANK
Gallons: 3000

Tank Location: UNDERGROUND
Substance: Waste oil
Content Description: Waste Oil
Install Date: Not reported
Status: Removed
Status Date: 31-OCT-1989

Construction:

Construction Category: Not reported Construction Description: Not reported

Monitoring:

Petro Monitoring Category: Not reported Monitoring Description: Not reported

Piping:

Piping Category: Not reported Piping Description: Not reported

Tank Id: 4
Vessel Indicator: TANK
Gallons: 3000

Tank Location: UNDERGROUND
Substance: Waste oil
Content Description: Waste Oil
Install Date: Not reported
Status: Removed
Status Date: Not reported

Construction:

Construction Category: Not reported Construction Description: Not reported

Monitoring:

Petro Monitoring Category: Not reported Monitoring Description: Not reported

Piping:

Piping Category: Not reported Piping Description: Not reported

E29 ANGLIN CONSTRUCTION COMPANY West 622 SE 2ND ST ALACHUA CO. FL \$101880982

N/A

1/4-1/2 GAINESVILLE, FL 32601

1500 ft. Relative:

Site 6 of 6 in cluster E

Lower ALACHUA CO. FL:

ACEPD Number: 1761

Actual: Class: Exempt Facilities - No Hazardous Materials Stored Onsite Or Development Review Projects

147 ft. Close Date: 09/30/1998
Tanks: Not reported

Direction Distance Distance (ft.)

Distance (ft.)

Elevation Site

EDR ID Number

EPA ID Number

ANGLIN CONSTRUCTION COMPANY (Continued)

S101880982

Last Inspection Dt:12/2/1998

I30 POOLE ROOFING & SHEET METAL ALACHUA CO. FL U001545856

 WSW
 710 SE 2ND ST
 LUST
 N/A

 1/4-1/2
 GAINESVILLE, FL 32601
 UST

1543 ft. VCP

Site 1 of 3 in cluster I

Relative: Lower ALACHUA CO. FL:

ACEPD Number: 0203-00

Actual: Class: Exempt Facilities - No Hazardous Materials Stored Onsite Or Development Review Projects

143 ft. Close Date: 09/30/1992 Tanks: Not reported

ACEPD Number: 0203-10

Last Inspection Dt:10/18/1991

Class: Regulated Hazardous Materials Facilities

Close Date: Not reported Tanks: Not reported Last Inspection Dt.11/15/2005

LUST:

Region: STATE
Datum: 8518101
2nd Facility Addr: Not reported
District: Northeast District
Facility Status: CLOSED

Facility Type: C - Fuel user/Non-retail Operator: POOLE, ROY S
Facility Phone: (904) 378-2341
Name Update: Not reported
Address Update: Not reported

Lat/Long (dms): 29 40 41.0539 / 82 20 5.3878

Feature: Not reported
Method: UNVR
Datum: 0
Section: 5
Township: 10S
Range: 20E

Score When Ranked: 41

Score Effective Date: 03-08-2007
Score When Ranked: 79
Facility Cleanup Rank: 445
Related Party ID: 17268

Related Party Role: ACCOUNT OWNER
Related Party Begin: 05-20-1994
Related Party: POOLE ROOFING CO
Related Party Addr: 710 SE 2ND ST

Related Party Addr: 710 SE 2ND ST Related Party Addr 2: Not reported

Related Party City,St,Zip: GAINESVILLE, FL 32601 7015

Related Prty Contact: ROY S. POOLE Related Party Phone: (904) 378-2341

RP Bad Address: No

Facscore:

Highest current score: 41
Score Effective Date: 3/8/2007
Discharge Score Effective: 3/8/2007

Direction
Distance
Distance (ft.)

Distance (ft.)

Elevation Site

EDR ID Number

EPA ID Number

POOLE ROOFING & SHEET METAL (Continued)

U001545856

 Lat dd:
 29

 Lat mm:
 40

 Lat ss:
 41.0539

 Long dd:
 82

 Long mm:
 20

 Long ss:
 5.3878

 Facility Status:
 CLOSED

Facility Type: C - Fuel user/Non-retail

Facility Cleanup Status: ONGO Srp Stcm Related Party Id: 17268

Fprtc FacParty Related Type Id: ACCOUNT OWNER
Contact: ROY S. POOLE
Contact Company: POOLE ROOFING CO
Contact Address: 710 SE 2ND ST
Contact City: GAINESVILLE

 Contact Stat:
 FL

 Contact Zip:
 32601

 Phone:
 9043782341

Bad Address Ind: N

District: NED
Facility ID: 8518101
Discharge Date: 08-30-1988
Pct Discharge Combined With: Not reported

Cleanup Required: R - CLEANUP REQUIRED

Discharge Cleanup Status: RA - RA ONGOING

Disch Cleanup Status Dt: 02-07-2002

Cleanup Work Status: ACTIVE

Information Source: E - EDI
Other Source Description: Not reported

Eligibility Indicator: E

Site Manager: KUCHIBHOTL_P Site Mgr End Date: Not reported

Tank Office: PCLP1 - Alachua County

Score When Ranked: 41
Score Effective Date: 03-08-2007
Facility Cleanup Rank: 445
District: NED
Facility ID: 8518101
Discharge Date: 08-30-1988
Pct Discharge Combined With: Not reported

Cleanup Required: R - CLEANUP REQUIRED Discharge Cleanup Status: RA - RA ONGOING

Disch Cleanup Status Dt: 02-07-2002
Cleanup Work Status: ACTIVE
Information Source: E - EDI
Other Source Description: Not reported
Application Received Dt: 11-02-1988

Cleanup Program: E - EARLY DETECTION INCENTIVE

Eligibility Status: E - ELIGIBLE
Elig Status Date: 01-25-1990
Letter Of Intent Dt: 03-13-1989
Elig Letter Sent: 01-25-1990
Redetermined: No

Inspection Date: 12-19-1988
Site Manager: KUCHIBHOTL_P
Site Mgr End Date: Not reported

Direction
Distance
Distance (ft.)

Distance (ft.)

Elevation Site

EDR ID Number

EPA ID Number

POOLE ROOFING & SHEET METAL (Continued)

Tank Office: PCLP1 - Alachua County

Score When Ranked: 41

Score Effective Date: 03-08-2007 Facility Cleanup Rank: 445 Deductible Amount: Not reported Deductible Paid To Date: \$0.00 Co-Pay Amount: Not reported Co-Pay Paid To Date: \$0.00 Cap Amount: Not reported District: NED Facility ID: 8518101 Discharge Date: 08-30-1988 Pct Discharge Combined With: Not reported

Cleanup Required: R - CLEANUP REQUIRED Discharge Cleanup Status: RA - RA ONGOING

Disch Cleanup Status Dt: 02-07-2002
Cleanup Work Status: ACTIVE
Information Source: E - EDI
Other Source Description: Not reported
Elig Indicator: E - ELIGIBLE
Site Manager: KUCHIBHOTL_P
Site Mgr End Date: Not reported

Tank Office: PCLP1 - Alachua County

Score When Ranked: 41
Score Effective Date: 03-08-2007
Facility Cleanup Rank: 445
Contaminated Drinking Wells: 0
Contaminated Monitoring Well: Yes
Contaminated Soil: Yes
Contaminated Surface Water: No

Pollutant: M - FUEL OIL - ONSITE HEAT

Yes

Pollutant Other Description:

Gallons Discharged:

District:

Facility ID:

Not reported
Not reported
NED
8518101
Facility Status:

CLOSED

Facility Type: C - Fuel user/Non-retail - Fuel user/Non-retail

Score When Ranked: 41

Contaminated Ground Water:

Discharge Date: 08-30-1988
Pct Discharge Combined With: Not reported

Cleanup Required: R - CLEANUP REQUIRED
Discharge Cleanup Status: RA - RA ONGOING
Disch Cleanup Status Dt: 02-07-2002

Disch Cleanup Status Dt: 02-07-200
Cleanup Work Status: ACTIVE
Eligibility Indicator: E

Site Manager: KUCHIBHOTL_P Site Mgr End Date: Not reported

Tank Office: PCLP1 - Alachua County

SR Task ID: 8536

SR Cleanup Responsible: RP - RESPONSIBLE PARTY

SR Funding Elig Type:

SR Actual Cost: \$17,847.00
SR Actual Completion Date: 04-24-1990
SR Payment Date: 04-24-1990
SR Oral Date: Not reported
SR Written Date: Not reported

U001545856

Direction
Distance
Distance (ft.)

Distance (ft.)

Elevation Site

EDR ID Number

Database(s)

EPA ID Number

POOLE ROOFING & SHEET METAL (Continued)

U001545856

Soil Removal: Not reported

Free Product Removal: Yes

Soil Tonnage Removed:
Soil Treatment:
Other Treatment:
SR Alt Procedure Recieved:
SR Alt Procedure Status:
SR Alt Procedure Status:
SR Alt Procedure Status Date:
SR Alt Procedure Comments:
SA ID:

Not reported
Not reported
Not reported
Not reported
S77

SA Cleanup Responsible: - SA Funding Elig Type: -

SA Actual Cost:
SA Actual Completion Date:
SA Payment Date:
RAP Task ID:
RAP Cleanup Responsible ID:

Not reported
Not reported
8538

RAP Cleanup Responsible ID:

RAP Cleanup Responsible ID: -RAP Funding Elig Type: -

Ra Years to Complete: Not reported RA Actual Cost: Not reported

SRC Action Type: -

SRC Submit Date: Not reported SRC Review Date: Not reported

SRC Completion Status:

SRC Completion Status Dt: Not reported SRC Issue Date: Not reported SRC Comment: Not reported Not reported

UST:

Facility ID: 8518101 Facility Phone: (904) 378-2341 Facility Status: CLOSED

Facility Type: Fuel User / Non-retail Type Description: Fuel user/Non-retail

DEP Contrctr Own: No

Lat/Long (dms): 29 40 30 / 82 20 18

Positioning Method: UNVR

Owner:

Owner Id: 17268

Owner Name: POOLE ROOFING CO
Owner Address: 710 SE 2ND ST
Owner Address 2: Not reported

Owner City, St, Zip: GAINESVILLE, FL 32601

Owner Contact: ROY S. POOLE Owner Phone: (904) 378-2341

Tank Id: 1
Vessel Indicator: TANK

Direction
Distance
Distance (ft.)

Distance (ft.)

Elevation Site

EDR ID Number

EPA ID Number

POOLE ROOFING & SHEET METAL (Continued)

Gallons: 1000

Tank Location: UNDERGROUND
Substance: Unleaded gas
Content Description: Unleaded Gas
Install Date: Not reported
Status: Removed
Status Date: 31-AUG-1991

Construction:

Construction Category: Not reported Construction Description: Not reported

Monitoring:

Petro Monitoring Category: Not reported Monitoring Description: Not reported

Piping:

Piping Category: Not reported Piping Description: Not reported

Tank ld: 2 Vessel Indicator: TANK Gallons: 550

Tank Location: UNDERGROUND
Substance: Leaded gas
Content Description: Leaded Gas
Install Date: Not reported
Status: Removed
Status Date: 30-JUN-1990

Construction:

Construction Category: Not reported Construction Description: Not reported

Monitoring:

Petro Monitoring Category: Not reported Monitoring Description: Not reported

Piping:

Piping Category: Not reported Piping Description: Not reported

VCP:

System: COMET Facility Id: 69589
Activity Code: COE Comet Project Id: 68026
Comet Site Id: 69589

Lat/Long (dms): 29 38 43.4662000 / 82 19 24.6438999

Method: DMAP
Status: OPEN
District: NED
Open Date: 4/8/1994
Datum: HARN

U001545856

Direction
Distance
Distance (ft.)

Distance (ft.)

Elevation Site

EDR ID Number

EPA ID Number

EPA ID Number

POOLE ROOFING & SHEET METAL (Continued)

U001545856

CERCLIS 1000314038

FINDS FLD981931967

Object of Interest: CAP_RAP SITE

Proximity: CENTR

Accuracy: 11 meters to 20 meters

Verification StatusREVIEWED
Close Date: Not reported

System: COMET Facility Id: 69589

Activity Code: Voluntary Cleanup Agreement Executed

Comet Project Id: 68026 Comet Site Id: 69589

Lat/Long (dms): 29 38 43.4662000 / 82 19 24.6438999

Method: DMAP
Status: OPEN
District: NED
Open Date: 4/8/1994
Datum: HARN

Object of Interest: CAP_RAP SITE

Proximity: CENTR

Accuracy: 11 meters to 20 meters

Verification StatusREVIEWED Close Date: Not reported

131 GAINESVILLE GASIFICATION PLANT

WSW 710 SE. 2ND STREET 1/4-1/2 GAINESVILLE, FL 32602

1543 ft.

Site 2 of 3 in cluster I

Relative: Lower CERCLIS:

Site ID:

Actual: Federal Facility: Not a Federal Facility

143 ft. NPL Status: Not on the NPL

Non NPL Status: Other Cleanup Activity: State-Lead Cleanup

0404730

CERCLIS Site Contact Name(s):

Contact Name: Wes Hardegree Contact Tel: (404) 562-8938

Contact Title: Remedial Project Manager (RPM)

CERCLIS Site Alias Name(s):

Alias Name: GAINESVILLE GASIFICATION PLANT

Alias Address: Not reported

ALACHUA, FL

Site Description: THE SITE WAS PREVIOUSLY OCCUPIED BY A COAL GASIFICATION.THE SITE WAS PREVIOUSLY

OCCUPIED BY A COAL GASIFICATION. State is currently handling site as a special case that occurred prior to the FDEP/EPA MOA regarding Brownfield sites. Mindy

M. Gardner 8/29/00

CERCLIS Assessment History:

Action: DISCOVERY
Date Started: Not reported
Date Completed: 11/06/1987
Priority Level: Not reported

Action: PRELIMINARY ASSESSMENT

Date Started: 02/04/1988

MAP FINDINGS Map ID

Direction Distance Distance (ft.)

EDR ID Number Elevation Site Database(s) **EPA ID Number**

GAINESVILLE GASIFICATION PLANT (Continued)

1000314038

Date Completed: 11/09/1988 Priority Level: Low

SITE INSPECTION Action: Date Started: Not reported 04/30/1990 Date Completed: Priority Level: Low

EXPANDED SITE INSPECTION Action:

Date Started: 03/27/1997 Date Completed: 12/22/1999 Priority Level: Low

FINDS:

Other Pertinent Environmental Activity Identified at Site

CERCLIS (Comprehensive Environmental Response, Compensation, and Liability Information System) is the Superfund database that is used to support management in all phases of the Superfund program. The system contains information on all aspects of hazardous waste sites, including an inventory of sites, planned and actual site activities, and financial information.

32 **FERBER & OSTEEN ROOFING & SHEET METAL** South 710 SE 9TH PL

ALACHUA CO. FL U001340328 LUST N/A **UST**

1555 ft. ALACHUA CO. FL: Relative: ACEPD Number: 0375

1/4-1/2

Lower

Regulated Hazardous Materials Facilities Class:

Actual: Close Date: Not reported 125 ft. Tanks: Not reported Last Inspection Dt3/28/2006

GAINESVILLE, FL 32601

ACEPD Number: 7464

Class: Exempt Facilities - No Hazardous Materials Stored Onsite Or Development Review Projects

Close Date: Not reported Not reported Tanks: Last Inspection DtNot reported

LUST:

STATE Region: Datum: 8732042 2nd Facility Addr: Not reported District: Northeast District

CLOSED Facility Status:

Facility Type: C - Fuel user/Non-retail -

Operator: FERBER & OSTEEN ROOFING & SHEET

Facility Phone: Not reported Name Update: Not reported Address Update: Not reported

Lat/Long (dms): 29 38 35.0047 / 82 19 2.952

Direction Distance Distance (ft.)

Distance (ft.)

Elevation Site

EDR ID Number

Database(s)

EPA ID Number

FERBER & OSTEEN ROOFING & SHEET METAL (Continued)

U001340328

Feature: Not reported Method: UNVR Datum: 0 Section: Not reported

Section: Not reported Township: Not reported Range: Not reported

Score When Ranked: Not reported Score Effective Date: Not reported Score When Ranked: Not reported Facility Cleanup Rank: Not reported Related Party ID: 6989

Related Party Role: ACCOUNT OWNER

Related Party Begin: 01-01-1987

Related Party: FERBER & OSTEEN ROOFING & SHEET

Related Party Addr: 710 SE 9TH PL Related Party Addr 2: Not reported

Related Party City,St,Zip: GAINESVILLE, FL 32601 8056
Related Prty Contact: JOHN FERBER & WESLEY OSTEEN

Related Party Phone: (904) 372-3666

RP Bad Address:

District:

Facility ID:

Discharge Date:

Pct Discharge Combined With:

No

No

NED

8732042

12-27-1988

Pct Discharge Combined With:

Not reported

Cleanup Required: N - NO CLEANUP REQUIRED

Discharge Cleanup Status: NREQ - CLEANUP NOT REQUIRED

Disch Cleanup Status Dt: 05-29-2001
Cleanup Work Status: COMPLETED
Information Source: E - EDI
Other Source Description: Not reported

Eligibility Indicator:

Site Manager: Not reported Site Mgr End Date: Not reported

Tank Office: -

Score When Ranked: Not reported Score Effective Date: Not reported Facility Cleanup Rank: Not reported District: Not reported Facility ID: Not reported Discharge Date: Not reported Pct Discharge Combined With: Not reported Cleanup Required: Not reported Discharge Cleanup Status: Not reported Disch Cleanup Status Dt: Not reported Cleanup Work Status: Not reported Information Source: Not reported Other Source Description: Not reported Application Received Dt: Not reported Cleanup Program: Not reported Eligibility Status: Not reported Eliq Status Date: Not reported Letter Of Intent Dt: Not reported Elig Letter Sent: Not reported Redetermined: Not reported Inspection Date: Not reported Site Manager: Not reported Site Mgr End Date: Not reported

Direction
Distance
Distance (ft.)

Distance (ft.)

Elevation Site

EDR ID Number

EPA ID Number

FERBER & OSTEEN ROOFING & SHEET METAL (Continued)

U001340328

Tank Office: Not reported Score When Ranked: Not reported Not reported Score Effective Date: Not reported Facility Cleanup Rank: Deductible Amount: Not reported Deductible Paid To Date: Not reported Co-Pay Amount: Not reported Co-Pay Paid To Date: Not reported Cap Amount: Not reported District: NED Facility ID: 8732042 Discharge Date: 12-27-1988 Pct Discharge Combined With: Not reported

Cleanup Required: N - NO CLEANUP REQUIRED
Discharge Cleanup Status: NREQ - CLEANUP NOT REQUIRED

Disch Cleanup Status Dt: 05-29-2001
Cleanup Work Status: COMPLETED
Information Source: E - EDI
Other Source Description: Not reported
Elig Indicator: I - INELIGIBLE
Site Manager: Not reported
Site Mgr End Date: Not reported
Tank Office: -

Score When Ranked: Not reported Score Effective Date: Not reported Facility Cleanup Rank: Not reported Contaminated Drinking Wells: Contaminated Monitoring Well: Not reported Contaminated Soil: Not reported Contaminated Surface Water: Not reported Contaminated Ground Water: Not reported

Pollutant: -

Pollutant Other Description: Not reported Sallons Discharged: Not reported District: NED Facility ID: 8732042 Facility Status: CLOSED

Facility Type: C - Fuel user/Non-retail - Fuel user/Non-retail

Score When Ranked: Not reported Discharge Date: 12-27-1988
Pct Discharge Combined With: Not reported

Cleanup Required: N - NO CLEANUP REQUIRED
Discharge Cleanup Status: NREQ - CLEANUP NOT REQUIRED

Disch Cleanup Status Dt: 05-29-2001 Cleanup Work Status: COMPLETED

Eligibility Indicator:

Site Manager: Not reported Site Mgr End Date: Not reported

Tank Office:

SR Task ID: 8272 SR Cleanup Responsible: ST - STATE

SR Funding Elig Type:

SR Actual Cost:

SR Actual Completion Date:

SR Payment Date:

SR Oral Date:

SR Written Date:

Not reported

Not reported

Not reported

Not reported

Not reported

Not reported

Direction
Distance
Distance (ft.)

Distance (ft.)

Elevation Site

EDR ID Number

Database(s)

EPA ID Number

FERBER & OSTEEN ROOFING & SHEET METAL (Continued)

U001340328

Soil Removal: Not reported Free Product Removal: Not reported Soil Tonnage Removed: Not reported Soil Treatment: Not reported Other Treatment: Not reported SR Alt Procedure Recieved: Not reported SR Alt Procedure Status: Not reported SR Alt Procedure Status Date: Not reported SR Alt Procedure Comments: Not reported SA ID: 8273 SA Cleanup Responsible: ST - STATE

CA Funding Flig Type:

SA Funding Elig Type: -

SA Actual Cost:
SA Actual Completion Date:
SA Payment Date:
RAP Task ID:
RAP Cleanup Responsible ID:
Not reported
8274
ST - STATE

RAP Funding Elig Type:

RAP Actual Cost:

RAP Actual Completion Date:

RAP Payment Date:

RAP Last Order Approved:

RATTS

RATE

RATE

RATE

Not reported

RATE

RAT

RA Cleanup Responsible: ST - STATE

RA Funding Elig Type:

Ra Years to Complete: Not reported RA Actual Cost: Not reported

SRC Action Type: -

SRC Submit Date: Not reported SRC Review Date: Not reported

SRC Completion Status:

SRC Completion Status Dt: Not reported SRC Issue Date: Not reported SRC Comment: Not reported

UST:

Facility ID: 8732042
Facility Phone: Not reported
Facility Status: CLOSED

Facility Type: Fuel User / Non-retail Type Description: Fuel user/Non-retail

DEP Contrctr Own: No

Lat/Long (dms): 29 37 31 / 82 19 5

Positioning Method: UNVR

Owner:

Owner Id: 6989

Owner Name: FERBER & OSTEEN ROOFING & SHEET

Owner Address: 710 SE 9TH PL
Owner Address 2: Not reported

Owner City,St,Zip: GAINESVILLE, FL 32601

Owner Contact: JOHN FERBER & WESLEY OSTEEN

Owner Phone: (904) 372-3666

Tank ld: 1 Vessel Indicator: TANK

MAP FINDINGS Map ID

Direction Distance Distance (ft.)

EDR ID Number Elevation Site Database(s) **EPA ID Number**

FERBER & OSTEEN ROOFING & SHEET METAL (Continued)

U001340328

Gallons: 4000

UNDERGROUND Tank Location: Leaded gas Substance: Content Description: Leaded Gas Install Date: Not reported Status: Removed Status Date: Not reported

Construction:

Construction Category: Not reported Construction Description: Not reported

Monitoring:

Petro Monitoring Category: Not reported Monitoring Description: Not reported

Piping:

Piping Category: Not reported Piping Description: Not reported

Tank Id: 2 Vessel Indicator: **TANK** Gallons: 888

UNDERGROUND Tank Location: Substance: Leaded gas Leaded Gas Content Description: Install Date: Not reported Status: Removed Status Date: Not reported

Construction:

Construction Category: Not reported Construction Description: Not reported

Monitoring:

Petro Monitoring Category: Not reported Monitoring Description: Not reported

Piping:

Piping Category: Not reported Piping Description: Not reported

H33 **ALCON CONSTRUCTION GARAGE & SHOP**

916 SE 4TH ST 1/4-1/2 **GAINESVILLE, FL 32601**

1582 ft.

SSW

Site 2 of 2 in cluster H

Relative: Lower

ALACHUA CO. FL:

ACEPD Number: 0641

Actual: Class: Regulated Hazardous Materials Facilities

135 ft. Close Date: Not reported

Tanks:

Last Inspection Dt3/28/2006

TC1975568.1s Page 63

S101884789

N/A

ALACHUA CO. FL

Direction Distance Distance (ft.)

EDR ID Number Elevation Site Database(s) **EPA ID Number**

J34 **ARLINGTON SQUARE APARTMENTS** ALACHUA CO. FL S101881034 NW

405 SE 2ND AVE N/A

GAINESVILLE, FL 32601 1/4-1/2

1591 ft.

Site 1 of 2 in cluster J

Relative: ALACHUA CO. FL: Higher ACEPD Number: 1977

Actual: Class: Exempt Facilities - No Hazardous Materials Stored Onsite Or Development Review Projects

162 ft. Close Date: Not reported Tanks: Not reported Last Inspection Dt:1/11/1996

K35 "A" HERITAGE FAMILY SERVICES, INC ALACHUA CO. FL S102995676

ENE 1010 SE 4TH AVE GAINESVILLE, FL 32601 1/4-1/2

1593 ft.

Site 1 of 2 in cluster K

Relative: ALACHUA CO. FL: Lower ACEPD Number: 0872

Actual: Class: Regulated Hazardous Materials Facilities

147 ft. Close Date: 12/31/1998

Tanks: Not reported Last Inspection Dt:12/31/1998

136 **GAINESVILLE GASIFICATION Manufactured Gas Plants** 1008407140

WSW 710 S.E. 2ND STREET GAINESVILLE, FL 32602 1/4-1/2

1638 ft.

Site 3 of 3 in cluster I

Relative: Manufactured Gas Plants:

Lower Alternate Name: POOLES ROOFING.

Actual:

144 ft.

ALACHUA CO. FL S105422459 L37 **GAINESVILLE WELDING SUPPLY**

SSW 933 SE 4TH ST N/A

1/4-1/2 GAINESVILLE, FL 32609

1711 ft.

Site 1 of 2 in cluster L

Relative: ALACHUA CO. FL: Lower

ACEPD Number: 1488

Exempt Facilities - No Hazardous Materials Stored Onsite Or Development Review Projects Actual: Class: 133 ft.

Close Date: Not reported Tanks: Not reported Last Inspection Dt:Not reported

N/A

N/A

MAP FINDINGS Map ID

Direction Distance Distance (ft.)

EDR ID Number Elevation Site Database(s) **EPA ID Number**

38 **CONTINENTAL IMPORTS** ALACHUA CO. FL S103913621 West **105 SE 6TH AVE**

N/A

1/4-1/2 GAINESVILLE, FL 32601

1721 ft.

ALACHUA CO. FL: Relative:

ACEPD Number: 0579-00 Lower

Exempt Facilities - No Hazardous Materials Stored Onsite Or Development Review Projects Class:

Actual: Close Date: 12/01/1989 148 ft. Tanks: Not reported Last Inspection Dt:10/3/1989

K39 **GAINESVILLE FOOD STORE** ALACHUA CO. FL U001340126

ENE 1030 SE 4TH AVE LUST N/A 1/4-1/2 GAINESVILLE, FL 32601 **UST**

1730 ft.

Site 2 of 2 in cluster K

Relative: Lower

ALACHUA CO. FL:

ACEPD Number: 0129-00

Actual: Class: Exempt Facilities - No Hazardous Materials Stored Onsite Or Development Review Projects

144 ft. 06/30/1994 Close Date: Tanks: Not reported Last Inspection Dt3/8/1993

ACEPD Number: 0129-01

Class: Exempt Facilities - No Hazardous Materials Stored Onsite Or Development Review Projects

Close Date: Not reported Tanks: Not reported Last Inspection DtNot reported

ACEPD Number: 0129-10

Class: Exempt Facilities - No Hazardous Materials Stored Onsite Or Development Review Projects

Close Date: Not reported Tanks: Not reported Last Inspection DtNot reported

LUST:

Region: STATE Datum: 8500227 2nd Facility Addr: Not reported Northeast District District:

Facility Status: **CLOSED**

Facility Type: A - Retail Station -Operator: GHOBADPOUR, FARID

Facility Phone: (904) 371-3359 Name Update: 05-20-1996 Address Update: Not reported

Lat/Long (dms): 29 38 54.5201 / 82 18 43.3537

Feature: Not reported Method: **UNVR** Datum: 004 Section: 010 Township: Range: 020

Score When Ranked: 10

Score Effective Date: 04-28-2005

Score When Ranked: 10 Facility Cleanup Rank: 8533

Direction
Distance
Distance (ft.)

Distance (ft.)

Elevation Site

EDR ID Number

EPA ID Number

GAINESVILLE FOOD STORE (Continued)

U001340126

Related Party ID: 37718

Related Party Role: ACCOUNT OWNER

Related Party Begin: 09-02-1994

Related Party: MOMENSAFAIE, FEREDOON

Related Party Addr: 1030 SE 4TH AVE Related Party Addr 2: Not reported

Related Party City, St, Zip: GAINESVILLE, FL 32601
Related Prty Contact: FEREDOON MOMENSAFAIE

Related Party Phone: Not reported

RP Bad Address: R

Facscore:

Highest current score: 10 Score Effective Date: 4/28/2005 Discharge Score Effective: 4/28/2005 Lat dd: 29 Lat mm: 38 54.5201 Lat ss: Long dd: 82 Long mm: 18 43.3537 Long ss: Facility Status: CLOSED Facility Type: A - Retail Station

Facility Cleanup Status: APPL Srp Stcm Related Party Id: 37718

Fprtc FacParty Related Type Id: ACCOUNT OWNER

Contact: FEREDOON MOMENSAFAIE
Contact Company: MOMENSAFAIE, FEREDOON

Contact Address: 1030 SE 4TH AVE Contact City: GAINESVILLE

Contact Stat: FL
Contact Zip: 32601
Phone: Not reported

Bad Address Ind: R

District: NED
Facility ID: 8500227
Discharge Date: 12-29-1986
Pct Discharge Combined With: Not reported

Cleanup Required: R - CLEANUP REQUIRED

Discharge Cleanup Status: PNTD - PARTIAL ELIGIBILITY - NO TASK LEVEL DATA

Disch Cleanup Status Dt: 10-09-2000
Cleanup Work Status: INACTIVE
Information Source: E - EDI
Other Source Description: Not reported

Eligibility Indicator: E

Site Manager: Not reported Site Mgr End Date: Not reported

Tank Office:

Score When Ranked:
Score Effective Date:

Facility Cleanup Rank:
District:
NED
Facility ID:
Pacility ID:
Pacility ID:
Pacility ID:
Pacility ID:
Pacility ID:
Pacility ID:
Not reported

Cleanup Required: R - CLEANUP REQUIRED

Discharge Cleanup Status: PNTD - PARTIAL ELIGIBILITY - NO TASK LEVEL DATA

Direction
Distance
Distance (ft.)

Distance (ft.)

Elevation Site

EDR ID Number

Database(s)

EPA ID Number

GAINESVILLE FOOD STORE (Continued)

U001340126

Disch Cleanup Status Dt: 10-09-2000
Cleanup Work Status: INACTIVE
Information Source: E - EDI
Other Source Description: Not reported
Application Received Dt: 01-30-1987

Cleanup Program: E - EARLY DETECTION INCENTIVE

Eligibility Status: P - PARTIAL
Elig Status Date: 05-01-1996
Letter Of Intent Dt: 07-24-1995
Elig Letter Sent: 05-01-1996
Redetermined: No
Inspection Date: 04-14-1987

Inspection Date: 04-14-1987
Site Manager: Not reported
Site Mgr End Date: Not reported
Tank Office: -

Score When Ranked: 10
Score Effective Date: 04-28-2005
Facility Cleanup Rank: 8533

Deductible Amount: Not reported Deductible Paid To Date: \$0.00 Co-Pay Amount: Not reported Co-Pay Paid To Date: \$0.00 Cap Amount: Not reported District: **NED** Facility ID: 8500227 Discharge Date: 12-29-1986 Pct Discharge Combined With: Not reported

Cleanup Required: R - CLEANUP REQUIRED

Discharge Cleanup Status: PNTD - PARTIAL ELIGIBILITY - NO TASK LEVEL DATA

Disch Cleanup Status Dt: 10-09-2000
Cleanup Work Status: INACTIVE
Information Source: E - EDI
Other Source Description: Not reported
Elig Indicator: E - ELIGIBLE
Site Manager: Not reported
Site Mgr End Date: Not reported

Tank Office:

Score When Ranked:

Score Effective Date:

Facility Cleanup Rank:

Contaminated Drinking Wells:

Contaminated Monitoring Well:

Contaminated Soil:

Contaminated Surface Water:

Contaminated Ground Water:

No

Pollutant: B - UNLEADED GAS

Pollutant Other Description: Not reported Gallons Discharged: Not reported District: NED Facility ID: 8500227 Facility Status: CLOSED

Facility Type: A - Retail Station - Retail Station

Score When Ranked: 10
Discharge Date: 12-29-1986
Pct Discharge Combined With: Not reported

Cleanup Required: R - CLEANUP REQUIRED

Discharge Cleanup Status: PNTD - PARTIAL ELIGIBILITY - NO TASK LEVEL DATA

MAP FINDINGS Map ID

Direction Distance Distance (ft.)

EDR ID Number Elevation Site Database(s) **EPA ID Number**

GAINESVILLE FOOD STORE (Continued)

Disch Cleanup Status Dt:

INACTIVE Cleanup Work Status: Eligibility Indicator: Ε

Site Manager: Not reported Site Mgr End Date: Not reported

Tank Office: SR Task ID: 8700

RP - RESPONSIBLE PARTY SR Cleanup Responsible:

10-09-2000

SR Funding Elig Type:

SR Actual Cost: Not reported SR Actual Completion Date: Not reported SR Payment Date: Not reported SR Oral Date: Not reported SR Written Date: Not reported Soil Removal: Not reported Free Product Removal: Not reported Not reported Soil Tonnage Removed: Soil Treatment: Not reported Other Treatment: Not reported SR Alt Procedure Recieved: Not reported SR Alt Procedure Status: Not reported SR Alt Procedure Status Date: Not reported SR Alt Procedure Comments: Not reported

SA ID: 8701

RP - RESPONSIBLE PARTY SA Cleanup Responsible:

SA Funding Elig Type:

SA Actual Cost: Not reported SA Actual Completion Date: Not reported SA Payment Date: Not reported RAP Task ID: 8702

RAP Cleanup Responsible ID: RP - RESPONSIBLE PARTY

RAP Funding Elig Type:

RAP Actual Cost: Not reported RAP Actual Completion Date: Not reported **RAP Payment Date:** Not reported RAP Last Order Approved: Not reported

RA Task ID: 8703

RP - RESPONSIBLE PARTY RA Cleanup Responsible:

RA Funding Elig Type:

Ra Years to Complete: Not reported **RA Actual Cost:** Not reported

SRC Action Type:

SRC Submit Date: Not reported SRC Review Date: Not reported

SRC Completion Status:

SRC Completion Status Dt: Not reported SRC Issue Date: Not reported SRC Comment: Not reported

UST:

Facility ID: 8500227 Facility Phone: (904) 371-3359 Facility Status: **CLOSED** Facility Type: **Retail Station** Type Description: **Retail Station**

DEP Contrctr Own: No

29 38 53 / 82 18 43 Lat/Long (dms):

U001340126

Direction
Distance
Distance (ft.)

Distance (ft.)

Elevation Site

EDR ID Number

EPA ID Number

GAINESVILLE FOOD STORE (Continued)

U001340126

Positioning Method: UNVR

Owner:

Owner Id: 37718

Owner Name: MOMENSAFAIE, FEREDOON

Owner Address: 1030 SE 4TH AVE Owner Address 2: Not reported

Owner City,St,Zip: GAINESVILLE, FL 32601
Owner Contact: FEREDOON MOMENSAFAIE

Owner Phone: Not reported

Tank Id: 1
Vessel Indicator: TANK
Gallons: 3000

Tank Location: UNDERGROUND
Substance: Unleaded gas
Content Description: Unleaded Gas
Install Date: 01-JUL-1961
Status: Removed
Status Date: 31-MAY-1991

Construction:

Construction Category: Not reported Construction Description: Not reported

Monitoring:

Petro Monitoring Category: Not reported Monitoring Description: Not reported

Piping:

Piping Category: Not reported Piping Description: Not reported

Tank ld: 2 Vessel Indicator: TANK Gallons: 4000

Tank Location: UNDERGROUND
Substance: Unleaded gas
Content Description: Unleaded Gas
Install Date: 01-JUL-1961
Status: Removed
Status Date: 31-MAY-1991

Construction:

Construction Category: Not reported Construction Description: Not reported

Monitoring:

Petro Monitoring Category: Not reported Monitoring Description: Not reported

Piping:

Piping Category: Not reported Piping Description: Not reported

Direction
Distance
Distance (ft.)

Distance (ft.)

Elevation Site

EDR ID Number

EPA ID Number

GAINESVILLE FOOD STORE (Continued)

Tank Id: 3 Vessel Indicator: TANK Gallons: 3000

Tank Location: UNDERGROUND
Substance: Unleaded gas
Content Description: Unleaded Gas
Install Date: 01-JUL-1961
Status: Removed
Status Date: 31-MAY-1991

Construction:

Construction Category: Not reported Construction Description: Not reported

Monitoring:

Petro Monitoring Category: Not reported Monitoring Description: Not reported

Piping:

Piping Category: Not reported Piping Description: Not reported

Tank ld: 4
Vessel Indicator: TANK
Gallons: 888

Tank Location: UNDERGROUND
Substance: Kerosene
Content Description: Kerosene
Install Date: Not reported
Status: Removed
Status Date: 01-SEP-1995

Construction:

Construction Category: Not reported Construction Description: Not reported

Monitoring:

Petro Monitoring Category: Not reported Monitoring Description: Not reported

Piping:

Piping Category: Not reported Piping Description: Not reported

Tank Id: 5
Vessel Indicator: TANK
Gallons: 888

Tank Location: UNDERGROUND
Substance: Waste oil
Content Description: Waste Oil
Install Date: Not reported
Status: Removed
Status Date: 01-SEP-1995

U001340126

MAP FINDINGS Map ID Direction

Distance Distance (ft.)

EDR ID Number Elevation Site Database(s) **EPA ID Number**

GAINESVILLE FOOD STORE (Continued)

U001340126

Construction:

Construction Category: Not reported Construction Description: Not reported

Monitoring:

Petro Monitoring Category: Not reported Monitoring Description: Not reported

Piping Category: Not reported Piping Description: Not reported

J40 **USGSA** RCRA-SQG 1000843481 NW **401 SOUTHEAST 1ST AVENUE** FINDS FL4470000007

1/4-1/2 GAINESVILLE, FL 32601

1810 ft.

Site 2 of 2 in cluster J

Relative: Higher

RCRAInfo:

Owner: THOMAS TANKERSLEY, FIELD OFF MGR Actual: (904) 232-2791 159 ft.

FL4470000007 EPA ID: Contact: Not reported

Classification: **Small Quantity Generator**

TSDF Activities: Not reported Violation Status: Violations exist

Regulation Violated: 62-737.400 2 B

Area of Violation: **GENERATOR-OTHER REQUIREMENTS**

Date Violation Determined: 04/17/1997 Actual Date Achieved Compliance: 04/21/1997 Regulation Violated: 261.5G3

Area of Violation: **GENERATOR-OTHER REQUIREMENTS**

Date Violation Determined: 04/17/1997 Actual Date Achieved Compliance: 04/21/1997

There are 2 violation record(s) reported at this site:

Area of Violation Compliance **Evaluation** Compliance Evaluation Inspection **GENERATOR-OTHER REQUIREMENTS** 19970421

GENERATOR-OTHER REQUIREMENTS 19970421

FINDS:

Other Pertinent Environmental Activity Identified at Site

RCRAInfo is a national information system that supports the Resource Conservation and Recovery Act (RCRA) program through the tracking of events and activities related to facilities that generate, transport, and treat, store, or dispose of hazardous waste. RCRAInfo allows RCRA program staff to track the notification, permit, compliance, and corrective action activities required under RCRA.

Date of

Direction
Distance
Distance (ft.)

Distance (ft.)

Elevation Site

EDR ID Number

EPA ID Number

L41 JIMMYS AUTO MART ALACHUA CO. FL U001340528
SSW 944 SE 4TH ST LUST N/A

1/4-1/2 GAINESVILLE, FL 32601 UST

1820 ft.

Site 2 of 2 in cluster L

Relative: Lower

ALACHUA CO. FL:

ACEPD Number: 0642-00

Actual: Class: Exempt Facilities - No Hazardous Materials Stored Onsite Or Development Review Projects

131 ft. Close Date: Not reported Tanks: Not reported Last Inspection Dt6/5/1990

ACEPD Number: 0642-10

Class: Regulated Hazardous Materials Facilities

Close Date: 05/31/2000
Tanks: Not reported
Last Inspection Dt.12/28/2000

ACEPD Number: 0642-20

Class: Regulated Hazardous Materials Facilities

Close Date: Not reported Tanks: 1

Last Inspection Dt8/25/2003

LUST:

Region: STATE
Datum: 9046926
2nd Facility Addr: Not reported
District: Northeast District

Facility Status: CLOSED

Facility Type: C - Fuel user/Non-retail Operator: JIMMYS AUTO MART
Facility Phone: (904) 371-1576
Name Update: Not reported

Address Update: Not reported

Lat/Long (dms): 29 38 31.7379 / 82 19 14.5855

Feature: Not reported
Method: UNVR
Datum: 0
Section: Not reported
Township: Not reported
Range: Not reported
Score When Ranked: 96

Score Effective Date: 11-04-1997
Score When Ranked: Not reported
Facility Cleanup Rank: Not reported

Related Party ID: 9860
Related Party Role: ACCO

Related Party Role: ACCOUNT OWNER
Related Party Begin: 05-20-1994
Related Party: HERNDON, AL
Related Party Addr: 944 SE 4TH ST
Related Party Addr 2: Not reported

Related Party City, St, Zip: GAINESVILLE, FL 32601 8003

Related Prty Contact: Not reported
Related Party Phone: (000) 000-0000

RP Bad Address: No
District: NED
Facility ID: 9046926

Direction
Distance
Distance (ft.)

Distance (ft.)

Elevation Site

EDR ID Number

Database(s)

EPA ID Number

JIMMYS AUTO MART (Continued)

U001340528

Discharge Date: 08-21-1990
Pct Discharge Combined With: Not reported

Cleanup Required: R - CLEANUP REQUIRED Discharge Cleanup Status: NFA - NFA COMPLETE

Disch Cleanup Status Dt: 02-26-1996 Cleanup Work Status: 02-26-1996

Information Source: A - ABANDONED TANK RESTORATION

Other Source Description: Not reported

Eligibility Indicator:

Site Manager: Not reported Site Mgr End Date: Not reported

Tank Office: Score When Ranked: 96
Score Effective Date: 11-

Score Effective Date: 11-04-1997
Facility Cleanup Rank: Not reported District: NED
Facility ID: 9046926
Discharge Date: 08-21-1990
Pct Discharge Combined With: Not reported

Cleanup Required: R - CLEANUP REQUIRED Discharge Cleanup Status: NFA - NFA COMPLETE

Disch Cleanup Status Dt: 02-26-1996 Cleanup Work Status: COMPLETED

Information Source: A - ABANDONED TANK RESTORATION

Other Source Description: Not reported Application Received Dt: 12-04-1990

Cleanup Program: A - ABANDONED TANK RESTORATION PROGRAM

Eligibility Status: E - ELIGIBLE
Elig Status Date: 02-12-1993
Letter Of Intent Dt: Not reported
Elig Letter Sent: 02-12-1993

Redetermined: No

Inspection Date: 11-27-1990
Site Manager: Not reported
Site Mgr End Date: Not reported

Tank Office: Score When Ranked: 96

Score Effective Date: 11-04-1997 Facility Cleanup Rank: Not reported Deductible Amount: \$500.00 Deductible Paid To Date: \$0.00 \$0.00 Co-Pay Amount: Co-Pay Paid To Date: \$0.00 Cap Amount: Not reported District: NED Facility ID: 9046926 Discharge Date: 08-21-1990 Pct Discharge Combined With: Not reported

Cleanup Required: R - CLEANUP REQUIRED Discharge Cleanup Status: NFA - NFA COMPLETE

Disch Cleanup Status Dt: 02-26-1996 Cleanup Work Status: COMPLETED

Information Source: A - ABANDONED TANK RESTORATION

Other Source Description:

Elig Indicator:

Site Manager:

Not reported

E - ELIGIBLE

Not reported

Not reported

Not reported

Not reported

Map ID MAP FINDINGS
Direction

Distance
Distance (ft.)

Distance (ft.)

Elevation Site

EDR ID Number

EPA ID Number

EPA ID Number

JIMMYS AUTO MART (Continued)

U001340528

Tank Office: -Score When Ranked: 96

Score Effective Date: 11-04-1997
Facility Cleanup Rank: Not reported

Contaminated Drinking Wells: 0
Contaminated Monitoring Well: No
Contaminated Soil: Yes
Contaminated Surface Water: No
Contaminated Ground Water: Yes

Pollutant: B - UNLEADED GAS

Pollutant Other Description: Not reported Sallons Discharged: Not reported District: NED Facility ID: 9046926 Facility Status: CLOSED

Facility Type: C - Fuel user/Non-retail - Fuel user/Non-retail

Score When Ranked: 96

Discharge Date: 08-21-1990
Pct Discharge Combined With: Not reported

Cleanup Required: R - CLEANUP REQUIRED Discharge Cleanup Status: NFA - NFA COMPLETE

Disch Cleanup Status Dt: 02-26-1996
Cleanup Work Status: COMPLETED
Eligibility Indicator: E
Site Manager: Not reported
Site Mgr End Date: Not reported

Tank Office:

SR Task ID: Not reported

SR Cleanup Responsible: - SR Funding Elig Type: -

SR Actual Cost: Not reported SR Actual Completion Date: Not reported SR Payment Date: Not reported SR Oral Date: Not reported SR Written Date: Not reported Not reported Soil Removal: Free Product Removal: Not reported Soil Tonnage Removed: Not reported Soil Treatment: Not reported Other Treatment: Not reported SR Alt Procedure Recieved: Not reported SR Alt Procedure Status: Not reported SR Alt Procedure Status Date: Not reported SR Alt Procedure Comments: Not reported SA ID: 7816

SA Cleanup Responsible: ST - STATE

SA Funding Elig Type:

SA Actual Cost:
SA Actual Completion Date:
SA Payment Date:
RAP Task ID:
RAP Cleanup Responsible ID:
Not reported
7817
ST - STATE

RAP Funding Elig Type: -

RAP Actual Cost:

RAP Actual Completion Date:

RAP Payment Date:

RAP Last Order Approved:

Not reported

Not reported

Not reported

Distance
Distance (ft.)

Distance (ft.)

Elevation Site

EDR ID Number

EPA ID Number

JIMMYS AUTO MART (Continued)

U001340528

RA Task ID: 7818 RA Cleanup Responsible: ST - STATE

RA Funding Elig Type:

Ra Years to Complete: Not reported RA Actual Cost: Not reported

SRC Action Type: NFA - NO FURTHER ACTION

SRC Submit Date: 02-05-1996
SRC Review Date: 02-07-1996
SRC Completion Status: A - APPROVED
SRC Completion Status Dt: 02-26-1996
SRC Issue Date: 02-26-1996
SRC Comment: Not reported

UST:

Facility ID: 9046926
Facility Phone: (904) 371-1576
Facility Status: CLOSED

Facility Type: Fuel User / Non-retail Type Description: Fuel user/Non-retail

DEP Contrctr Own: No

Lat/Long (dms): 29 38 37 / 82 19 15

Positioning Method: UNVR

Owner:

Owner Id: 9860

Owner Name: HERNDON, AL
Owner Address: 944 SE 4TH ST
Owner Address 2: Not reported

Owner City,St,Zip: GAINESVILLE, FL 32601

Owner Contact: Not reported
Owner Phone: (000) 000-0000

Tank ld: 1
Vessel Indicator: TANK
Gallons: 1000

Tank Location: UNDERGROUND
Substance: Unleaded gas
Content Description: Unleaded Gas
Install Date: Not reported
Status: Removed
Status Date: 31-AUG-1990

Construction:

Construction Category: Not reported Construction Description: Not reported

Monitoring:

Petro Monitoring Category: Not reported Monitoring Description: Not reported

Piping:

Piping Category: Not reported Piping Description: Not reported

Direction Distance Distance (ft.)

EDR ID Number Elevation Site Database(s) **EPA ID Number**

M42 **SALVATION ARMY CHURCH** ALACHUA CO. FL S102509987 North

N/A

UST

U001340390

N/A

639 E UNIVERSITY AVE GAINESVILLE, FL 32602 1/4-1/2

1832 ft.

Site 1 of 4 in cluster M

Relative: ALACHUA CO. FL: Higher ACEPD Number: 8435

Actual: Class: Exempt Facilities - No Hazardous Materials Stored Onsite Or Development Review Projects

169 ft. Close Date: Not reported Tanks: Not reported Last Inspection DtNot reported

M43 **SWEETWATER BRANCH INN BED & BREAKFAST** ALACHUA CO. FL S101883726 N/A

North **625 E UNIVERSITY AVE**

1/4-1/2 GAINESVILLE, FL 32601

1836 ft.

Site 2 of 4 in cluster M

Relative: ALACHUA CO. FL: Higher ACEPD Number: 8328

Actual: Class: Exempt Facilities - No Hazardous Materials Stored Onsite Or Development Review Projects

169 ft. Close Date: Not reported Tanks: Not reported

Last Inspection Dt:Not reported

M44 **ALACHUA CNTY SCHOOL BD-SMITH CENTER**

North **620 E UNIVERSITY AVE** 1/4-1/2 GAINESVILLE, FL 32601

1838 ft.

Site 3 of 4 in cluster M

Relative: Higher

UST:

8735800 Facility ID: Facility Phone: (904) 395-0555 Actual: 169 ft. Facility Status: CLOSED

Facility Type: County Government Type Description: County Government

DEP Contrctr Own: No

Lat/Long (dms): 29 48 20 / 82 31 30

Positioning Method: **UNVR**

Owner:

Owner Id: 392

ALACHUA CNTY SCHOOL BD Owner Name: Owner Address: 1800 SE HAWTHORNE RD Owner Address 2: ATTN: PAULA DAVIS GAINESVILLE, FL 32641 Owner City, St, Zip:

Owner Contact: PAULA DAVIS Owner Phone: (352) 955-7602

Tank Id: Vessel Indicator: **TANK** Gallons: 1000

Tank Location: **UNDERGROUND** Substance: Fuel oil-on site heat Content Description: Fuel Oil - Onsite Heat

Install Date: Not reported

Direction Distance Distance (ft.)

EDR ID Number Elevation Site Database(s) **EPA ID Number**

ALACHUA CNTY SCHOOL BD-SMITH CENTER (Continued)

U001340390

Status: Removed 30-JUN-1987 Status Date:

Construction:

Construction Category: Not reported Construction Description: Not reported

Monitoring:

Petro Monitoring Category: Not reported Monitoring Description: Not reported

Piping:

Piping Category: Not reported Piping Description: Not reported

Tank Id: 2 Vessel Indicator: **TANK** Gallons: 1000

UNDERGROUND Tank Location: Fuel oil-on site heat Substance: Fuel Oil - Onsite Heat Content Description:

Install Date: Not reported Status: Removed 30-JUN-1987 Status Date:

Construction:

Construction Category: Not reported Construction Description: Not reported

Monitoring:

Petro Monitoring Category: Not reported Monitoring Description: Not reported

Piping:

Piping Category: Not reported Piping Description: Not reported

M45 **SBAC - KIRBY SMITH CENTER 620 E UNIVERSITY AVE** North 1/4-1/2 GAINESVILLE, FL 32601 1838 ft.

Site 4 of 4 in cluster M Relative:

Higher

ALACHUA CO. FL: ACEPD Number: 0442

Actual: Class: Regulated Hazardous Materials Facilities

169 ft. Close Date: Not reported

Tanks:

Last Inspection Dt:6/4/2003

ALACHUA CO. FL \$104410280

N/A

Direction Distance Distance (ft.)

EDR ID Number Elevation Site Database(s) **EPA ID Number**

46 FREEMAN MECHANICAL SERVICE ALACHUA CO. FL S102996162 NNW **401 SE 1ST AVE**

N/A

1/4-1/2 GAINESVILLE, FL 32602

1847 ft.

ALACHUA CO. FL: Relative: ACEPD Number: 8490 Higher

Exempt Facilities - No Hazardous Materials Stored Onsite Or Development Review Projects Class:

Actual: Close Date: Not reported 158 ft. Tanks: Not reported Last Inspection Dt.7/22/1993

47 D.E. WALLACE CONSTRUCTION CORP. ALACHUA CO. FL S101881599

East 1063 SE 6TH AVE N/A

1/4-1/2 GAINESVILLE, FL 32615

1848 ft.

ALACHUA CO. FL: Relative: ACEPD Number: 7226 Lower

Class: Exempt Facilities - No Hazardous Materials Stored Onsite Or Development Review Projects

Actual: Close Date: Not reported 125 ft. Tanks: Not reported

Last Inspection DtNot reported

48 **EYE PHYSICIANS** ALACHUA CO. FL S101881864

North **708 E UNIVERSITY AVE** N/A

1/4-1/2 GAINESVILLE, FL 32601

1849 ft.

ALACHUA CO. FL: Relative: ACEPD Number: 7489 Higher

Exempt Facilities - No Hazardous Materials Stored Onsite Or Development Review Projects Class:

Actual: Close Date: Not reported 168 ft. Not reported Tanks: Last Inspection Dt:Not reported

ALACHUA CO. FL \$101882887 49 M.P. AUTO CLEAN

NW **220 SE 2ND AVE** N/A

GAINESVILLE, FL 32601 1/4-1/2

1938 ft.

ALACHUA CO. FL: Relative: ACEPD Number: 1904 Higher

Class: Regulated Hazardous Materials Facilities

Actual: Close Date: 06/10/2002 169 ft. Tanks: Not reported Last Inspection Dt:6/10/2002

ACEPD Number: 1904-10

Class: Regulated Hazardous Materials Facilities

Close Date: Not reported Tanks: Not reported Last Inspection Dt:1/14/2003

Direction Distance Distance (ft.)

EDR ID Number Elevation Site Database(s) **EPA ID Number**

N50 **MOODY & SALZMAN** ALACHUA CO. FL S105117772 NNW **506 E UNIVERSITY AVE LUST** N/A

GAINESVILLE, FL 32601 1/4-1/2 1963 ft.

Site 1 of 3 in cluster N Relative:

ALACHUA CO. FL: Higher ACEPD Number: 0568

Actual: Class: Exempt Facilities - No Hazardous Materials Stored Onsite Or Development Review Projects

157 ft. Close Date: Not reported Tanks: Not reported Last Inspection DtNot reported

LUST:

STATE Region: Datum: 8942627 2nd Facility Addr: Not reported Northeast District District: CLOSED Facility Status:

Facility Type: C - Fuel user/Non-retail -

MOODY C GARY & SALZMAN ANTHONY J Operator:

Facility Phone: (904) 373-6791 Name Update: Not reported Address Update: Not reported

Lat/Long (dms): 29 39 7.8266 / 82 19 14.2817

Feature: Not reported UNVR Method: Datum:

Section: Not reported Township: Not reported Range: Not reported Score When Ranked: 46

Score Effective Date: 01-18-2007 Score When Ranked: 50 Facility Cleanup Rank: 3221 Related Party ID: 14838

Related Party Role: ACCOUNT OWNER

Related Party Begin: 01-04-1989

Related Party: MOODY, GARY & SALZMAN, ANTHONY

Related Party Addr: PO BOX 2759 Related Party Addr 2: Not reported

Related Party City, St, Zip: **GAINESVILLE, FL 32602 2759**

Related Prty Contact: C GARY MOODY Related Party Phone: (904) 373-6791

RP Bad Address: No

Facscore:

Highest current score: 46 Score Effective Date: 1/18/2007 Discharge Score Effective: 1/18/2007 Lat dd: 29 Lat mm: 39 Lat ss: 7.8266 Long dd: 82 Long mm: 19 Long ss: 14.2817 Facility Status: CLOSED

Facility Type: C - Fuel user/Non-retail

Facility Cleanup Status: **ONGO**

Direction
Distance
Distance (ft.)

Distance (ft.)

Elevation Site

EDR ID Number

EPA ID Number

MOODY & SALZMAN (Continued)

S105117772

Srp Stcm Related Party Id: 14838

Fprtc FacParty Related Type Id: ACCOUNT OWNER Contact: C GARY MOODY

Contact Company: MOODY, GARY & SALZMAN, ANTHONY

Contact Address: PO BOX 2759
Contact City: GAINESVILLE

 Contact Stat:
 FL

 Contact Zip:
 32602

 Phone:
 9043736791

Bad Address Ind: N

District: NED
Facility ID: 8942627
Discharge Date: 12-22-1988
Pct Discharge Combined With: Not reported

Cleanup Required: R - CLEANUP REQUIRED
Discharge Cleanup Status: RA - RA ONGOING

Disch Cleanup Status Dt: 10-10-2001
Cleanup Work Status: ACTIVE
Information Source: E - EDI
Other Source Description: Not reported

Eligibility Indicator:

Site Manager: RAMSEY_T Site Mgr End Date: Not reported

Tank Office: PCLP1 - Alachua County

Ε

Score When Ranked: 46

Score Effective Date: 01-18-2007
Facility Cleanup Rank: 3221
District: NED
Facility ID: 8942627
Discharge Date: 12-22-1988
Pct Discharge Combined With: Not reported

Cleanup Required: R - CLEANUP REQUIRED Discharge Cleanup Status: RA - RA ONGOING

Disch Cleanup Status Dt: 10-10-2001
Cleanup Work Status: ACTIVE
Information Source: E - EDI
Other Source Description: Not reported
Application Received Dt: 12-23-1988

Cleanup Program: E - EARLY DETECTION INCENTIVE

Eligibility Status: E - ELIGIBLE
Elig Status Date: 10-23-1989
Letter Of Intent Dt: Not reported
Elig Letter Sent: 10-23-1989
Redetermined: No
Inspection Date: 03-21-1989

Inspection Date: 03-21-1989
Site Manager: RAMSEY_T
Site Mgr End Date: Not reported

Tank Office: PCLP1 - Alachua County

Score When Ranked: 46

Score Effective Date: 01-18-2007
Facility Cleanup Rank: 3221
Deductible Amount: Not reported
Deductible Paid To Date: \$0.00
Co-Pay Amount: Not reported
Co-Pay Paid To Date: \$0.00
Cap Amount: Not reported

Direction
Distance
Distance (ft.)

Distance (ft.)

Elevation Site

EDR ID Number

Database(s)

EPA ID Number

MOODY & SALZMAN (Continued)

S105117772

District: NED
Facility ID: 8942627
Discharge Date: 12-22-1988
Pct Discharge Combined With: Not reported

Cleanup Required: R - CLEANUP REQUIRED Discharge Cleanup Status: RA - RA ONGOING Disch Cleanup Status Dt: 10-10-2001 Cleanup Work Status: **ACTIVE** Information Source: E - EDI Other Source Description: Not reported Elig Indicator: E - ELIGIBLE Site Manager: RAMSEY_T Site Mgr End Date: Not reported

Tank Office: PCLP1 - Alachua County

Score When Ranked: 46
Score Effective Date: 01-18-2007
Facility Cleanup Rank: 3221
Contaminated Drinking Wells: 0
Contaminated Monitoring Well: No
Contaminated Soil: Yes
Contaminated Surface Water: No
Contaminated Ground Water: No

Pollutant: Z - OTHER NON REGULATED

Pollutant Other Description:

Gallons Discharged:

District:

Facility ID:

Not reported

Not reported

NED

8942627

Facility Status:

CLOSED

Facility Type: C - Fuel user/Non-retail - Fuel user/Non-retail

Score When Ranked: 46
Discharge Date: 12-22-1988
Pct Discharge Combined With: Not reported

Cleanup Required: R - CLEANUP REQUIRED Discharge Cleanup Status: RA - RA ONGOING

Disch Cleanup Status Dt: 10-10-2001
Cleanup Work Status: ACTIVE
Eligibility Indicator: E
Site Manager: RAMSEY_1

Site Manager: RAMSEY_T Site Mgr End Date: Not reported

Tank Office: PCLP1 - Alachua County

SR Task ID: 8140 SR Cleanup Responsible: ST - STATE

SR Funding Elig Type:

SR Actual Cost:

SR Actual Completion Date:

SR Payment Date:

SR Oral Date:

SR Written Date:

SR Wri

Soil Removal:

Free Product Removal:

Soil Tonnage Removed:

Soil Treatment:

Other Treatment:

SR Alt Procedure Recieved:

SR Alt Procedure Status:

SR Alt Procedure Status

SR Alt Procedure Status Date:

SR Alt Procedure Comments:

Not reported

Not reported

Not reported

Not reported

Direction Distance Distance (ft.)

EDR ID Number Elevation Site Database(s) **EPA ID Number**

MOODY & SALZMAN (Continued)

S105117772

RCRA-SQG 1000230530

FINDS FLD050772862

SA ID: 8141 ST - STATE SA Cleanup Responsible:

SA Funding Elig Type:

SA Actual Cost: Not reported SA Actual Completion Date: 02-01-1994 SA Payment Date: Not reported RAP Task ID: 8142 RAP Cleanup Responsible ID: ST - STATE

RAP Funding Elig Type:

RAP Actual Cost: Not reported RAP Actual Completion Date: Not reported RAP Payment Date: Not reported RAP Last Order Approved: 12/7/1994 RA Task ID: 8143 RA Cleanup Responsible: ST - STATE

RA Funding Elig Type:

Ra Years to Complete: Not reported **RA Actual Cost:** Not reported

SRC Action Type:

SRC Submit Date: Not reported SRC Review Date: Not reported

SRC Completion Status:

SRC Completion Status Dt: Not reported SRC Issue Date: Not reported SRC Comment: Not reported

N51 HARFRED AUTO IMPORTS NNW **506 E UNIVERSITY AVENUE** 1/4-1/2 GAINESVILLE, FL 32601 1963 ft.

Site 2 of 3 in cluster N

Relative:

Actual:

RCRAInfo: Higher

Owner:

157 ft. EPA ID: FLD050772862

> Contact: NORTON SELTZER

> > (904) 372-4373

(904) 372-4373

Classification: **Small Quantity Generator**

TSDF Activities: Not reported Violation Status: Violations exist

Regulation Violated: Not reported

NORTON SELTZER PRES

GENERATOR-GENERAL REQUIREMENTS Area of Violation:

Date Violation Determined: 09/24/1987 Actual Date Achieved Compliance: 10/01/1987

DEP WARNING LETTER Enforcement Action:

Enforcement Action Date: 09/24/1987 Penalty Type: Not reported

There are 1 violation record(s) reported at this site:

Date of Evaluation Area of Violation Compliance 19871001

Non-Financial Record Review GENERATOR-GENERAL REQUIREMENTS

FINDS:

Direction
Distance
Distance (ft.)

Distance (ft.)

Elevation Site

EDR ID Number

EPA ID Number

EPA ID Number

HARFRED AUTO IMPORTS (Continued)

1000230530

U004025651

N/A

UST

Other Pertinent Environmental Activity Identified at Site

RCRAInfo is a national information system that supports the Resource Conservation and Recovery Act (RCRA) program through the tracking of events and activities related to facilities that generate, transport, and treat, store, or dispose of hazardous waste. RCRAInfo allows RCRA program staff to track the notification, permit, compliance, and corrective action activities required under RCRA.

N52 MOODY & SALZMAN PROPERTY NNW 506 E UNIVERSITY AVE

1/4-1/2 1963 ft. GAINESVILLE, FL 32601

Site 3 of 3 in cluster N

Relative: Higher

UST:

Facility ID: 8942627 **Actual:** Facility Phone: (904) 373-6791 **157 ft.** Facility Status: CLOSED

Facility Type: Fuel User / Non-retail Type Description: Fuel user/Non-retail

DEP Contrctr Own: No

Lat/Long (dms): 29 39 7 / 82 19 14

Positioning Method: UNVR

Owner:

Owner Id: 14838

Owner Name: MOODY, GARY & SALZMAN, ANTHONY

Owner Address: PO BOX 2759
Owner Address 2: Not reported

Owner City,St,Zip: GAINESVILLE, FL 32602
Owner Contact: C GARY MOODY
Owner Phone: (904) 373-6791

Tank Id: Not reported Vessel Indicator: Not reported Gallons: Not reported Tank Location: Not reported Not reported Substance: Not reported Content Description: Install Date: Not reported Status: Not reported Status Date: Not reported

Construction:

Construction Category: Not reported Construction Description: Not reported

Monitoring:

Petro Monitoring Category: Not reported Monitoring Description: Not reported

Piping:

Piping Category: Not reported

Direction Distance Distance (ft.)

EDR ID Number Elevation Site Database(s) **EPA ID Number**

MOODY & SALZMAN PROPERTY (Continued)

U004025651

GAINESVILLE CARDIOLOGY & MEDICAL CENTER

Not reported

ALACHUA CO. FL \$101882061

N/A

NNE **810 E UNIVERSITY AVE** 1/4-1/2 GAINESVILLE, FL 32601

1968 ft.

53

ALACHUA CO. FL: Relative:

ACEPD Number: 1873-00 Higher

Exempt Facilities - No Hazardous Materials Stored Onsite Or Development Review Projects Class:

Close Date: Actual: Not reported 166 ft. Tanks: Not reported

Piping Description:

Last Inspection Dt9/15/1998

ACEPD Number: 1873-01

Class: Exempt Facilities - No Hazardous Materials Stored Onsite Or Development Review Projects

Close Date: Not reported Tanks: Not reported Last Inspection Dt:Not reported

54 **SHANNONS AUTO SERVICE** 1005 SE 4TH ST

ALACHUA CO. FL U000122376

LUST N/A UST

1/4-1/2 **GAINESVILLE, FL 32601**

2052 ft.

SSW

ALACHUA CO. FL: Relative: ACEPD Number: 0372 Lower

Class: Regulated Hazardous Materials Facilities

Actual: Close Date: 09/30/1997 130 ft. Tanks: Not reported

Last Inspection Dt8/28/1998

LUST:

Region: STATE Datum: 8732036 2nd Facility Addr: Not reported Northeast District District:

Facility Status: **CLOSED**

Facility Type: C - Fuel user/Non-retail -

Operator: CECIL SHANNON AUTO SERVICE

Facility Phone: (904) 372-1357 Name Update: 01-30-2006 Address Update: Not reported

29 38 31.4283 / 82 19 7.6261 Lat/Long (dms):

Feature: Not reported Method: UNVR Datum: 0

Section: Not reported Township: Not reported Range: Not reported

Score When Ranked: Not reported Score Effective Date: Not reported Score When Ranked: Not reported Facility Cleanup Rank: Not reported Related Party ID: 3655

Direction
Distance
Distance (ft.)

Distance (ft.)

Elevation Site

EDR ID Number

EPA ID Number

SHANNONS AUTO SERVICE (Continued)

U000122376

Related Party Role: ACCOUNT OWNER

Related Party Begin: 02-09-1987

Related Party: CECIL SHANNON AUTO SERVICE

Related Party Addr: 1005 SE 4TH ST Related Party Addr 2: Not reported

Related Party City, St, Zip: GAINESVILLE, FL 32601 8068

Related Prty Contact: CECIL E. SHANNON Related Party Phone: (904) 378-1920

RP Bad Address:

District:

NED

Facility ID:

Discharge Date:

Pct Discharge Combined With:

No NED

8732036

03-29-1991

Pct Discharge Combined With:

Not reported

Cleanup Required: N - NO CLEANUP REQUIRED

Discharge Cleanup Status: NREQ - CLEANUP NOT REQUIRED

Disch Cleanup Status Dt: 05-29-2001 Cleanup Work Status: COMPLETED

Information Source: A - ABANDONED TANK RESTORATION

8732036

Other Source Description: Not reported

Eligibility Indicator:

Site Manager: Not reported Site Mgr End Date: Not reported

Tank Office:

Score When Ranked: Not reported Score Effective Date: Not reported Facility Cleanup Rank: Not reported District: Not reported Facility ID: Not reported Discharge Date: Not reported Pct Discharge Combined With: Not reported Cleanup Required: Not reported Discharge Cleanup Status: Not reported Disch Cleanup Status Dt: Not reported Cleanup Work Status: Not reported Information Source: Not reported Other Source Description: Not reported Application Received Dt: Not reported Cleanup Program: Not reported **Eligibility Status:** Not reported Elig Status Date: Not reported Letter Of Intent Dt: Not reported Elig Letter Sent: Not reported Redetermined: Not reported Inspection Date: Not reported Site Manager: Not reported Site Mgr End Date: Not reported Tank Office: Not reported Score When Ranked: Not reported Score Effective Date: Not reported Facility Cleanup Rank: Not reported Deductible Amount: Not reported Deductible Paid To Date: Not reported Co-Pay Amount: Not reported Co-Pay Paid To Date: Not reported Cap Amount: Not reported District: **NED**

Facility ID:

Direction
Distance
Distance (ft.)

Distance (ft.)

Elevation Site

EDR ID Number

EPA ID Number

SHANNONS AUTO SERVICE (Continued)

U000122376

Discharge Date: 03-29-1991
Pct Discharge Combined With: Not reported

Cleanup Required: N - NO CLEANUP REQUIRED
Discharge Cleanup Status: NREQ - CLEANUP NOT REQUIRED

Disch Cleanup Status Dt: 05-29-2001 Cleanup Work Status: COMPLETED

Information Source: A - ABANDONED TANK RESTORATION

Other Source Description:

Elig Indicator:

Site Manager:

Site Mgr End Date:

Not reported

Not reported

Not reported

Tank Office:

Score When Ranked: Not reported Score Effective Date: Not reported Facility Cleanup Rank: Not reported Contaminated Drinking Wells: Not reported Contaminated Monitoring Well: Not reported Contaminated Soil: Not reported Contaminated Surface Water: Not reported Contaminated Ground Water: Not reported A - LEADED GAS Pollutant: Pollutant Other Description: Not reported Gallons Discharged: Not reported District: **NED** Facility ID: 8732036 CLOSED Facility Status:

Facility Type: C - Fuel user/Non-retail - Fuel user/Non-retail

Score When Ranked: Not reported Discharge Date: 03-29-1991
Pct Discharge Combined With: Not reported

Cleanup Required: N - NO CLEANUP REQUIRED
Discharge Cleanup Status: NREQ - CLEANUP NOT REQUIRED

Disch Cleanup Status Dt: 05-29-2001 Cleanup Work Status: COMPLETED

Eligibility Indicator:

Site Manager: Not reported Site Mgr End Date: Not reported

Tank Office: -

SR Task ID: Not reported

SR Cleanup Responsible: - SR Funding Elig Type: -

SR Actual Cost: Not reported SR Actual Completion Date: Not reported SR Payment Date: Not reported SR Oral Date: Not reported SR Written Date: Not reported Soil Removal: Not reported Free Product Removal: Not reported Soil Tonnage Removed: Not reported Soil Treatment: Not reported Other Treatment: Not reported SR Alt Procedure Recieved: Not reported SR Alt Procedure Status: Not reported SR Alt Procedure Status Date: Not reported SR Alt Procedure Comments: Not reported SA ID: Not reported

SA Cleanup Responsible: -

Direction
Distance
Distance (ft.)

Distance (ft.)

Elevation Site

EDR ID Number

EPA ID Number

SHANNONS AUTO SERVICE (Continued)

U000122376

SA Funding Elig Type:

SA Actual Cost:
SA Actual Completion Date:
SA Payment Date:
RAP Task ID:
Not reported
Not reported
Not reported
Not reported

RAP Cleanup Responsible ID: - RAP Funding Elig Type: -

RAP Actual Cost:

RAP Actual Completion Date:

RAP Payment Date:

RAP Last Order Approved:

RA Task ID:

Not reported

Not reported

Not reported

Not reported

RA Cleanup Responsible: - RA Funding Elig Type: -

Ra Years to Complete: Not reported RA Actual Cost: Not reported

SRC Action Type: -

SRC Submit Date: Not reported SRC Review Date: Not reported

SRC Completion Status:

SRC Completion Status Dt: Not reported SRC Issue Date: Not reported SRC Comment: Not reported

UST:

Facility ID: 8732036
Facility Phone: (904) 372-1357
Facility Status: CLOSED

Facility Type: Fuel User / Non-retail Type Description: Fuel user/Non-retail

DEP Contrctr Own: No

Lat/Long (dms): 29 38 37 / 82 16 21

Positioning Method: UNVR

Owner:

Owner Id: 3655

Owner Name: CECIL SHANNON AUTO SERVICE

Owner Address: 1005 SE 4TH ST Owner Address 2: Not reported

Owner City,St,Zip: GAINESVILLE, FL 32601
Owner Contact: CECIL E. SHANNON
Owner Phone: (904) 378-1920

Tank ld: 1 Vessel Indicator: TANK Gallons: 1000

Tank Location: UNDERGROUND
Substance: Leaded gas
Content Description: Leaded Gas
Install Date: 01-JUL-1978
Status: Removed
Status Date: 30-SEP-1992

Construction:

Construction Category: Not reported Construction Description: Not reported

Direction Distance Distance (ft.)

EDR ID Number Elevation Site Database(s) **EPA ID Number**

SHANNONS AUTO SERVICE (Continued)

U000122376

U001340209

N/A

ALACHUA CO. FL

Monitoring:

Petro Monitoring Category: Not reported Monitoring Description: Not reported

Piping:

Piping Category: Not reported Piping Description: Not reported

O55 GAINESVILLE CITY-FIRE STATION #1

West 427 S MAIN ST **LUST** 1/4-1/2 GAINESVILLE, FL 32601 **UST**

2111 ft.

Site 1 of 3 in cluster O

Relative: Higher

ALACHUA CO. FL: ACEPD Number: 0247

Actual: Class: Exempt Facilities - No Hazardous Materials Stored Onsite Or Development Review Projects

159 ft. Close Date: Not reported Tanks: Not reported Last Inspection Dt2/3/1998

LUST:

Region: STATE Datum: 8518278 2nd Facility Addr: Not reported Northeast District District: CLOSED Facility Status:

Facility Type: H - Local Government -Operator: **GAINESVILLE CITY** Facility Phone: (904) 374-2261 06-01-2005 Name Update: Address Update: Not reported

29 38 48.0279 / 82 19 28.8355 Lat/Long (dms):

Feature: Not reported Method: **UNVR** Datum: 0 004 Section: 10S Township: Range: 20E

Score When Ranked: Not reported Score Effective Date: Not reported Score When Ranked: Not reported Facility Cleanup Rank: Not reported

Related Party ID: 8025

Related Party Role: ACCOUNT OWNER

Related Party Begin: 05-20-1994

GAINESVILLE CITY 42 Related Party: Related Party Addr: PO BOX 490 MS42 Related Party Addr 2: Not reported

Related Party City, St, Zip: GAINESVILLE, FL 32601

Related Prty Contact: MILTON REID Related Party Phone: (352) 334-2085

RP Bad Address: No District: NED Facility ID: 8518278

Direction Distance Distance (ft.)

EDR ID Number Elevation Site Database(s) **EPA ID Number**

GAINESVILLE CITY-FIRE STATION #1 (Continued)

Discharge Date: 04-14-1989 Pct Discharge Combined With: Not reported

Cleanup Required: R - CLEANUP REQUIRED **Discharge Cleanup Status: NFA - NFA COMPLETE**

Disch Cleanup Status Dt: 07-05-1991 Cleanup Work Status: COMPLETED

D - DISCHARGE NOTIFICATION Information Source:

Other Source Description: Not reported

Eligibility Indicator:

Site Manager: Not reported Site Mgr End Date: Not reported

Tank Office: Score When Ranked: Not reported Score Effective Date: Not reported Facility Cleanup Rank: Not reported District: Not reported Facility ID: Not reported Discharge Date: Not reported Pct Discharge Combined With: Not reported Cleanup Required: Not reported Discharge Cleanup Status: Not reported Not reported Disch Cleanup Status Dt: Cleanup Work Status: Not reported Information Source: Not reported Other Source Description: Not reported Application Received Dt: Not reported Cleanup Program: Not reported Eligibility Status: Not reported Elig Status Date: Not reported Letter Of Intent Dt: Not reported Elig Letter Sent: Not reported Redetermined: Not reported Inspection Date: Not reported Site Manager: Not reported

Tank Office: Not reported Score When Ranked: Not reported Score Effective Date: Not reported Facility Cleanup Rank: Not reported Deductible Amount: Not reported Deductible Paid To Date: Not reported Co-Pay Amount: Not reported Co-Pay Paid To Date: Not reported Cap Amount: Not reported District: NED Facility ID: 8518278 Discharge Date: 04-14-1989

Site Mgr End Date:

Cleanup Required: R - CLEANUP REQUIRED Discharge Cleanup Status: NFA - NFA COMPLETE

Disch Cleanup Status Dt: 07-05-1991 Cleanup Work Status: COMPLETED

Pct Discharge Combined With: Not reported

D - DISCHARGE NOTIFICATION Information Source:

Not reported

Other Source Description: Not reported Elig Indicator: I - INELIGIBLE Site Manager: Not reported Site Mgr End Date: Not reported

U001340209

Direction
Distance
Distance (ft.)

Distance (ft.)

Elevation Site

EDR ID Number

Database(s)

EPA ID Number

GAINESVILLE CITY-FIRE STATION #1 (Continued)

U001340209

Tank Office:

Score When Ranked: Not reported Score Effective Date: Not reported Facility Cleanup Rank: Not reported

Contaminated Drinking Wells: 0
Contaminated Monitoring Well: No
Contaminated Soil: Yes
Contaminated Surface Water: No
Contaminated Ground Water: No

Pollutant: M - FUEL OIL - ONSITE HEAT

Pollutant Other Description: Not reported Sallons Discharged: Not reported District: NED Facility ID: 8518278 Facility Status: CLOSED

Facility Type: H - Local Government - Local Government

Score When Ranked: Not reported Discharge Date: 04-14-1989 Pct Discharge Combined With: Not reported

Cleanup Required: R - CLEANUP REQUIRED Discharge Cleanup Status: NFA - NFA COMPLETE

Disch Cleanup Status Dt: 07-05-1991
Cleanup Work Status: COMPLETED
Eligibility Indicator: I
Site Manager: Not reported
Site Mgr End Date: Not reported

Tank Office:

SR Task ID: Not reported

SR Cleanup Responsible: - SR Funding Elig Type: -

SR Actual Cost: Not reported SR Actual Completion Date: Not reported SR Payment Date: Not reported SR Oral Date: Not reported SR Written Date: Not reported Soil Removal: Not reported Free Product Removal: Not reported Soil Tonnage Removed: Not reported Soil Treatment: Not reported Other Treatment: Not reported Not reported SR Alt Procedure Recieved: SR Alt Procedure Status: Not reported SR Alt Procedure Status Date: Not reported Not reported SR Alt Procedure Comments:

SA ID: 8449

SA Cleanup Responsible: RP - RESPONSIBLE PARTY

SA Funding Elig Type:

SA Actual Cost:
SA Actual Completion Date:
SA Payment Date:
Not reported
Not reported
Not reported
Not reported

RAP Cleanup Responsible ID: - RAP Funding Elig Type: -

RAP Actual Cost:
RAP Actual Completion Date:
RAP Payment Date:
RAP Last Order Approved:
Not reported
Not reported
Not reported

Distance
Distance (ft.)

Distance (ft.)

Elevation Site

EDR ID Number

EPA ID Number

GAINESVILLE CITY-FIRE STATION #1 (Continued)

U001340209

RA Task ID: 8450
RA Cleanup Responsible: RA Funding Elig Type: -

Ra Years to Complete: Not reported RA Actual Cost: Not reported

SRC Action Type: NFA - NO FURTHER ACTION

 SRC Submit Date:
 06-10-1991

 SRC Review Date:
 06-30-1991

 SRC Completion Status:
 A - APPROVED

 SRC Completion Status Dt:
 07-05-1991

 SRC Issue Date:
 07-05-1991

 SRC Comment:
 Not reported

UST:

Facility ID: 8518278
Facility Phone: (904) 374-2261
Facility Status: CLOSED
Facility Type: Local Government
Type Description: Local Government

DEP Contrctr Own: No

Lat/Long (dms): 29 38 49 / 82 19 30

Positioning Method: UNVR

Owner:

Owner Id: 8025

Owner Name: GAINESVILLE CITY 42
Owner Address: PO BOX 490 MS42
Owner Address 2: Not reported

Owner City,St,Zip: GAINESVILLE, FL 32601

Owner Contact: MILTON REID
Owner Phone: (352) 334-2085

Tank ld: 1
Vessel Indicator: TANK
Gallons: 1000

Tank Location: UNDERGROUND
Substance: Vehicular diesel
Content Description: Vehicular Diesel
Install Date: Not reported
Status: Removed
Status Date: Not reported

Construction:

Construction Category: Not reported Construction Description: Not reported

Monitoring:

Petro Monitoring Category: Not reported Monitoring Description: Not reported

Piping:

Piping Category: Not reported Piping Description: Not reported

Direction
Distance
Distance (ft.)

Distance (ft.)

Elevation Site

EDR ID Number

Database(s)

EPA ID Number

O56 CAVALIER PRODUCTS INC ALACHUA CO. FL U000131128

WNW 404 S MAIN ST LUST N/A
1/4-1/2 GAINESVILLE, FL 32601 UST

1/4-1/2 GAINESVILLE, FL 32601 2150 ft.

Site 2 of 3 in cluster O

Relative:

Higher ALACHUA CO. FL:
ACEPD Number: 0504-00

Actual: Class: Regulated Hazardous Materials Facilities

163 ft. Close Date: 09/30/1993

Tanks: Not reported Last Inspection Dt8/9/1993

ACEPD Number: 0504-10

Class: Exempt Facilities - No Hazardous Materials Stored Onsite Or Development Review Projects

Close Date: Not reported Tanks: Not reported Last Inspection DtNot reported

ACEPD Number: 0504-20

Class: Regulated Hazardous Materials Facilities

Close Date: 05/30/1998
Tanks: Not reported
Last Inspection Dt9/8/1998

LUST:

Region: STATE
Datum: 8841694
2nd Facility Addr: Not reported
District: Northeast District

Facility Status: CLOSED

Facility Type: C - Fuel user/Non-retail - Operator: CAVALIER PRODUCTS, INC.

Facility Phone: (904) 733-6191 Name Update: 05-31-2005 Address Update: Not reported

Lat/Long (dms): 29 38 53.4944 / 82 19 30.5561

Feature: Not reported
Method: UNVR
Datum: 0
Section: Not reported
Township: Not reported
Range: Not reported
Score When Ranked: 75

Score Effective Date: 11-08-2005

Score When Ranked: 9
Facility Cleanup Rank: 11086
Related Party ID: 46832

Related Party Role: FACILITY OWNER

Related Party Begin: 01-06-1998

Related Party: GHAHDARIJANI, MOHAMMAD R

Related Party Addr: 404 S MAIN ST Related Party Addr 2: Not reported

Related Party City, St, Zip: GAINESVILLE, FL 32601

Related Prty Contact: Not reported Related Party Phone: Not reported RP Bad Address: Not reported

Facscore:

Direction
Distance
Distance (ft.)

Distance (ft.)

Elevation Site

EDR ID Number

EPA ID Number

CAVALIER PRODUCTS INC (Continued)

U000131128

Highest current score: 79 11/8/2005 Score Effective Date: Discharge Score Effective: 11/8/2005 29 Lat dd: Lat mm: 38 53.4944 Lat ss: Long dd: 82 Long mm: 19 Long ss: 30.5561 CLOSED Facility Status:

Facility Type: C - Fuel user/Non-retail

Facility Cleanup Status: ONGO Srp Stcm Related Party Id: 55462

Fprtc FacParty Related Type Id: PROPERTY OWNER

Contact: Not reported

Contact Company: GHAHDARIJANI, FELOR
Contact Address: 4665 NW 24TH BLVD
Contact City: GAINESVILLE

Contact Stat: FL
Contact Zip: 32605
Phone: Not reported

Bad Address Ind: N

District: NED
Facility ID: 8841694
Discharge Date: 06-26-1988
Pct Discharge Combined With: Not reported

Cleanup Required: R - CLEANUP REQUIRED

Discharge Cleanup Status: RA - RA ONGOING

Disch Cleanup Status Dt: 08-15-2003
Cleanup Work Status: ACTIVE
Information Source: E - EDI
Other Source Description: Not reported

Eligibility Indicator: E

Site Manager: KUCHIBHOTL_P
Site Mgr End Date: Not reported

Tank Office: PCLP1 - Alachua County

Score When Ranked: 79
Score Effective Date: 11-08-2005
Facility Cleanup Rank: 11086
District: NED
Facility ID: 8841694
Discharge Date: 06-26-1988
Pct Discharge Combined With: Not reported

Cleanup Required: R - CLEANUP REQUIRED Discharge Cleanup Status: RA - RA ONGOING

Disch Cleanup Status Dt: 08-15-2003
Cleanup Work Status: ACTIVE
Information Source: E - EDI
Other Source Description: Not reported
Application Received Dt: 06-30-1988

Cleanup Program: E - EARLY DETECTION INCENTIVE

Eligibility Status: E - ELIGIBLE
Elig Status Date: 10-26-1988
Letter Of Intent Dt: Not reported
Elig Letter Sent: 10-26-1988

Redetermined: No

Direction
Distance
Distance (ft.)

Distance (ft.)

Elevation Site

EDR ID Number

EPA ID Number

CAVALIER PRODUCTS INC (Continued)

U000131128

Inspection Date: 08-26-1988
Site Manager: KUCHIBHOTL_P
Site Mgr End Date: Not reported

Tank Office: PCLP1 - Alachua County

Score When Ranked: 79

Score Effective Date: 11-08-2005 Facility Cleanup Rank: 11086 Deductible Amount: Not reported Deductible Paid To Date: \$0.00 Co-Pay Amount: Not reported Co-Pay Paid To Date: \$0.00 Not reported Cap Amount: District: NED Facility ID: 8841694 Discharge Date: 06-26-1988 Pct Discharge Combined With: Not reported

Cleanup Required: R - CLEANUP REQUIRED
Discharge Cleanup Status: RA - RA ONGOING

Disch Cleanup Status Dt: 08-15-2003
Cleanup Work Status: ACTIVE
Information Source: E - EDI
Other Source Description: Not reported
Elig Indicator: E - ELIGIBLE
Site Manager: KUCHIBHOTL_P
Site Mgr End Date: Not reported

Tank Office: PCLP1 - Alachua County

Score When Ranked: 79

Score Effective Date: 11-08-2005
Facility Cleanup Rank: 11086
Contaminated Drinking Wells: 0
Contaminated Monitoring Well: Yes
Contaminated Soil: Yes
Contaminated Surface Water: No
Contaminated Ground Water: Yes

Pollutant: Z - OTHER NON REGULATED

Pollutant Other Description:

Gallons Discharged:

District:

Facility ID:

Not reported
Not reported
NED
8841694
Facility Status:

CLOSED

Facility Type: C - Fuel user/Non-retail - Fuel user/Non-retail

Score When Ranked: 79

Discharge Date: 06-26-1988
Pct Discharge Combined With: Not reported

Cleanup Required: R - CLEANUP REQUIRED Discharge Cleanup Status: RA - RA ONGOING

Disch Cleanup Status Dt: 08-15-2003
Cleanup Work Status: ACTIVE
Eligibility Indicator: E

Site Manager: KUCHIBHOTL_P
Site Mgr End Date: Not reported

Tank Office: PCLP1 - Alachua County

SR Task ID: 8162 SR Cleanup Responsible: ST - STATE

SR Funding Elig Type: -

SR Actual Cost: Not reported SR Actual Completion Date: Not reported

Direction Distance Distance (ft.)

EDR ID Number Elevation Site Database(s) **EPA ID Number**

CAVALIER PRODUCTS INC (Continued)

U000131128

SR Payment Date: Not reported SR Oral Date: Not reported SR Written Date: Not reported Soil Removal: Not reported

Free Product Removal: Yes

Soil Tonnage Removed: Not reported Not reported Soil Treatment: Other Treatment: Not reported SR Alt Procedure Recieved: Not reported SR Alt Procedure Status: Not reported SR Alt Procedure Status Date: Not reported SR Alt Procedure Comments: Not reported SA ID: 8163

SA Cleanup Responsible: LP - LOCAL PROGRAM

SA Funding Elig Type:

SA Actual Cost: Not reported SA Actual Completion Date: 09-15-1992 SA Payment Date: Not reported RAP Task ID: 8164

RAP Cleanup Responsible ID: LP - LOCAL PROGRAM

RAP Funding Elig Type:

RAP Actual Cost: Not reported RAP Actual Completion Date: Not reported **RAP Payment Date:** Not reported RAP Last Order Approved: Not reported RA Task ID: 8165 RA Cleanup Responsible: ST - STATE

RA Funding Elig Type:

Ra Years to Complete: Not reported RA Actual Cost: Not reported

SRC Action Type:

SRC Submit Date: Not reported SRC Review Date: Not reported

SRC Completion Status:

SRC Completion Status Dt: Not reported SRC Issue Date: Not reported SRC Comment: Not reported

UST:

Facility ID: 8841694 Facility Phone: (904) 733-6191 Facility Status: CLOSED

Facility Type: Fuel User / Non-retail Type Description: Fuel user/Non-retail

DEP Contrctr Own: No

29 39 0 / 82 19 31 Lat/Long (dms):

Positioning Method: **UNVR**

Tank Id: Vessel Indicator: TANK Gallons: 888

UNDERGROUND Tank Location: Substance: Unknown/Not reported Content Description: Unknown/Not Reported

Install Date: Not reported Status: Removed Status Date: Not reported

Direction
Distance
Distance (ft.)

Distance (ft.)

Elevation Site

EDR ID Number

EPA ID Number

CAVALIER PRODUCTS INC (Continued)

U000131128

Construction:

Construction Category: Not reported Construction Description: Not reported

Monitoring:

Petro Monitoring Category: Not reported Monitoring Description: Not reported

Piping:

Piping Category: Not reported Piping Description: Not reported

 057
 TENNECO #7408
 ALACHUA CO. FL U001340160

 WNW
 403 S MAIN ST LUST N/A

 1/4-1/2
 GAINESVILLE, FL 32601
 UST

2156 ft.

Site 3 of 3 in cluster O

Relative: Higher ALACHUA CO. FL:

ACEPD Number: 0163

Actual: Class: Exempt Facilities - No Hazardous Materials Stored Onsite Or Development Review Projects

163 ft. Close Date: Not reported Tanks: Not reported

Tanks: Not reported Last Inspection DtNot reported

LUST:

STATE Region: Datum: 8500291 2nd Facility Addr: Not reported Northeast District District: CLOSED Facility Status: Facility Type: A - Retail Station -Operator: **TOC RETAIL** Facility Phone: (904) 375-0086 Name Update: Not reported Address Update: Not reported

Lat/Long (dms): 29 38 53.2764 / 82 19 28.811

Feature: Not reported Method: UNVR Datum: 0

Section: Not reported
Township: Not reported
Range: Not reported
Score When Ranked: 79

Score Effective Date: 11-08-2005 Score When Ranked: 10 Facility Cleanup Rank: 8533 Related Party ID: 38096

Related Party Role: ACCOUNT OWNER

Related Party Begin: 04-09-1996

Related Party: E Z SERVE CONVENIENCE STORES INC Related Party Addr: 1136 ZION CHURCH RD BLDG B #130

Related Party Addr 2: ATTN: TITAN MGMT GROUP
Related Party City,St,Zip: BRASELTON, GA 30517
Related Prty Contact: DUSTIN R RUSCH

Direction
Distance
Distance (ft.)

Distance (ft.)

Elevation Site

EDR ID Number

EPA ID Number

TENNECO #7408 (Continued)

U001340160

Related Party Phone: (868) 848-2887

RP Bad Address: No

Facscore:

Facility Type:

Highest current score: 79 11/8/2005 Score Effective Date: 11/8/2005 Discharge Score Effective: Lat dd: 29 38 Lat mm: Lat ss: 53.2764 Long dd: 82 Long mm: 19 28.811 Long ss: CLOSED Facility Status:

Facility Cleanup Status: ONGO Srp Stcm Related Party Id: 38096

Fprtc FacParty Related Type Id: ACCOUNT OWNER Contact: DUSTIN R RUSCH

Contact Company: E Z SERVE CONVENIENCE STORES INC Contact Address: E Z SERVE CONVENIENCE STORES INC CONTACT ADDRESS INC

A - Retail Station

Contact City: BRASELTON

 Contact Stat:
 GA

 Contact Zip:
 30517

 Phone:
 8688482887

Bad Address Ind: N

Highest current score: 79 Score Effective Date: 11/8/2005 Discharge Score Effective: 11/8/2005 Lat dd: 29 Lat mm: 38 Lat ss: 53.2764 Long dd: 82 19 Long mm: Long ss: 28.811 Facility Status: CLOSED Facility Type: A - Retail Station Facility Cleanup Status: **ONGO**

Srp Stcm Related Party Id: 55796

Fprtc FacParty Related Type Id:PROPERTY OWNER

Contact: ED SCHAPER W/ EL PASO PIPELINE

Contact Company: ST FRANCIS HOUSE INC

Contact Address: 413 S MAIN ST Contact City: GAINESVILLE

 Contact Stat:
 FL

 Contact Zip:
 32604

 Phone:
 7134202753

Bad Address Ind: N

District: NED
Facility ID: 8500291
Discharge Date: 02-24-1986
Pct Discharge Combined With: Not reported

Cleanup Required: R - CLEANUP REQUIRED

Discharge Cleanup Status: RA - RA ONGOING

Disch Cleanup Status Dt: 10-24-2005 Cleanup Work Status: ACTIVE

Direction
Distance
Distance (ft.)

Distance (ft.)

Elevation Site

EDR ID Number

EPA ID Number

TENNECO #7408 (Continued)

U001340160

Information Source: E - EDI
Other Source Description: Not reported

Eligibility Indicator: E

Site Manager: KUCHIBHOTL_P
Site Mgr End Date: Not reported

Tank Office: PCLP1 - Alachua County

Score When Ranked: 79

Score Effective Date: 11-08-2005
Facility Cleanup Rank: 8533
District: NED
Facility ID: 8500291
Discharge Date: 02-24-1986
Pct Discharge Combined With: Not reported

Cleanup Required: R - CLEANUP REQUIRED Discharge Cleanup Status: RA - RA ONGOING

Disch Cleanup Status Dt: 10-24-2005
Cleanup Work Status: ACTIVE
Information Source: E - EDI
Other Source Description: Not reported
Application Received Dt: 07-21-1986

Cleanup Program: E - EARLY DETECTION INCENTIVE

Eligibility Status: E - ELIGIBLE
Elig Status Date: 10-19-1987
Letter Of Intent Dt: 07-21-1986
Elig Letter Sent: 10-19-1987
Redetermined: No.

Redetermined: No
Inspection Date: 01-20-1987
Site Manager: KUCHIBHOTL_P
Site Mgr End Date: Not reported

Tank Office: PCLP1 - Alachua County

Score When Ranked: 79

Score Effective Date: 11-08-2005 Facility Cleanup Rank: 8533 **Deductible Amount:** Not reported Deductible Paid To Date: \$0.00 Co-Pay Amount: Not reported Co-Pay Paid To Date: \$0.00 Cap Amount: Not reported District: **NED** Facility ID: 8500291 Discharge Date: 02-24-1986 Pct Discharge Combined With: Not reported

Cleanup Required: R - CLEANUP REQUIRED
Discharge Cleanup Status: RA - RA ONGOING

Disch Cleanup Status Dt: 10-24-2005
Cleanup Work Status: ACTIVE
Information Source: E - EDI
Other Source Description: Not reported
Elig Indicator: E - ELIGIBLE
Site Manager: KUCHIBHOTL_P
Site Mgr End Date: Not reported

Tank Office: PCLP1 - Alachua County

Score When Ranked: 79
Score Effective Date: 11-08-2005
Facility Cleanup Rank: 8533
Contaminated Drinking Wells: 0
Contaminated Monitoring Well: Yes

Direction
Distance
Distance (ft.)

Distance (ft.)

Elevation Site

EDR ID Number

EPA ID Number

EPA ID Number

TENNECO #7408 (Continued) U001340160

Contaminated Soil: Yes
Contaminated Surface Water: No
Contaminated Ground Water: Yes

Pollutant: P - GENERIC GASOLINE

Pollutant Other Description: Not reported Sallons Discharged: Not reported District: NED Facility ID: 8500291 Facility Status: CLOSED

Facility Type: A - Retail Station - Retail Station

Score When Ranked: 79
Discharge Date: 02-24-1986
Pct Discharge Combined With: Not reported

Cleanup Required: R - CLEANUP REQUIRED Discharge Cleanup Status: RA - RA ONGOING

Disch Cleanup Status Dt: 10-24-2005
Cleanup Work Status: ACTIVE
Eligibility Indicator: E

Site Manager: KUCHIBHOTL_P
Site Mgr End Date: Not reported

Tank Office: PCLP1 - Alachua County

SR Task ID: 8622

SR Cleanup Responsible: RP - RESPONSIBLE PARTY

SR Funding Elig Type:

SR Actual Cost:

SR Actual Completion Date:

SR Payment Date:

SR Oral Date:

SR Written Date:

SR Written Date:

Not reported

Not reported

Not reported

Not reported

Yes

Free Product Removal:

Yes

Soil Tonnage Removed: Not reported Soil Treatment: Not reported Not reported Other Treatment: SR Alt Procedure Recieved: Not reported SR Alt Procedure Status: Not reported SR Alt Procedure Status Date: Not reported SR Alt Procedure Comments: Not reported SA ID: 8623

SA Cleanup Responsible: - SA Funding Elig Type: -

SA Actual Cost:
SA Actual Completion Date:
Not reported
09-01-1986
SA Payment Date:
11-09-1990

RAP Task ID: 8624

RAP Cleanup Responsible ID: RP - RESPONSIBLE PARTY

RAP Funding Elig Type:

RAP Actual Cost:

RAP Actual Completion Date:

RAP Payment Date:

RAP Last Order Approved:

RAP Task ID:

Not reported

08-29-1986

11-09-1990

8/29/1986

8625

RA Cleanup Responsible: RP - RESPONSIBLE PARTY

RA Funding Elig Type:

Ra Years to Complete: Not reported RA Actual Cost: \$152,165.10

SRC Action Type: -

Direction
Distance
Distance (ft.)

Distance (ft.)

Elevation Site

EDR ID Number

EPA ID Number

TENNECO #7408 (Continued)

U001340160

SRC Submit Date: Not reported SRC Review Date: Not reported

SRC Completion Status: -

SRC Completion Status Dt: Not reported SRC Issue Date: Not reported SRC Comment: Not reported

UST:

Facility ID: 8500291
Facility Phone: (904) 375-0086
Facility Status: CLOSED
Facility Type: Retail Station
Type Description: Retail Station

DEP Contrctr Own: No

Lat/Long (dms): 29 38 50 / 82 19 30

Positioning Method: UNVR

Owner:

Owner Id: 38096

Owner Name: E Z SERVE CONVENIENCE STORES INC
Owner Address: 1136 ZION CHURCH RD BLDG B #130

Owner Address 2: ATTN: TITAN MGMT GROUP
Owner City,St,Zip: BRASELTON, GA 30517
Owner Contact: DUSTIN R RUSCH
Owner Phone: (868) 848-2887

Tank ld: 1 Vessel Indicator: TANK Gallons: 4000

Tank Location: UNDERGROUND

Substance: Gasohol
Content Description: Gasohol
Install Date: Not reported
Status: Removed
Status Date: Not reported

Construction:

Construction Category: Not reported Construction Description: Not reported

Monitoring:

Petro Monitoring Category: Not reported Monitoring Description: Not reported

Piping:

Piping Category: Not reported Piping Description: Not reported

Tank ld: 2 Vessel Indicator: TANK Gallons: 4000

Tank Location: UNDERGROUND

Substance: Gasohol
Content Description: Gasohol
Install Date: Not reported

Direction
Distance
Distance (ft.)
Elevation Site

Distance (ft.)

Elevation Site

EDR ID Number

EPA ID Number

TENNECO #7408 (Continued)

U001340160

Status: Removed Status Date: Not reported

Construction:

Construction Category: Not reported Construction Description: Not reported

Monitoring:

Petro Monitoring Category: Not reported Monitoring Description: Not reported

Piping:

Piping Category: Not reported Piping Description: Not reported

Tank Id: 3 Vessel Indicator: TANK Gallons: 4000

Tank Location: UNDERGROUND

Substance: Gasohol
Content Description: Gasohol
Install Date: Not reported
Status: Removed
Status Date: Not reported

Construction:

Construction Category: Not reported Construction Description: Not reported

Monitoring:

Petro Monitoring Category: Not reported Monitoring Description: Not reported

Piping:

Piping Category: Not reported Piping Description: Not reported

Tank Id: 4
Vessel Indicator: TANK
Gallons: 10000

Tank Location: UNDERGROUND
Substance: Leaded gas
Content Description: Leaded Gas
Install Date: Not reported
Status: Removed
Status Date: Not reported

Construction:

Construction Category: Not reported Construction Description: Not reported

Monitoring:

Petro Monitoring Category: Not reported Monitoring Description: Not reported

Direction
Distance
Distance (ft.)

Distance (ft.)

Elevation Site

EDR ID Number

EPA ID Number

EPA ID Number

TENNECO #7408 (Continued)

Piping:

Piping Category: Not reported Piping Description: Not reported

P58 GATE #112 LUST U001340069
NNE 905 E UNIVERSITY AVE UST N/A

NNE 905 E UNIVERSITY AVE 1/4-1/2 GAINESVILLE, FL 32601 2174 ft.

Site 1 of 5 in cluster P

Relative: Higher

LUST:

Region: STATE

Actual: Datum: 8500121

165 ft. 2nd Facility Addr: Not reported
District: Northeast District

Facility Status: CLOSED

Facility Type: A - Retail Station Operator: GATE PETROLEUM CO
Facility Phone: (904) 737-7220

Name Update: Not reported Address Update: Not reported

Lat/Long (dms): 29 39 5.6434 / 82 18 51.559

Feature: Not reported Method: UNVR Datum: 0

Section: Not reported
Township: Not reported
Range: Not reported
Score When Ranked: 32

Score Effective Date: 11-14-2005 Score When Ranked: 28 Facility Cleanup Rank: 6567 Related Party ID: 8149

Related Party Role: ACCOUNT OWNER

Related Party Begin: 07-01-1985

Related Party: GATE PETROLEUM CO

Related Party Addr: PO BOX 23627
Related Party Addr 2: Not reported

Related Party City, St, Zip: JACKSONVILLE, FL 32241 3627

Related Prty Contact: ELLYN CAVIN Related Party Phone: (904) 737-7220

RP Bad Address: No

Facscore:

Highest current score: 32

Score Effective Date: 11/14/2005 Discharge Score Effective: 11/14/2005

Lat dd: 29 Lat mm: 39 Lat ss: 5.6434 Long dd: 82 Long mm: 18 Long ss: 51.559 Facility Status: **CLOSED** A - Retail Station Facility Type:

Facility Cleanup Status: ONGO Srp Stcm Related Party Id: 8149 U001340160

Direction
Distance
Distance (ft.)

Distance (ft.)

Elevation Site

EDR ID Number

EPA ID Number

GATE #112 (Continued) U001340069

Fprtc FacParty Related Type Id:ACCOUNT OWNER
Contact: ELLYN CAVIN
Contact Company: GATE PETROLEUM CO

Contact Address: PO BOX 23627

Contact City: JACKSONVILLE
Contact Stat: FL
Contact Zip: 32241
Phone: 9047377220

Bad Address Ind: N

Highest current score: 32

Score Effective Date: 11/14/2005 Discharge Score Effective: 11/14/2005

Lat dd: 29 Lat mm: 39 5.6434 Lat ss: 82 Long dd: Long mm: 18 Long ss: 51.559 Facility Status: CLOSED Facility Type: A - Retail Station **ONGO**

Facility Cleanup Status: ONGO Srp Stcm Related Party Id: 59183

Fprtc FacParty Related Type Id: PROPERTY OWNER

Contact: Not reported
Contact Company: KAMBIZ SIRVANI
Contact Address: 13230 NW 19TH PL
Contact City: GAINESVILLE

 Contact Stat:
 FL

 Contact Zip:
 32606

 Phone:
 3523189651

 Bad Address Ind:
 Not reported

District: NED
Facility ID: 8500121
Discharge Date: 04-01-1987
Pct Discharge Combined With: Not reported

Cleanup Required: R - CLEANUP REQUIRED

Discharge Cleanup Status: RA - RA ONGOING

Disch Cleanup Status Dt: 05-11-2001
Cleanup Work Status: ACTIVE
Information Source: E - EDI
Other Source Description: Not reported

Eligibility Indicator: E

Site Manager: LAGASSE_MD Site Mgr End Date: 10-15-2006

Tank Office: PCLP1 - Alachua County

Score When Ranked: 32
Score Effective Date: 11-14-2005
Facility Cleanup Rank: 6567
District: NED
Facility ID: 8500121
Discharge Date: 04-01-1987
Pct Discharge Combined With: Not reported

Cleanup Required: R - CLEANUP REQUIRED
Discharge Cleanup Status: RA - RA ONGOING

Disch Cleanup Status Dt: 05-11-2001

Direction
Distance
Distance (ft.)

Distance (ft.)

Elevation Site

EDR ID Number

EPA ID Number

EPA ID Number

GATE #112 (Continued) U001340069

Cleanup Work Status: ACTIVE
Information Source: E - EDI
Other Source Description: Not reported
Application Received Dt: 04-13-1987

Cleanup Program: E - EARLY DETECTION INCENTIVE

Eligibility Status: E - ELIGIBLE
Elig Status Date: 10-10-1988
Letter Of Intent Dt: 04-16-1987
Elig Letter Sent: 10-10-1988
Redetermined: No

 Inspection Date:
 08-30-1988

 Site Manager:
 LAGASSE_MD

 Site Mgr End Date:
 10-15-2006

Tank Office: PCLP1 - Alachua County

Score When Ranked: 32

Score Effective Date: 11-14-2005 Facility Cleanup Rank: 6567 Deductible Amount: Not reported Deductible Paid To Date: \$0.00 Co-Pay Amount: Not reported Co-Pay Paid To Date: \$0.00 Cap Amount: Not reported District: NED Facility ID: 8500121 Discharge Date: 04-01-1987 Pct Discharge Combined With: Not reported

Cleanup Required: R - CLEANUP REQUIRED Discharge Cleanup Status: RA - RA ONGOING

Discharge Cleanup Status:

Disch Cleanup Status Dt:

Cleanup Work Status:

Information Source:

Other Source Description:

Elig Indicator:

Site Manager:

Discharge Cleanup Status:

05-11-2001

ACTIVE

E - EDI

Not reported

E - ELIGIBLE

LAGASSE_MD

10-15-2006

Tank Office: PCLP1 - Alachua County

Score When Ranked: 32
Score Effective Date: 11-14-2005
Facility Cleanup Rank: 6567
Contaminated Drinking Wells: 0
Contaminated Monitoring Well: Yes
Contaminated Soil: Yes
Contaminated Surface Water: No
Contaminated Ground Water: No

Pollutant: A - LEADED GAS
Pollutant Other Description: Not reported
Gallons Discharged: Not reported
District: NED
Facility ID: 8500121
Discharge Date: 04-01-1987
Pct Discharge Combined With: Not reported

Cleanup Required: R - CLEANUP REQUIRED Discharge Cleanup Status: RA - RA ONGOING

Discharge Cleanup Status:

Disch Cleanup Status Dt:

Cleanup Work Status:

Information Source:

Other Source Description:

RA - RA ON
05-11-2001
ACTIVE
E - EDI
Not reported

Direction
Distance
Distance (ft.)

Distance (ft.)

Elevation Site

EDR ID Number

EPA ID Number

GATE #112 (Continued) U001340069

Elig Indicator: E - ELIGIBLE
Site Manager: LAGASSE_MD
Site Mgr End Date: 10-15-2006

Tank Office: PCLP1 - Alachua County

Score When Ranked: 32
Score Effective Date: 11-14-2005
Facility Cleanup Rank: 6567
Contaminated Drinking Wells: 0
Contaminated Monitoring Well: Yes
Contaminated Soil: Yes
Contaminated Surface Water: No
Contaminated Ground Water: No

Pollutant: B - UNLEADED GAS

Pollutant Other Description:

Gallons Discharged:

District:

Facility ID:

Not reported
Not reported
NED
8500121
Facility Status:

CLOSED

Facility Type: A - Retail Station - Retail Station

Score When Ranked: 32

Discharge Date: 04-01-1987
Pct Discharge Combined With: Not reported

Cleanup Required: R - CLEANUP REQUIRED
Discharge Cleanup Status: RA - RA ONGOING
Disch Cleanup Status Dt: 05-11-2001
Cleanup Work Status: ACTIVE
Eligibility Indicator: E

Eligibility Indicator: E
Site Manager: LAGASSE_MD
Site Mgr End Date: 10-15-2006

Tank Office: PCLP1 - Alachua County

SR Task ID: Not reported

SR Cleanup Responsible: SR Funding Elig Type: -

SR Actual Cost: Not reported SR Actual Completion Date: Not reported Not reported SR Payment Date: SR Oral Date: Not reported SR Written Date: Not reported Soil Removal: Not reported Not reported Free Product Removal: Not reported Soil Tonnage Removed: Not reported Soil Treatment: Other Treatment: Not reported SR Alt Procedure Recieved: Not reported SR Alt Procedure Status: Not reported SR Alt Procedure Status Date: Not reported SR Alt Procedure Comments: Not reported

SA ID: 8864

SA Cleanup Responsible: RP - RESPONSIBLE PARTY

SA Funding Elig Type:

 SA Actual Cost:
 \$39,834.05

 SA Actual Completion Date:
 12-11-1989

 SA Payment Date:
 05-28-1992

 RAP Task ID:
 8865

RAP Cleanup Responsible ID: RP - RESPONSIBLE PARTY

RAP Funding Elig Type:

RAP Actual Cost: \$20,379.23

Direction
Distance
Distance (ft.)

Distance (ft.)

Elevation Site

EDR ID Number

EPA ID Number

GATE #112 (Continued) U001340069

RAP Actual Completion Date: Not reported RAP Payment Date: 02-23-1993 RAP Last Order Approved: 10/12/1990 RA Task ID: 8866

RA Cleanup Responsible: RP - RESPONSIBLE PARTY

RA Funding Elig Type: -

Ra Years to Complete: Not reported RA Actual Cost: \$114,776.48

SRC Action Type: -

SRC Submit Date: Not reported SRC Review Date: Not reported

SRC Completion Status: -

SRC Completion Status Dt: Not reported SRC Issue Date: Not reported SRC Comment: Not reported

UST:

Facility ID: 8500121
Facility Phone: (904) 737-7220
Facility Status: CLOSED
Facility Type: Retail Station
Type Description: Retail Station

DEP Contrctr Own: No

Lat/Long (dms): 29 39 5 / 82 18 53

Positioning Method: UNVR

Owner:

Owner Id: 8149

Owner Name: GATE PETROLEUM CO

Owner Address: PO BOX 23627 Owner Address 2: Not reported

Owner City,St,Zip: JACKSONVILLE, FL 32241

Owner Contact: ELLYN CAVIN
Owner Phone: (904) 737-7220

Tank ld: 1
Vessel Indicator: TANK
Gallons: 4000

Tank Location: UNDERGROUND
Substance: Leaded gas
Content Description: Leaded Gas
Install Date: 01-JUL-1969
Status: Removed
Status Date: 30-APR-1987

Construction:

Construction Category: Not reported Construction Description: Not reported

Monitoring:

Petro Monitoring Category: Not reported Monitoring Description: Not reported

Piping:

Piping Category: Not reported Piping Description: Not reported

Direction
Distance
Distance (ft.)

Distance (ft.)

Elevation Site

EDR ID Number

EPA ID Number

GATE #112 (Continued)

Tank Id: 2 Vessel Indicator: TANK Gallons: 4000

Tank Location: UNDERGROUND
Substance: Leaded gas
Content Description: Leaded Gas
Install Date: 01-JUL-1969
Status: Removed
Status Date: 30-APR-1987

Construction:

Construction Category: Not reported Construction Description: Not reported

Monitoring:

Petro Monitoring Category: Not reported Monitoring Description: Not reported

Piping:

Piping Category: Not reported Piping Description: Not reported

Tank ld: 3 Vessel Indicator: TANK Gallons: 4000

Tank Location: UNDERGROUND
Substance: Leaded gas
Content Description: Leaded Gas
Install Date: 01-JUL-1969
Status: Removed
Status Date: 30-APR-1987

Construction:

Construction Category: Not reported Construction Description: Not reported

Monitoring:

Petro Monitoring Category: Not reported Monitoring Description: Not reported

Piping:

Piping Category: Not reported Piping Description: Not reported

Tank Id: 4
Vessel Indicator: TANK
Gallons: 4000

Tank Location: UNDERGROUND
Substance: Unleaded gas
Content Description: Unleaded Gas
Install Date: 01-JUL-1969
Status: Removed
Status Date: 30-APR-1987

U001340069

Direction
Distance
Distance (ft.)
Elevation Site

Distance (ft.)

Elevation Site

EDR ID Number

EPA ID Number

GATE #112 (Continued) U001340069

Construction:

Construction Category: Not reported Construction Description: Not reported

Monitoring:

Petro Monitoring Category: Not reported Monitoring Description: Not reported

Piping:

Piping Category: Not reported Piping Description: Not reported

Tank Id: 5
Vessel Indicator: TANK
Gallons: 4000

Tank Location: UNDERGROUND
Substance: Unleaded gas
Content Description: Unleaded Gas
Install Date: 01-JUL-1969
Status: Removed
Status Date: 30-APR-1987

Construction:

Construction Category: Not reported Construction Description: Not reported

Monitoring:

Petro Monitoring Category: Not reported Monitoring Description: Not reported

Piping:

Piping Category: Not reported Piping Description: Not reported

Tank Id: 6
Vessel Indicator: TANK
Gallons: 4000

Tank Location: UNDERGROUND Substance: Kerosene Content Description: Install Date: 01-JUL-1969 Status: Removed Status Date: 30-APR-1987

Construction:

Construction Category: Not reported Construction Description: Not reported

Monitoring:

Petro Monitoring Category: Not reported Monitoring Description: Not reported

Direction Distance Distance (ft.)

EDR ID Number Elevation Site Database(s) **EPA ID Number**

GATE #112 (Continued) U001340069

Piping:

Piping Category: Not reported Piping Description: Not reported

7 Tank Id: Vessel Indicator: **TANK** Gallons: 4000

Tank Location: **UNDERGROUND** Substance: Kerosene Kerosene Content Description: 01-JUL-1969 Install Date: Status: Removed Status Date: 30-APR-1987

Construction:

Construction Category: Not reported Construction Description: Not reported

Monitoring:

Petro Monitoring Category: Not reported Monitoring Description: Not reported

Piping:

Piping Category: Not reported Piping Description: Not reported

P59 **EDS BEVERAGE MART**

NNE 904 E UNIVERSITY AVE 1/4-1/2 GAINESVILLE, FL 32601 ALACHUA CO. FL U001340061 **LUST** N/A **UST**

2174 ft.

Site 2 of 5 in cluster P

Relative: Higher

ALACHUA CO. FL:

ACEPD Number: 0062-00 Actual: Class: Exempt Facilities - No Hazardous Materials Stored Onsite Or Development Review Projects

165 ft. Not reported Close Date:

Not reported Tanks: Last Inspection Dt3/17/1992

ACEPD Number: 0062-01

Class: Exempt Facilities - No Hazardous Materials Stored Onsite Or Development Review Projects

Close Date: Not reported Tanks: Not reported Last Inspection Dt3/4/1996

LUST:

Region: STATE 8500108 Datum: 2nd Facility Addr: Not reported District: Northeast District

Facility Status: CLOSED

Facility Type: A - Retail Station -Operator: UNITED FUELS CORP

Facility Phone: (904) 378-5333

Direction
Distance
Distance (ft.)

Distance (ft.)

Elevation Site

EDR ID Number

Database(s)

EPA ID Number

EDS BEVERAGE MART (Continued)

Name Update: Not reported Address Update: Not reported

Lat/Long (dms): 29 39 7.6584 / 82 18 51.9371

Feature: Not reported Method: UNVR
Datum: 0
Section: 027
Township: 009
Range: 020
Score When Ranked:

Score When Ranked: 85
Score Effective Date: 05-06-1999
Score When Ranked: Not reported
Facility Cleanup Rank: Not reported

Related Party ID: 22608

Related Party Role: ACCOUNT OWNER

Related Party Begin: 04-22-1991

Related Party: UNITED FUELS CORP

Related Party Addr: PO BOX 5849
Related Party Addr 2: Not reported

Related Party City, St, Zip: GAINESVILLE, FL 32602 5849

Related Prty Contact: JOEL CONSTANTINO
Related Party Phone: (904) 378-5333
RP Bad Address: No

District: NED
Facility ID: 8500108
Discharge Date: 12-18-1986
Pct Discharge Combined With: Not reported

Cleanup Required: R - CLEANUP REQUIRED

Discharge Cleanup Status: SRCR - SRCR COMPLETE

Disch Cleanup Status Dt: 12-19-2003
Cleanup Work Status: COMPLETED
Information Source: E - EDI
Other Source Description: Not reported

Eligibility Indicator: E

Site Manager: CROWDER_RL Site Mgr End Date: 12-19-2003

Tank Office: PCLP1 - Alachua County

Score When Ranked: 85
Score Effective Date: 05-06-1999
Facility Cleanup Rank: Not reported
District: NED
Facility ID: 8500108
Discharge Date: 12-18-1986
Pct Discharge Combined With: Not reported

Cleanup Required: R - CLEANUP REQUIRED Discharge Cleanup Status: R - CLEANUP REQUIRED SRCR - SRCR COMPLETE

Disch Cleanup Status Dt: 12-19-2003
Cleanup Work Status: COMPLETED
Information Source: E - EDI
Other Source Description: Not reported
Application Received Dt: 12-19-1986

Cleanup Program: E - EARLY DETECTION INCENTIVE

Eligibility Status: E - ELIGIBLE
Elig Status Date: 10-10-1988
Letter Of Intent Dt: 12-19-1986
Elig Letter Sent: 10-10-1988

Redetermined: No

U001340061

Direction
Distance
Distance (ft.)

Distance (ft.)

Elevation Site

EDR ID Number

EPA ID Number

EDS BEVERAGE MART (Continued)

U001340061

Inspection Date: 02-12-1987
Site Manager: CROWDER_RL
Site Mgr End Date: 12-19-2003

Tank Office: PCLP1 - Alachua County

Score When Ranked: 85

Score Effective Date: 05-06-1999 Facility Cleanup Rank: Not reported Deductible Amount: Not reported Deductible Paid To Date: \$0.00 Co-Pay Amount: Not reported Co-Pay Paid To Date: \$0.00 Cap Amount: Not reported District: NED Facility ID: 8500108 Discharge Date: 12-18-1986 Pct Discharge Combined With: Not reported

Cleanup Required: R - CLEANUP REQUIRED
Discharge Cleanup Status: SRCR - SRCR COMPLETE

Disch Cleanup Status Dt: 12-19-2003
Cleanup Work Status: COMPLETED
Information Source: E - EDI
Other Source Description: Not reported
Elig Indicator: E - ELIGIBLE
Site Manager: CROWDER_RL
Site Mgr End Date: 12-19-2003

Tank Office: PCLP1 - Alachua County

Score When Ranked: 85

Score Effective Date: 05-06-1999
Facility Cleanup Rank: Not reported

Contaminated Drinking Wells: 0
Contaminated Monitoring Well: Yes
Contaminated Soil: Yes
Contaminated Surface Water: No
Contaminated Ground Water: Yes

Pollutant: Z - OTHER NON REGULATED

Pollutant Other Description: Not reported Gallons Discharged: Not reported District: NED Facility ID: 8500108 Facility Status: CLOSED

Facility Type: A - Retail Station - Retail Station

Score When Ranked: 85

Discharge Date: 12-18-1986
Pct Discharge Combined With: Not reported

Cleanup Required: R - CLEANUP REQUIRED
Discharge Cleanup Status: SRCR - SRCR COMPLETE

Disch Cleanup Status Dt: 12-19-2003 Cleanup Work Status: COMPLETED

Eligibility Indicator: E

Site Manager: CROWDER_RL
Site Mgr End Date: 12-19-2003

Tank Office: PCLP1 - Alachua County

SR Task ID: Not reported

SR Cleanup Responsible: - SR Funding Elig Type: -

SR Actual Cost: Not reported SR Actual Completion Date: Not reported

Direction
Distance
Distance (ft.)

Distance (ft.)

Elevation Site

EDR ID Number

EPA ID Number

EDS BEVERAGE MART (Continued)

U001340061

SR Payment Date: Not reported SR Oral Date: Not reported SR Written Date: Not reported Soil Removal: Not reported Free Product Removal: Not reported Soil Tonnage Removed: Not reported Soil Treatment: Not reported Other Treatment: Not reported SR Alt Procedure Recieved: Not reported SR Alt Procedure Status: Not reported SR Alt Procedure Status Date: Not reported SR Alt Procedure Comments: Not reported SA ID: 8895

SA Cleanup Responsible: RP - RESPONSIBLE PARTY

SA Funding Elig Type:

SA Actual Cost:
SA Actual Completion Date:
SA Payment Date:
RAP Task ID:
Not reported
01-20-1989
06-11-1990
8896

RAP Cleanup Responsible ID: RP - RESPONSIBLE PARTY

RAP Funding Elig Type: -

RA Actual Cost: Not reported

SRC Action Type: SRCR - SITE REHABILITATION COMPLETION REPORT

 SRC Submit Date:
 10-21-2003

 SRC Review Date:
 11-24-2003

 SRC Completion Status:
 A - APPROVED

 SRC Completion Status Dt:
 12-19-2003

 SRC Issue Date:
 12-19-2003

 SRC Comment:
 Not reported

UST:

Facility ID: 8500108
Facility Phone: (904) 378-5333
Facility Status: CLOSED
Facility Type: Retail Station
Type Description: Retail Station

DEP Contrctr Own: No

Lat/Long (dms): 29 36 6 / 82 18 30

Positioning Method: UNVR

Owner:

Owner Id: 22608

Owner Name: UNITED FUELS CORP
Owner Address: PO BOX 5849

Owner Address 2: Not reported

Owner City,St,Zip: GAINESVILLE, FL 32602
Owner Contact: JOEL CONSTANTINO
Owner Phone: (904) 378-5333

Direction
Distance
Distance (ft.)

Distance (ft.)

Elevation Site

EDR ID Number

Database(s)

EPA ID Number

EDS BEVERAGE MART (Continued)

Tank ld:

Vessel Indicator: TANK Gallons: 4000

Tank Location: UNDERGROUND
Substance: Unleaded gas
Content Description: Unleaded Gas
Install Date: Not reported
Status: Removed
Status Date: 31-JUL-1990

Construction:

Construction Category: Not reported Construction Description: Not reported

Monitoring:

Petro Monitoring Category: Not reported Monitoring Description: Not reported

Piping:

Piping Category: Not reported Piping Description: Not reported

Tank Id: 2
Vessel Indicator: TANK
Gallons: 4000

Tank Location: UNDERGROUND
Substance: Unleaded gas
Content Description: Unleaded Gas
Install Date: Not reported
Status: Removed
Status Date: 31-JUL-1990

Construction:

Construction Category: Not reported Construction Description: Not reported

Monitoring:

Petro Monitoring Category: Not reported Monitoring Description: Not reported

Piping:

Piping Category: Not reported Piping Description: Not reported

Tank Id: 3 Vessel Indicator: TANK Gallons: 4000

Tank Location: UNDERGROUND
Substance: Unleaded gas
Content Description: Unleaded Gas
Install Date: Not reported
Status: Removed
Status Date: 31-JUL-1990

Direction
Distance
Distance (ft.)

Distance (ft.)

Elevation Site

EDR ID Number

EPA ID Number

EDS BEVERAGE MART (Continued)

U001340061

Construction:

Construction Category: Not reported Construction Description: Not reported

Monitoring:

Petro Monitoring Category: Not reported Monitoring Description: Not reported

Piping:

Piping Category: Not reported Piping Description: Not reported

Tank ld: 4
Vessel Indicator: TANK
Gallons: 4000

Tank Location: UNDERGROUND
Substance: Vehicular diesel
Content Description: Vehicular Diesel
Install Date: Not reported
Status: Removed
Status Date: 31-JUL-1990

Construction:

Construction Category: Not reported Construction Description: Not reported

Monitoring:

Petro Monitoring Category: Not reported Monitoring Description: Not reported

Piping:

Piping Category: Not reported Piping Description: Not reported

FLEET FUEL CENTER #2 ALACHUA CO. FL

P60 FLEET FUEL CENTER #2
NNE 905 E UNIVERSITY AVE
1/4-1/2 GAINESVILLE, FL 32601
2174 ft.

Site 3 of 5 in cluster P

Relative: Higher

ALACHUA CO. FL: ACEPD Number: 0070

Actual: Class: Exempt Facilities - No Hazardous Materials Stored Onsite Or Development Review Projects

165 ft. Close Date: Not reported

Close Date: Not reported Tanks: Not reported Last Inspection Dt:7/23/1993

LUST:

Region: STATE
Datum: 8500035
2nd Facility Addr: Not reported
District: Northeast District
Facility Status: CLOSED

U001340021

N/A

LUST

UST

Direction
Distance
Distance (ft.)

Distance (ft.)

Elevation Site

EDR ID Number

EPA ID Number

FLEET FUEL CENTER #2 (Continued)

Facility Type: A - Retail Station Operator: UNITED FUELS CORP
Facility Phone: (904) 378-5333

Name Update: Not reported Address Update: Not reported

Lat/Long (dms): 29 39 5.5443 / 82 18 51.4116

Feature: Not reported
Method: UNVR
Datum: 0
Section: 027
Township: 009
Range: 020

Score When Ranked: 85

Score Effective Date: 11-04-1997
Score When Ranked: Not reported
Facility Cleanup Rank: Not reported
Related Party ID: 22608

Related Party Role: ACCOUNT OWNER

Related Party Begin: 04-22-1991

Related Party: UNITED FUELS CORP

Related Party Addr: PO BOX 5849
Related Party Addr 2: Not reported

Related Party City, St, Zip: GAINESVILLE, FL 32602 5849
Related Prty Contact: JOEL CONSTANTINO

Related Party Phone: (904) 378-5333

RP Bad Address: No
District: NED
Facility ID: 8500035
Discharge Date: 08-30-1988
Pct Discharge Combined With: Not reported

Cleanup Required: R - CLEANUP REQUIRED Discharge Cleanup Status: SRCR - SRCR COMPLETE

Disch Cleanup Status Dt: 12-19-2003
Cleanup Work Status: COMPLETED
Information Source: E - EDI
Other Source Description: Not reported

Eligibility Indicator: E

Site Manager: CROWDER_RL
Site Mgr End Date: 12-19-2003

Tank Office: PCLP1 - Alachua County

Score When Ranked: 85

Score Effective Date: 11-04-1997
Facility Cleanup Rank: Not reported District: NED
Facility ID: 8500035
Discharge Date: 08-30-1988
Pct Discharge Combined With: Not reported

Cleanup Required: R - CLEANUP REQUIRED Discharge Cleanup Status: SRCR - SRCR COMPLETE

Disch Cleanup Status Dt: 12-19-2003
Cleanup Work Status: COMPLETED
Information Source: E - EDI
Other Source Description: Not reported
Application Received Dt: 09-02-1988

Cleanup Program: E - EARLY DETECTION INCENTIVE

Eligibility Status: E - ELIGIBLE Elig Status Date: 02-10-1989

Direction Distance Distance (ft.)

Distance (ft.)

Elevation Site

EDR ID Number

EPA ID Number

EPA ID Number

FLEET FUEL CENTER #2 (Continued)

U001340021

 Letter Of Intent Dt:
 09-02-1988

 Elig Letter Sent:
 02-10-1989

Redetermined: No

Inspection Date: 10-25-1988
Site Manager: CROWDER_RL
Site Mgr End Date: 12-19-2003

Tank Office: PCLP1 - Alachua County

Score When Ranked: 85

11-04-1997 Score Effective Date: Facility Cleanup Rank: Not reported **Deductible Amount:** Not reported Deductible Paid To Date: \$0.00 Co-Pay Amount: Not reported Co-Pay Paid To Date: \$0.00 Cap Amount: Not reported District: **NED** Facility ID: 8500035 Discharge Date: 08-30-1988 Pct Discharge Combined With: Not reported

Cleanup Required: R - CLEANUP REQUIRED
Discharge Cleanup Status: SRCR - SRCR COMPLETE

Disch Cleanup Status Dt: 12-19-2003
Cleanup Work Status: COMPLETED
Information Source: E - EDI
Other Source Description: Not reported
Elig Indicator: E - ELIGIBLE
Site Manager: CROWDER_RL
Site Mgr End Date: 12-19-2003

Tank Office: PCLP1 - Alachua County

Score When Ranked: 85
Score Effective Date: 11-04-1997
Facility Cleanup Rank: Not reported

Contaminated Drinking Wells: 0
Contaminated Monitoring Well: Yes
Contaminated Soil: Yes
Contaminated Surface Water: No
Contaminated Ground Water: Yes

Pollutant: A - LEADED GAS
Pollutant Other Description: Not reported
Gallons Discharged: Not reported
District: NED
Facility ID: 8500035
Discharge Date: 08-30-1988
Pct Discharge Combined With: Not reported

Cleanup Required: R - CLEANUP REQUIRED Discharge Cleanup Status: SRCR - SRCR COMPLETE

Disch Cleanup Status Dt:
Cleanup Work Status:
Information Source:
Other Source Description:
Elig Indicator:
Site Manager:
Site Mgr End Date:

12-19-2003
COMPLETED
E - EDI
Not reported
E - ELIGIBLE
CROWDER_RL
12-19-2003

Tank Office: PCLP1 - Alachua County

Score When Ranked: 85

Score Effective Date: 11-04-1997
Facility Cleanup Rank: Not reported

Direction
Distance
Distance (ft.)

Distance (ft.)

Elevation Site

EDR ID Number

EPA ID Number

EPA ID Number

FLEET FUEL CENTER #2 (Continued)

U001340021

Contaminated Drinking Wells: 0
Contaminated Monitoring Well: Yes
Contaminated Soil: Yes
Contaminated Surface Water: No
Contaminated Ground Water: Yes

Pollutant: K - KEROSENE
Pollutant Other Description: Not reported
Gallons Discharged: Not reported
District: NED
Facility ID: 8500035
Facility Status: CLOSED

Facility Type: A - Retail Station - Retail Station

Score When Ranked: 85

Discharge Date: 08-30-1988
Pct Discharge Combined With: Not reported

Cleanup Required: R - CLEANUP REQUIRED Discharge Cleanup Status: SRCR - SRCR COMPLETE

Disch Cleanup Status Dt: 12-19-2003 Cleanup Work Status: COMPLETED

Eligibility Indicator: E

Site Manager: CROWDER_RL
Site Mgr End Date: 12-19-2003

Tank Office: PCLP1 - Alachua County

SR Task ID: Not reported

SR Cleanup Responsible:

SR Funding Elig Type: -

SR Actual Cost: Not reported SR Actual Completion Date: Not reported SR Payment Date: Not reported Not reported SR Oral Date: SR Written Date: Not reported Soil Removal: Not reported Free Product Removal: Not reported Soil Tonnage Removed: Not reported Not reported Soil Treatment: Other Treatment: Not reported SR Alt Procedure Recieved: Not reported SR Alt Procedure Status: Not reported SR Alt Procedure Status Date: Not reported SR Alt Procedure Comments: Not reported SA ID: 8981

SA Cleanup Responsible: RP - RESPONSIBLE PARTY

SA Funding Elig Type:

 SA Actual Cost:
 \$47,168.00

 SA Actual Completion Date:
 01-20-1989

 SA Payment Date:
 06-11-1990

RAP Task ID: 8982

RAP Cleanup Responsible ID: RP - RESPONSIBLE PARTY

RAP Funding Elig Type:

RAP Actual Cost:

RAP Actual Completion Date:

RAP Payment Date:

RAP Last Order Approved:

RAT Task ID:

RAC Classius Responsible:

Not reported

12/8/1995

8983

RA Cleanup Responsible: RA Funding Elig Type: Ra Years to Complete: 5

Direction
Distance
Distance (ft.)

Distance (ft.)

Elevation Site

EDR ID Number

EPA ID Number

FLEET FUEL CENTER #2 (Continued)

U001340021

RA Actual Cost: Not reported

SRC Action Type: SRCR - SITE REHABILITATION COMPLETION REPORT

SRC Submit Date: 10-21-2003
SRC Review Date: 11-24-2003
SRC Completion Status: A - APPROVED
SRC Completion Status Dt: 12-19-2003
SRC Issue Date: 12-19-2003
SRC Comment: Not reported

UST:

Facility ID: 8500035
Facility Phone: (904) 378-5333
Facility Status: CLOSED
Facility Type: Retail Station
Type Description: Retail Station

DEP Contrctr Own: No

Lat/Long (dms): 29 39 6 / 82 18 52

Positioning Method: UNVR

Owner:

Owner Id: 22608

Owner Name: UNITED FUELS CORP Owner Address: PO BOX 5849

Owner Address 2: PO BOX 5648

Owner Address 2: Not reported

Owner City,St,Zip: GAINESVILLE, FL 32602
Owner Contact: JOEL CONSTANTINO
Owner Phone: (904) 378-5333

Tank ld: 1
Vessel Indicator: TANK
Gallons: 4000

Tank Location: UNDERGROUND
Substance: Unleaded gas
Content Description: Unleaded Gas
Install Date: Not reported
Status: Deleted
Status Date: 28-FEB-1995

Construction:

Construction Category: Not reported Construction Description: Not reported

Monitoring:

Petro Monitoring Category: Not reported Monitoring Description: Not reported

Piping:

Piping Category: Not reported Piping Description: Not reported

Tank ld: 10
Vessel Indicator: TANK
Gallons: 2000

Tank Location: UNDERGROUND

Substance: Waste oil

Map ID MAP FINDINGS
Direction

Direction
Distance
Distance (ft.)
Elevation

Distance (ft.)

Elevation Site

EDR ID Number

Database(s)

EPA ID Number

FLEET FUEL CENTER #2 (Continued)

Content Description: Waste Oil
Install Date: Not reported
Status: Removed
Status Date: 31-JUL-1990

Construction:

Construction Category: Not reported Construction Description: Not reported

Monitoring:

Petro Monitoring Category: Not reported Monitoring Description: Not reported

Piping:

Piping Category: Not reported Piping Description: Not reported

Tank ld: 2 Vessel Indicator: TANK Gallons: 4000

Tank Location: UNDERGROUND
Substance: Kerosene
Content Description: Kerosene
Install Date: Not reported
Status: Deleted
Status Date: 28-FEB-1995

Construction:

Construction Category: Not reported Construction Description: Not reported

Monitoring:

Petro Monitoring Category: Not reported Monitoring Description: Not reported

Piping:

Piping Category: Not reported Piping Description: Not reported

Tank Id: 3 Vessel Indicator: TANK Gallons: 4000

Tank Location: UNDERGROUND
Substance: Unleaded gas
Content Description: Unleaded Gas
Install Date: Not reported
Status: Deleted
Status Date: 28-FEB-1995

Construction:

Construction Category: Not reported Construction Description: Not reported

Monitoring:

Direction
Distance
Distance (ft.)
Elevation Site

Distance (ft.)

Elevation Site

EDR ID Number

Database(s)

EPA ID Number

FLEET FUEL CENTER #2 (Continued)

Petro Monitoring Category: Not reported Monitoring Description: Not reported

Piping:

Piping Category: Not reported Piping Description: Not reported

Tank Id: 4
Vessel Indicator: TANK
Gallons: 4000

Tank Location: UNDERGROUND
Substance: Unleaded gas
Content Description: Unleaded Gas
Install Date: Not reported
Status: Deleted
Status Date: 28-FEB-1995

Construction:

Construction Category: Not reported Construction Description: Not reported

Monitoring:

Petro Monitoring Category: Not reported Monitoring Description: Not reported

Piping:

Piping Category: Not reported Piping Description: Not reported

Tank Id: 5
Vessel Indicator: TANK
Gallons: 4000

Tank Location: UNDERGROUND
Substance: Leaded gas
Content Description: Leaded Gas
Install Date: Not reported
Status: Removed
Status Date: 31-JUL-1990

Construction:

Construction Category: Not reported Construction Description: Not reported

Monitoring:

Petro Monitoring Category: Not reported Monitoring Description: Not reported

Piping:

Piping Category: Not reported Piping Description: Not reported

Tank Id: 6
Vessel Indicator: TANK

MAP FINDINGS Map ID

Direction Distance Distance (ft.)

EDR ID Number Elevation Site Database(s) **EPA ID Number**

FLEET FUEL CENTER #2 (Continued)

Gallons: 550

UNDERGROUND Tank Location: Waste oil Substance: Content Description: Waste Oil Install Date: Not reported Status: Removed 31-JUL-1990 Status Date:

Construction:

Construction Category: Not reported Construction Description: Not reported

Monitoring:

Petro Monitoring Category: Not reported Monitoring Description: Not reported

Piping:

Piping Category: Not reported Piping Description: Not reported

Tank Id: 7 Vessel Indicator: **TANK** Gallons: 1000

UNDERGROUND Tank Location: Substance: Kerosene Content Description: Kerosene Install Date: Not reported Status: Removed 31-JUL-1990 Status Date:

Construction:

Construction Category: Not reported Construction Description: Not reported

Monitoring:

Petro Monitoring Category: Not reported Monitoring Description: Not reported

Piping:

Piping Category: Not reported Piping Description: Not reported

SUN CIRCLE INC ALACHUA CO. FL U001340111 Q61 WNW 310 S MAIN ST LUST N/A UST

1/4-1/2 **GAINESVILLE, FL 32601**

2226 ft.

Site 1 of 3 in cluster Q

Relative: ALACHUA CO. FL: Higher

ACEPD Number: 0114-00

Actual: Class: Exempt Facilities - No Hazardous Materials Stored Onsite Or Development Review Projects 167 ft.

Close Date: Not reported Tanks: Not reported Last Inspection Dt:7/22/1993

TC1975568.1s Page 121

Direction
Distance
Distance (ft.)

Distance (ft.)

Elevation Site

EDR ID Number

EPA ID Number

SUN CIRCLE INC (Continued)

U001340111

LUST:

Region: STATE
Datum: 8500200
2nd Facility Addr: Not reported
District: Northeast District

Facility Status: CLOSED

Facility Type: C - Fuel user/Non-retail Operator: SUN CIRCLE INC
Facility Phone: (904) 372-6172
Name Update: Not reported
Address Update: Not reported

Lat/Long (dms): 29 38 54.9051 / 82 19 32.1748

Feature: Not reported Method: UNVR
Datum: 0
Section: 005
Township: 10S
Range: 20E

Score When Ranked: 27

Score Effective Date: 10-17-2000
Score When Ranked: Not reported
Facility Cleanup Rank: Not reported
Related Party ID: 21169

Related Party Role: ACCOUNT OWNER

Related Party Begin: 02-24-1992
Related Party: SUN CIRCLE INC
Related Party Addr: 101 SE 2ND PL #202

Related Party Addr 2: Not reported

Related Party City,St,Zip: GAINESVILLE, FL 32602
Related Prty Contact: LINDA C MCGURN
Related Party Phone: (904) 372-6172

RP Bad Address:

District:

NED

Facility ID:

Discharge Date:

Pct Discharge Combined With:

Not reported

Cleanup Required: R - CLEANUP REQUIRED Discharge Cleanup Status: NFA - NFA COMPLETE

Disch Cleanup Status Dt: 01-05-2004
Cleanup Work Status: COMPLETED
Information Source: E - EDI
Other Source Description: Not reported

Eligibility Indicator: E

Site Manager: KUCHIBHOTL_P
Site Mgr End Date: 01-15-2004

Tank Office: PCLP1 - Alachua County

Score When Ranked: 27

Score Effective Date: 10-17-2000
Facility Cleanup Rank: Not reported District: NED
Facility ID: 8500200
Discharge Date: 11-06-1987
Pct Discharge Combined With: Not reported

Cleanup Required: R - CLEANUP REQUIRED Discharge Cleanup Status: NFA - NFA COMPLETE

Disch Cleanup Status Dt: 01-05-2004 Cleanup Work Status: COMPLETED

Direction
Distance
Distance (ft.)

Distance (ft.)

Elevation Site

EDR ID Number

EPA ID Number

SUN CIRCLE INC (Continued)

U001340111

Information Source: E - EDI
Other Source Description: Not reported
Application Received Dt: 12-28-1987

Cleanup Program: E - EARLY DETECTION INCENTIVE

Eligibility Status: E - ELIGIBLE
Elig Status Date: 03-04-1988
Letter Of Intent Dt: Not reported
Elig Letter Sent: 03-04-1988
Redetermined: No

Inspection Date: 02-05-1988
Site Manager: KUCHIBHOTL_P
Site Mgr End Date: 01-15-2004

Tank Office: PCLP1 - Alachua County

Score When Ranked: 27

Score Effective Date: 10-17-2000 Facility Cleanup Rank: Not reported Deductible Amount: Not reported Deductible Paid To Date: \$0.00 Co-Pay Amount: Not reported Co-Pay Paid To Date: \$0.00 Cap Amount: Not reported District: NED Facility ID: 8500200 Discharge Date: 11-06-1987 Pct Discharge Combined With: Not reported

Cleanup Required: R - CLEANUP REQUIRED Discharge Cleanup Status: NFA - NFA COMPLETE

Disch Cleanup Status Dt: 01-05-2004
Cleanup Work Status: COMPLETED
Information Source: E - EDI
Other Source Description: Not reported
Elig Indicator: E - ELIGIBLE
Site Manager: KUCHIBHOTL_P
Site Mgr End Date: 01-15-2004

Tank Office: PCLP1 - Alachua County

Score When Ranked: 27
Score Effective Date: 10-17-2000
Facility Cleanup Rank: Not reported

Contaminated Drinking Wells: 0
Contaminated Monitoring Well: Yes
Contaminated Soil: No
Contaminated Surface Water: No
Contaminated Ground Water: Yes

Pollutant: Z - OTHER NON REGULATED

Pollutant Other Description:
Gallons Discharged:
Not reported
Not reported
NeD
Facility ID:
Facility Status:
Not reported
Not reported
Not reported
NED
Stoopson
CLOSED

Facility Type: C - Fuel user/Non-retail - Fuel user/Non-retail

Score When Ranked: 27

Discharge Date: 11-06-1987
Pct Discharge Combined With: Not reported

Cleanup Required: R - CLEANUP REQUIRED Discharge Cleanup Status: NFA - NFA COMPLETE

Disch Cleanup Status Dt: 01-05-2004
Cleanup Work Status: COMPLETED

MAP FINDINGS Map ID

Direction Distance Distance (ft.)

EDR ID Number Elevation Site Database(s) **EPA ID Number**

SUN CIRCLE INC (Continued)

U001340111

Eligibility Indicator: Ε

KUCHIBHOTL_P Site Manager: Site Mgr End Date: 01-15-2004

Tank Office: PCLP1 - Alachua County

SR Task ID: 8760 SR Cleanup Responsible: ST - STATE

SR Funding Elig Type:

SR Actual Cost: Not reported SR Actual Completion Date: Not reported SR Payment Date: Not reported Not reported SR Oral Date: SR Written Date: Not reported Soil Removal: Not reported Free Product Removal: Not reported Soil Tonnage Removed: Not reported Soil Treatment: Not reported Not reported Other Treatment: SR Alt Procedure Recieved: Not reported SR Alt Procedure Status: Not reported SR Alt Procedure Status Date: Not reported SR Alt Procedure Comments: Not reported SA ID: 8761 ST - STATE

SA Cleanup Responsible:

SA Funding Elig Type:

SA Actual Cost: Not reported SA Actual Completion Date: Not reported SA Payment Date: Not reported **RAP Task ID:** 8762 RAP Cleanup Responsible ID: ST - STATE

RAP Funding Elig Type:

RAP Actual Cost: Not reported **RAP Actual Completion Date:** Not reported **RAP Payment Date:** Not reported RAP Last Order Approved: Not reported RA Task ID: 8763 RA Cleanup Responsible: ST - STATE

RA Funding Elig Type: Ra Years to Complete: 0

RA Actual Cost: Not reported

NFA - NO FURTHER ACTION SRC Action Type:

12-04-2003 SRC Submit Date: SRC Review Date: 01-02-2004 SRC Completion Status: A - APPROVED SRC Completion Status Dt: 01-05-2004 SRC Issue Date: 01-15-2004 SRC Comment: Not reported

UST:

8500200 Facility ID: Facility Phone: (904) 372-6172 Facility Status: CLOSED

Facility Type: Fuel User / Non-retail Type Description: Fuel user/Non-retail

DEP Contrctr Own: No

Lat/Long (dms): 29 38 53 / 82 18 43

Positioning Method: **UNVR**

Direction
Distance
Distance (ft.)

Distance (ft.)

Elevation Site

EDR ID Number

Database(s)

EPA ID Number

SUN CIRCLE INC (Continued)

U001340111

Owner:

Owner Id: 21169

Owner Name: SUN CIRCLE INC
Owner Address: 101 SE 2ND PL #202

Owner Address 2: Not reported

Owner City,St,Zip: GAINESVILLE, FL 32602
Owner Contact: LINDA C MCGURN
Owner Phone: (904) 372-6172

Tank Id: 1
Vessel Indicator: TANK
Gallons: 8000

Tank Location: UNDERGROUND Substance: Leaded gas Content Description: Leaded Gas Install Date: 01-JUL-1981 Status: Removed Status Date: 31-OCT-1988

Construction:

Construction Category: Not reported Construction Description: Not reported

Monitoring:

Petro Monitoring Category: Not reported Monitoring Description: Not reported

Piping:

Piping Category: Not reported Piping Description: Not reported

Tank Id: 2
Vessel Indicator: TANK
Gallons: 8000

Tank Location: UNDERGROUND
Substance: Unleaded gas
Content Description: Unleaded Gas
Install Date: 01-JUL-1981
Status: Removed
Status Date: 31-OCT-1988

Construction:

Construction Category: Not reported Construction Description: Not reported

Monitoring:

Petro Monitoring Category: Not reported Monitoring Description: Not reported

Piping:

Piping Category: Not reported Piping Description: Not reported

Tank Id: 3

MAP FINDINGS Map ID

Direction Distance Distance (ft.)

EDR ID Number Elevation Site Database(s) **EPA ID Number**

SUN CIRCLE INC (Continued)

Vessel Indicator: TANK 6000 Gallons:

UNDERGROUND Tank Location: Unleaded gas Substance: Content Description: Unleaded Gas Install Date: 01-JUL-1981 Status: Removed Status Date: 31-OCT-1988

Construction:

Construction Category: Not reported Construction Description: Not reported

Monitoring:

Petro Monitoring Category: Not reported Monitoring Description: Not reported

Piping:

Piping Category: Not reported Piping Description: Not reported

P62 **COCA-COLA BOTTLING CO-GAINESVILLE** 929 E UNIVERSITY AVE NE 1/4-1/2 GAINESVILLE, FL 32601 2237 ft.

Site 4 of 5 in cluster P

Relative:

ALACHUA CO. FL: Higher ACEPD Number: 0275

Actual: Class: Regulated Hazardous Materials Facilities

164 ft. Close Date: 06/01/1993 Not reported Tanks: Last Inspection Dt:1/22/1993

LUST:

Region: STATE Datum: 8520317 2nd Facility Addr: Not reported District: Northeast District

Facility Status: **CLOSED**

Facility Type: C - Fuel user/Non-retail -FL COCA-COLA BOTTLING CO Operator:

Facility Phone: (904) 376-5397 Name Update: Not reported Address Update: Not reported

29 39 4.9946 / 82 18 48.813 Lat/Long (dms):

Feature: Not reported Method: **UNVR** Datum: 004 Section: 10S Township: Range: 20E

Score When Ranked: Not reported Score Effective Date: Not reported Score When Ranked: Not reported Facility Cleanup Rank: Not reported

U001340111

U001041521

N/A

ALACHUA CO. FL

LUST

UST

MAP FINDINGS Map ID

Direction Distance Distance (ft.)

EDR ID Number Elevation Site Database(s) **EPA ID Number**

COCA-COLA BOTTLING CO-GAINESVILLE (Continued)

Related Party ID: 7282

ACCOUNT OWNER Related Party Role: 05-20-1994

Related Party Begin: Related Party: COCA COLA BOTTLING CO Related Party Addr: 3350 PEMBROKE RD Related Party Addr 2: ATTN: WAYNE RABERGE Related Party City, St, Zip: HOLLYWOOD, FL 33021 Related Prty Contact: WAYNE RABERGE Related Party Phone: (954) 985-7950

RP Bad Address: No NED District: Facility ID: 8520317 Discharge Date: 06-29-1989 Pct Discharge Combined With: Not reported

Cleanup Required: R - CLEANUP REQUIRED **Discharge Cleanup Status: SRCR - SRCR COMPLETE**

Disch Cleanup Status Dt: 11-04-1994 Cleanup Work Status: COMPLETED Information Source: Z - OTHER **INSPECT** Other Source Description:

Eligibility Indicator:

Site Manager: Not reported Not reported Site Mgr End Date:

Tank Office:

Cap Amount:

District:

Not reported Score When Ranked: Score Effective Date: Not reported Facility Cleanup Rank: Not reported District: Not reported Facility ID: Not reported Discharge Date: Not reported Pct Discharge Combined With: Not reported Cleanup Required: Not reported Discharge Cleanup Status: Not reported Disch Cleanup Status Dt: Not reported Cleanup Work Status: Not reported Information Source: Not reported Other Source Description: Not reported Application Received Dt: Not reported Cleanup Program: Not reported Eligibility Status: Not reported Elig Status Date: Not reported Letter Of Intent Dt: Not reported Elig Letter Sent: Not reported Not reported Redetermined: Not reported Inspection Date: Site Manager: Not reported Site Mgr End Date: Not reported Tank Office: Not reported Score When Ranked: Not reported Score Effective Date: Not reported Facility Cleanup Rank: Not reported Deductible Amount: Not reported Deductible Paid To Date: Not reported Co-Pay Amount: Not reported Co-Pay Paid To Date: Not reported

Not reported

NED

TC1975568.1s Page 127

Direction
Distance
Distance (ft.)

Distance (ft.)

Elevation Site

EDR ID Number

Database(s)

EPA ID Number

COCA-COLA BOTTLING CO-GAINESVILLE (Continued)

U001041521

Facility ID: 8520317
Discharge Date: 06-29-1989
Pct Discharge Combined With: Not reported

Cleanup Required: R - CLEANUP REQUIRED Discharge Cleanup Status: R - CLEANUP REQUIRED SRCR - SRCR COMPLETE

Disch Cleanup Status Dt:
Cleanup Work Status:
Information Source:
Other Source Description:
Elig Indicator:
Site Manager:
Site Mgr End Date:

11-04-1994
COMPLETED
Z - OTHER
INSPECT
I - INELIGIBLE
Not reported
Not reported

Tank Office:

Score When Ranked: Not reported Score Effective Date: Not reported Facility Cleanup Rank: Not reported

Contaminated Drinking Wells: 0
Contaminated Monitoring Well: Yes
Contaminated Soil: Yes
Contaminated Surface Water: No
Contaminated Ground Water: Yes

Pollutant: A - LEADED GAS
Pollutant Other Description: Not reported
Gallons Discharged: Not reported
District: NED
Facility ID: 8520317
Discharge Date: 06-29-1989
Pct Discharge Combined With: Not reported

Cleanup Required: R - CLEANUP REQUIRED Discharge Cleanup Status: SRCR - SRCR COMPLETE

Disch Cleanup Status Dt: 11-04-1994
Cleanup Work Status: COMPLETED
Information Source: Z - OTHER
Other Source Description: INSPECT
Elig Indicator: I - INELIGIBLE
Site Manager: Not reported
Site Mgr End Date: Not reported

Tank Office: -

Score When Ranked: Not reported Score Effective Date: Not reported Facility Cleanup Rank: Not reported

Contaminated Drinking Wells: 0
Contaminated Monitoring Well: Yes
Contaminated Soil: Yes
Contaminated Surface Water: No
Contaminated Ground Water: Yes

Pollutant: B - UNLEADED GAS

Pollutant Other Description: Not reported Gallons Discharged: Not reported District: NED Facility ID: 8520317 Discharge Date: 06-29-1989 Pct Discharge Combined With: Not reported

Cleanup Required: R - CLEANUP REQUIRED Discharge Cleanup Status: SRCR - SRCR COMPLETE

Disch Cleanup Status Dt: 11-04-1994
Cleanup Work Status: COMPLETED

Direction
Distance
Distance (ft.)

Distance (ft.)

Elevation Site

EDR ID Number

Database(s)

EPA ID Number

COCA-COLA BOTTLING CO-GAINESVILLE (Continued)

U001041521

Information Source: Z - OTHER
Other Source Description: INSPECT
Elig Indicator: I - INELIGIBLE
Site Manager: Not reported
Site Mgr End Date: Not reported

Tank Office:

Score When Ranked: Not reported Score Effective Date: Not reported Facility Cleanup Rank: Not reported

Contaminated Drinking Wells: 0
Contaminated Monitoring Well: Yes
Contaminated Soil: Yes
Contaminated Surface Water: No
Contaminated Ground Water: Yes

Pollutant: D - VEHICULAR DIESEL

Pollutant Other Description: Not reported Gallons Discharged: Not reported District: NED Facility ID: 8520317 Facility Status: CLOSED

Facility Type: C - Fuel user/Non-retail - Fuel user/Non-retail

Score When Ranked: Not reported Discharge Date: 06-29-1989 Pct Discharge Combined With: Not reported

Cleanup Required: R - CLEANUP REQUIRED Discharge Cleanup Status: R - CLEANUP REQUIRED SRCR - SRCR COMPLETE

Disch Cleanup Status Dt: 11-04-1994 Cleanup Work Status: COMPLETED

Eligibility Indicator:

Site Manager: Not reported Site Mgr End Date: Not reported

Tank Office:

SR Task ID: Not reported

SR Cleanup Responsible: - SR Funding Elig Type: -

Not reported SR Actual Cost: SR Actual Completion Date: Not reported SR Payment Date: Not reported SR Oral Date: Not reported SR Written Date: Not reported Not reported Soil Removal: Not reported Free Product Removal: Soil Tonnage Removed: Not reported Not reported Soil Treatment: Other Treatment: Not reported SR Alt Procedure Recieved: Not reported SR Alt Procedure Status: Not reported SR Alt Procedure Status Date: Not reported SR Alt Procedure Comments: Not reported SA ID: 7856

SA Cleanup Responsible: RP - RESPONSIBLE PARTY

SA Funding Elig Type:

Direction
Distance
Distance (ft.)

Distance (ft.)

Elevation Site

EDR ID Number

EPA ID Number

COCA-COLA BOTTLING CO-GAINESVILLE (Continued)

U001041521

RAP Funding Elig Type:

Ra Years to Complete: Not reported RA Actual Cost: Not reported

SRC Action Type: SRCR - SITE REHABILITATION COMPLETION REPORT

SRC Submit Date: 10-04-1994
SRC Review Date: 10-11-1994
SRC Completion Status: A - APPROVED
SRC Completion Status Dt: 11-04-1994
SRC Issue Date: 11-04-1994
SRC Comment: APPROVED SRCO

UST:

Facility ID: 8520317
Facility Phone: (904) 376-5397
Facility Status: CLOSED

Facility Type: Fuel User / Non-retail Type Description: Fuel user/Non-retail

DEP Contrctr Own: No

Lat/Long (dms): 29 38 1 / 82 18 51

Positioning Method: UNVR

Owner:

Owner Id: 7282

Owner Name: COCA COLA BOTTLING CO
Owner Address: 3350 PEMBROKE RD
Owner Address 2: ATTN: WAYNE RABERGE
Owner City,St,Zip: HOLLYWOOD, FL 33021
Owner Contact: WAYNE RABERGE
Owner Phone: (954) 985-7950

Tank Id: T1
Vessel Indicator: TANK
Gallons: 10000

Tank Location: UNDERGROUND
Substance: Vehicular diesel
Content Description: Vehicular Diesel
Install Date: 01-MAY-1979
Status: Removed
Status Date: 30-JUN-1989

Construction:

Construction Category: Not reported Construction Description: Not reported

Monitoring:

Petro Monitoring Category: Not reported Monitoring Description: Not reported

Direction
Distance
Distance (ft.)
Elevation Site

EDR ID Number
Database(s) EPA ID Number

COCA-COLA BOTTLING CO-GAINESVILLE (Continued)

U001041521

Piping:

Piping Category: Not reported Piping Description: Not reported

Tank Id: T2
Vessel Indicator: TANK
Gallons: 10000

Tank Location: UNDERGROUND
Substance: Leaded gas
Content Description: Leaded Gas
Install Date: 01-MAY-1979
Status: Removed
Status Date: 30-JUN-1989

Construction:

Construction Category: Not reported Construction Description: Not reported

Monitoring:

Petro Monitoring Category: Not reported Monitoring Description: Not reported

Piping:

Piping Category: Not reported Piping Description: Not reported

Tank ld: T3
Vessel Indicator: TANK
Gallons: 5000

Tank Location: UNDERGROUND
Substance: Vehicular diesel
Content Description: Vehicular Diesel
Install Date: Not reported
Status: Removed
Status Date: 30-JUN-1989

Construction:

Construction Category: Not reported Construction Description: Not reported

Monitoring:

Petro Monitoring Category: Not reported Monitoring Description: Not reported

Piping:

Piping Category: Not reported Piping Description: Not reported

Tank Id: T4
Vessel Indicator: TANK
Gallons: 3000

Tank Location: UNDERGROUND

Substance: Waste oil

Map ID MAP FINDINGS
Direction

Direction
Distance
Distance (ft.)
Elevation Site

EDR ID Number Database(s) EPA ID Number

COCA-COLA BOTTLING CO-GAINESVILLE (Continued)

U001041521

Content Description: Waste Oil
Install Date: Not reported
Status: Removed
Status Date: 30-JUN-1989

Construction:

Construction Category: Not reported Construction Description: Not reported

Monitoring:

Petro Monitoring Category: Not reported Monitoring Description: Not reported

Piping:

Piping Category: Not reported Piping Description: Not reported

Tank Id: T5
Vessel Indicator: TANK
Gallons: 1000

Tank Location: UNDERGROUND
Substance: Waste oil
Content Description: Waste Oil
Install Date: Not reported
Status: Removed
Status Date: 30-JUN-1989

Construction:

Construction Category: Not reported Construction Description: Not reported

Monitoring:

Petro Monitoring Category: Not reported Monitoring Description: Not reported

Piping:

Piping Category: Not reported Piping Description: Not reported

Tank Id: T6
Vessel Indicator: TANK
Gallons: 1000

Tank Location: UNDERGROUND
Substance: Vehicular diesel
Content Description: Vehicular Diesel
Install Date: Not reported
Status: Removed
Status Date: 30-JUN-1989

Construction:

Construction Category: Not reported Construction Description: Not reported

Monitoring:

Direction
Distance
Distance (ft.)

Distance (ft.)

Elevation Site

EDR ID Number

EPA ID Number

COCA-COLA BOTTLING CO-GAINESVILLE (Continued)

U001041521

UST

Petro Monitoring Category: Not reported Monitoring Description: Not reported

Piping:

Piping Category: Not reported Piping Description: Not reported

P63 POP-A-TOP II ALACHUA CO. FL U001340124
NE 930 E UNIVERSITY AVE LUST N/A

1/4-1/2 GAINESVILLE, FL 32601

2242 ft.

Site 5 of 5 in cluster P

Relative: Higher ALACHUA CO. FL:

ACEPD Number: 0127

Actual: Class: Exempt Facilities - No Hazardous Materials Stored Onsite Or Development Review Projects

164 ft. Close Date: Not reported

Tanks: Not reported Last Inspection Dt8/17/1992

LUST:

Region: STATE
Datum: 8500223
2nd Facility Addr: Not reported
District: Northeast District

Facility Status: CLOSED

Facility Type: A - Retail Station Operator: FARZIN MALEKZADEH

Facility Phone: (904) 378-0030 Name Update: Not reported Address Update: Not reported

Lat/Long (dms): 29 39 7.9143 / 82 18 48.9162

Feature: Not reported Method: UNVR Datum: 0 Section: 004 Township: 010 Range: 020

Score When Ranked: 45

Score Effective Date: 04-12-2007

Score When Ranked: 77
Facility Cleanup Rank: 492
Related Party ID: 13440

Related Party Role: ACCOUNT OWNER

Related Party Begin: 05-21-1991

Related Party: MALEKZADEH, FARZIN
Related Party Addr: 930 E UNIV AVE
Related Party Addr 2: Not reported

Related Party City,St,Zip: GAINESVILLE, FL 32601
Related Prty Contact: FARZIN MALEKZADEH

Related Party Phone: (904) 378-0030

RP Bad Address: No

Facscore:

Highest current score: 45
Score Effective Date: 4/12/2007

Direction
Distance
Distance (ft.)

Distance (ft.)

Elevation Site

EDR ID Number

EPA ID Number

POP-A-TOP II (Continued) U001340124

Discharge Score Effective: 4/12/2007 Lat dd: 29 39 Lat mm: 7.9143 Lat ss: Long dd: 82 Long mm: 18 48.9162 Long ss: CLOSED Facility Status: Facility Type: A - Retail Station

Facility Cleanup Status: ONGO Srp Stcm Related Party Id: 13440

Fprtc FacParty Related Type Id:ACCOUNT OWNER
Contact: FARZIN MALEKZADEH
Contact Company: MALEKZADEH, FARZIN
Contact Address: 930 E UNIV AVE
Contact City: GAINESVILLE

 Contact Stat:
 FL

 Contact Zip:
 32601

 Phone:
 9043780030

Bad Address Ind: N

Highest current score: 45 Score Effective Date: 4/12/2007 Discharge Score Effective: 4/12/2007 Lat dd: 29 Lat mm: 39 Lat ss: 7.9143 Long dd: 82 Long mm: 18 48.9162 Long ss: Facility Status: CLOSED A - Retail Station Facility Type:

Facility Cleanup Status: ONGO Srp Stcm Related Party Id: 55462

Fprtc FacParty Related Type Id: PROPERTY OWNER

Contact: Not reported

Contact Company: GHAHDARIJANI, FELOR
Contact Address: 4665 NW 24TH BLVD
Contact City: GAINESVILLE

Not reported

Contact City: GAINES'
Contact Stat: FL
Contact Zip: 32605

Bad Address Ind: N

Phone:

District: NED
Facility ID: 8500223
Discharge Date: 07-05-1988
Pct Discharge Combined With: Not reported

Cleanup Required: R - CLEANUP REQUIRED

Discharge Cleanup Status: RA - RA ONGOING

Disch Cleanup Status Dt: 10-09-2001
Cleanup Work Status: ACTIVE
Information Source: E - EDI
Other Source Description: Not reported

Eligibility Indicator: E

Site Manager: RAMSEY_T Site Mgr End Date: Not reported

Direction
Distance
Distance (ft.)

Distance (ft.)

Elevation Site

EDR ID Number

EPA ID Number

POP-A-TOP II (Continued) U001340124

Tank Office: PCLP1 - Alachua County

Score When Ranked: 45
Score Effective Date: 04-12-2007
Facility Cleanup Rank: 492
District: NED
Facility ID: 8500223
Discharge Date: 07-05-1988
Pct Discharge Combined With: Not reported

Cleanup Required: R - CLEANUP REQUIRED Discharge Cleanup Status: RA - RA ONGOING

Disch Cleanup Status Dt: 10-09-2001
Cleanup Work Status: ACTIVE
Information Source: E - EDI
Other Source Description: Not reported
Application Received Dt: 07-25-1988

Cleanup Program: E - EARLY DETECTION INCENTIVE

Eligibility Status: E - ELIGIBLE
Elig Status Date: 10-21-1988
Letter Of Intent Dt: Not reported
Elig Letter Sent: 10-21-1988
Redetermined: No

Inspection Date: 08-30-1988
Site Manager: RAMSEY_T
Site Mgr End Date: Not reported

Tank Office: PCLP1 - Alachua County

Score When Ranked: 45

Score Effective Date: 04-12-2007 Facility Cleanup Rank: 492 **Deductible Amount:** Not reported Deductible Paid To Date: \$0.00 Co-Pay Amount: Not reported Co-Pay Paid To Date: \$0.00 Cap Amount: Not reported District: **NED** Facility ID: 8500223 Discharge Date: 07-05-1988 Pct Discharge Combined With: Not reported

Cleanup Required: R - CLEANUP REQUIRED Discharge Cleanup Status: RA - RA ONGOING

Disch Cleanup Status Dt: 10-09-2001
Cleanup Work Status: ACTIVE
Information Source: E - EDI
Other Source Description: Not reported
Elig Indicator: E - ELIGIBLE
Site Manager: RAMSEY_T
Site Mgr End Date: Not reported

Tank Office: PCLP1 - Alachua County

Score When Ranked: 45
Score Effective Date: 04-12-2007
Facility Cleanup Rank: 492
Contaminated Drinking Wells: 0
Contaminated Monitoring Well: Yes
Contaminated Soil: No
Contaminated Surface Water: No
Contaminated Ground Water: Yes

Pollutant: Z - OTHER NON REGULATED

Pollutant Other Description: Not reported

Direction
Distance
Distance (ft.)

Distance (ft.)

Elevation Site

EDR ID Number

EPA ID Number

EPA ID Number

POP-A-TOP II (Continued) U001340124

Gallons Discharged: Not reported
District: NED
Facility ID: 8500223
Facility Status: CLOSED

Facility Type: A - Retail Station - Retail Station

Score When Ranked: 45

Discharge Date: 07-05-1988
Pct Discharge Combined With: Not reported

Cleanup Required: R - CLEANUP REQUIRED
Discharge Cleanup Status: RA - RA ONGOING

Disch Cleanup Status Dt: 10-09-2001
Cleanup Work Status: ACTIVE
Eligibility Indicator: E

Site Manager: RAMSEY_T Site Mgr End Date: Not reported

Tank Office: PCLP1 - Alachua County

SR Task ID: 8708

SR Cleanup Responsible: LP - LOCAL PROGRAM

SR Funding Elig Type: -

SR Actual Cost: Not reported SR Actual Completion Date: Not reported SR Payment Date: Not reported SR Oral Date: Not reported SR Written Date: Not reported Soil Removal: Yes Free Product Removal: Not reported Soil Tonnage Removed: Not reported Soil Treatment: Yes Other Treatment: 315 YD3 SR Alt Procedure Recieved: Not reported SR Alt Procedure Status: Not reported

SR Alt Procedure Status Date: Not reported SR Alt Procedure Comments: Not reported

SA ID: 8709

SA Cleanup Responsible: LP - LOCAL PROGRAM

SA Funding Elig Type: -

SA Actual Cost:
SA Actual Completion Date:
SA Payment Date:
RAP Task ID:
RAP Cleanup Responsible ID:
Not reported
8710
ST - STATE

RAP Funding Elig Type: -

RAP Actual Cost:

RAP Actual Completion Date:

RAP Payment Date:

RAP Last Order Approved:

RAT Task ID:

Not reported

Not reported

3/5/1993

8711

RA Cleanup Responsible: ST - STATE

RA Funding Elig Type:

Ra Years to Complete: Not reported RA Actual Cost: Not reported

SRC Action Type:

SRC Submit Date: Not reported SRC Review Date: Not reported

SRC Completion Status: -

SRC Completion Status Dt: Not reported SRC Issue Date: Not reported

Direction
Distance
Distance (ft.)

Distance (ft.)

Elevation Site

EDR ID Number

EPA ID Number

POP-A-TOP II (Continued) U001340124

SRC Comment: Not reported

UST:

Facility ID: 8500223
Facility Phone: (904) 378-0030
Facility Status: CLOSED
Facility Type: Retail Station
Type Description: Retail Station

DEP Contrctr Own: No

Lat/Long (dms): 29 39 7 / 82 18 49

Positioning Method: UNVR

Owner:

Owner Id: 13440

Owner Name: MALEKZADEH, FARZIN
Owner Address: 930 E UNIV AVE
Owner Address 2: Not reported

Owner City,St,Zip: GAINESVILLE, FL 32601
Owner Contact: FARZIN MALEKZADEH

Owner Phone: (904) 378-0030

Tank Id: 1
Vessel Indicator: TANK
Gallons: 4000

Tank Location: UNDERGROUND
Substance: Unleaded gas
Content Description: Unleaded Gas
Install Date: 01-JUL-1959
Status: Removed
Status Date: 31-MAY-1991

Construction:

Construction Category: Not reported Construction Description: Not reported

Monitoring:

Petro Monitoring Category: Not reported Monitoring Description: Not reported

Piping:

Piping Category: Not reported Piping Description: Not reported

Tank ld: 2 Vessel Indicator: TANK Gallons: 2000

Tank Location: UNDERGROUND
Substance: Unleaded gas
Content Description: Unleaded Gas
Install Date: 01-JUL-1977
Status: Removed
Status Date: 31-MAY-1991

Construction:

Construction Category: Not reported

Direction
Distance
Distance (ft.)

Distance (ft.)

Elevation Site

EDR ID Number

EPA ID Number

POP-A-TOP II (Continued) U001340124

Construction Description: Not reported

Monitoring:

Petro Monitoring Category: Not reported Monitoring Description: Not reported

Piping:

Piping Category: Not reported Piping Description: Not reported

Tank Id: 3 Vessel Indicator: TANK Gallons: 888

Tank Location: UNDERGROUND
Substance: Unleaded gas
Content Description: Unleaded Gas
Install Date: Not reported
Status: Removed
Status Date: 31-MAY-1991

Construction:

Construction Category: Not reported Construction Description: Not reported

Monitoring:

Petro Monitoring Category: Not reported Monitoring Description: Not reported

Piping:

Piping Category: Not reported Piping Description: Not reported

Tank Id: 4
Vessel Indicator: TANK
Gallons: 888

Tank Location: UNDERGROUND
Substance: Unleaded gas
Content Description: Unleaded Gas
Install Date: Not reported
Status: Removed
Status Date: 31-MAY-1991

Construction:

Construction Category: Not reported Construction Description: Not reported

Monitoring:

Petro Monitoring Category: Not reported Monitoring Description: Not reported

Piping:

Piping Category: Not reported Piping Description: Not reported

Direction
Distance
Distance (ft.)

Distance (ft.)

Elevation Site

EDR ID Number

EPA ID Number

EPA ID Number

POP-A-TOP II (Continued) U001340124

Tank Id: 5
Vessel Indicator: TANK
Gallons: 560

Tank Location: UNDERGROUND
Substance: Waste oil
Content Description: Waste Oil
Install Date: Not reported
Status: Removed
Status Date: 30-JUN-1990

Construction:

Construction Category: Not reported Construction Description: Not reported

Monitoring:

Petro Monitoring Category: Not reported Monitoring Description: Not reported

Piping:

Piping Category: Not reported Piping Description: Not reported

Q64 MEDIA IMAGE PHOTOGRAPHY ALACHUA CO. FL U001340458 WNW 21 SE 2ND PL LUST N/A

1/4-1/2 GAINESVILLE, FL 32601 2266 ft.

Site 2 of 3 in cluster Q

Relative: Higher

ALACHUA CO. FL: ACEPD Number: 0513

Actual: Class: Regulated Hazardous Materials Facilities

171 ft. Close Date: 04/24/2006 Tanks: Not reported Last Inspection Dt:4/24/2006

LUST:

Region: STATE
Datum: 8942629
2nd Facility Addr: Not reported
District: Northeast District
Facility Status: CLOSED

Facility Type: C - Fuel user/Non-retail Operator: BATISTA,RANDY A.
Facility Phone: (904) 375-1911
Name Update: Not reported
Address Update: Not reported

Lat/Long (dms): 29 38 58.4135 / 82 19 27.4389

Feature: Not reported Method: UNVR Datum: 0

Section: Not reported Township: Not reported Range: Not reported Score When Ranked:

Score Effective Date: 11-04-1997 Score When Ranked: Not reported **UST**

MAP FINDINGS Map ID

Direction Distance Distance (ft.)

EDR ID Number Elevation Site Database(s) **EPA ID Number**

MEDIA IMAGE PHOTOGRAPHY (Continued)

U001340458

Facility Cleanup Rank: Not reported Related Party ID: 1567

Related Party Role: ACCOUNT OWNER

Related Party Begin: 01-04-1989

Related Party: BASTISTA, RANDY A 21 SE 2ND PL Related Party Addr: Related Party Addr 2: Not reported

Related Party City, St, Zip: **GAINESVILLE, FL 32601 6567**

Related Prty Contact: RANDY A. BASTISTA

Related Party Phone: (904) 375-1911

RP Bad Address: No District: NED Facility ID: 8942629 Discharge Date: 12-20-1988 Pct Discharge Combined With: Not reported

R - CLEANUP REQUIRED Cleanup Required: **Discharge Cleanup Status: NFA - NFA COMPLETE**

Disch Cleanup Status Dt: 07-29-1991 Cleanup Work Status: COMPLETED Information Source: E - EDI Other Source Description: Not reported Eligibility Indicator: Ε

Site Manager: Not reported Site Mgr End Date: Not reported

Tank Office:

Score When Ranked: 56

Score Effective Date: 11-04-1997 Facility Cleanup Rank: Not reported District: NED Facility ID: 8942629 Discharge Date: 12-20-1988 Pct Discharge Combined With: Not reported

Cleanup Required: R - CLEANUP REQUIRED Discharge Cleanup Status: NFA - NFA COMPLETE

Disch Cleanup Status Dt: 07-29-1991 Cleanup Work Status: COMPLETED Information Source: E - EDI Other Source Description: Not reported Application Received Dt: 12-23-1988

E - EARLY DETECTION INCENTIVE Cleanup Program:

Eligibility Status: E - ELIGIBLE Elig Status Date: 09-14-1989 Letter Of Intent Dt: Not reported Elig Letter Sent: 09-14-1989 Redetermined: No

Inspection Date: 08-22-1989 Site Manager: Not reported Site Mgr End Date: Not reported

Tank Office:

Score When Ranked: 56

Score Effective Date: 11-04-1997 Facility Cleanup Rank: Not reported Deductible Amount: Not reported Deductible Paid To Date: \$0.00 Co-Pay Amount: Not reported Co-Pay Paid To Date: \$0.00 Cap Amount: Not reported

Direction
Distance
Distance (ft.)

Distance (ft.)

Elevation Site

EDR ID Number

EPA ID Number

MEDIA IMAGE PHOTOGRAPHY (Continued)

U001340458

District: NED
Facility ID: 8942629
Discharge Date: 12-20-1988
Pct Discharge Combined With: Not reported

Cleanup Required: R - CLEANUP REQUIRED Discharge Cleanup Status: NFA - NFA COMPLETE

Disch Cleanup Status Dt: 07-29-1991
Cleanup Work Status: COMPLETED
Information Source: E - EDI
Other Source Description: Not reported
Elig Indicator: E - ELIGIBLE
Site Manager: Not reported
Site Mgr End Date: Not reported

Tank Office: -Score When Ranked: 56

Score Effective Date: 11-04-1997
Facility Cleanup Rank: Not reported

Contaminated Drinking Wells: 0
Contaminated Monitoring Well: No
Contaminated Soil: Yes
Contaminated Surface Water: No
Contaminated Ground Water: No

Pollutant: Z - OTHER NON REGULATED

Pollutant Other Description: Not reported Gallons Discharged: Not reported District: NED Facility ID: 8942629 Facility Status: CLOSED

Facility Type: C - Fuel user/Non-retail - Fuel user/Non-retail

Score When Ranked: 56
Discharge Date: 12-20-1988
Pct Discharge Combined With: Not reported

Cleanup Required: R - CLEANUP REQUIRED Discharge Cleanup Status: NFA - NFA COMPLETE

Disch Cleanup Status Dt: 07-29-1991 Cleanup Work Status: COMPLETED

Eligibility Indicator:

Site Manager: Not reported Site Mgr End Date: Not reported

Tank Office: SR Task ID: 8136
SR Cleanup Responsible: ST - STATE

SR Funding Elig Type:

SR Actual Cost: Not reported SR Actual Completion Date: Not reported SR Payment Date: Not reported SR Oral Date: Not reported SR Written Date: Not reported Soil Removal: Not reported Free Product Removal: Not reported Soil Tonnage Removed: Not reported Soil Treatment: Not reported Other Treatment: Not reported SR Alt Procedure Recieved: Not reported SR Alt Procedure Status: Not reported SR Alt Procedure Status Date: Not reported SR Alt Procedure Comments: Not reported

MAP FINDINGS Map ID

Direction Distance Distance (ft.)

EDR ID Number Elevation Site Database(s) **EPA ID Number**

MEDIA IMAGE PHOTOGRAPHY (Continued)

8137

SA ID:

LP - LOCAL PROGRAM SA Cleanup Responsible:

SA Funding Elig Type: SA Actual Cost:

Not reported SA Actual Completion Date: 07-17-1991 SA Payment Date: Not reported RAP Task ID: 8138

RAP Cleanup Responsible ID: LP - LOCAL PROGRAM

RAP Funding Elig Type:

RAP Actual Cost: Not reported RAP Actual Completion Date: Not reported RAP Payment Date: Not reported RAP Last Order Approved: Not reported RA Task ID: 8139

RA Cleanup Responsible: LP - LOCAL PROGRAM

RA Funding Elig Type:

Ra Years to Complete: Not reported **RA Actual Cost:** Not reported

NFA - NO FURTHER ACTION SRC Action Type:

SRC Submit Date: 07-10-1991 SRC Review Date: 07-17-1991 SRC Completion Status: A - APPROVED SRC Completion Status Dt: 07-29-1991 SRC Issue Date: 07-29-1991 SRC Comment: Not reported

UST:

Facility ID: 8942629 Facility Phone: (904) 375-1911 Facility Status: CLOSED

Facility Type: Fuel User / Non-retail Type Description: Fuel user/Non-retail

DEP Contrctr Own:

Lat/Long (dms): 29 38 57 / 82 19 26

Positioning Method: **UNVR**

Owner:

Owner Id: 1567

Owner Name: BASTISTA, RANDY A Owner Address: 21 SE 2ND PL Owner Address 2: Not reported

Owner City, St, Zip: GAINESVILLE, FL 32601 Owner Contact: RANDY A. BASTISTA Owner Phone: (904) 375-1911

Tank Id: Vessel Indicator: **TANK** Gallons: 287

UNDERGROUND Tank Location: Substance: Leaded gas Content Description: Leaded Gas Install Date: Not reported Removed Status: Status Date: 31-MAR-1991

Construction:

Construction Category: Not reported

Direction
Distance
Distance (ft.)

Distance (ft.)

Elevation Site

EDR ID Number

EPA ID Number

MEDIA IMAGE PHOTOGRAPHY (Continued)

U001340458

Construction Description:

Not reported

Monitoring:

Petro Monitoring Category: Not reported Monitoring Description: Not reported

Piping:

Piping Category: Not reported Piping Description: Not reported

65 VIPER BOATS ALACHUA CO. FL U001340506

ENE 1106 SE 4TH AVE LUST N/A 1/4-1/2 GAINESVILLE, FL 32601 UST

2277 ft.

Relative: ALACHUA CO. FL:

Lower ACEPD Number: 0613-00

Class: Exempt Facilities - No Hazardous Materials Stored Onsite Or Development Review Projects

Actual: Close Date: Not reported 139 ft. Tanks: Not reported

Last Inspection Dt.6/26/1992

ACEPD Number: 0613-01

Class: Regulated Hazardous Materials Facilities

Close Date: 03/08/1996
Tanks: Not reported
Last Inspection Dt:3/7/1996

ACEPD Number: 0613-10

Class: Exempt Facilities - No Hazardous Materials Stored Onsite Or Development Review Projects

Close Date: 10/01/1990
Tanks: Not reported
Last Inspection DtNot reported

ACEPD Number: 0613-20

Class: Regulated Hazardous Materials Facilities

Close Date: 05/13/2003 Tanks: Not reported Last Inspection Dt5/13/2003

LUST:

Region: STATE
Datum: 8945109
2nd Facility Addr: Not reported
District: Northeast District

Facility Status: CLOSED

Facility Type: C - Fuel user/Non-retail -

Operator: NANCY VAUSE Facility Phone: (904) 481-2455 Name Update: Not reported Address Update: Not reported

Lat/Long (dms): 29 38 54.5468 / 82 18 40.1503

Feature: Not reported Method: UNVR Datum: 0

Direction
Distance
Distance (ft.)

Distance (ft.)

Elevation Site

EDR ID Number

EPA ID Number

VIPER BOATS (Continued)

Section: Not reported
Township: Not reported
Range: Not reported
Score When Ranked: 10

Score Effective Date: 04-28-2005 Score When Ranked: 10 Facility Cleanup Rank: 8533 Related Party ID: 38305

Related Party Role: ACCOUNT OWNER
Related Party Begin: 02-13-1995
Related Party: VAUSE, NANCY
Related Party Addr: PO BOX 217
Related Party Addr 2: Not reported

Related Party City, St, Zip: HAWTHORNE, FL 32640

Related Prty Contact: NANCY VAUSE
Related Party Phone: (904) 481-2455
RP Bad Address: Not reported

Facscore:

Highest current score: 10 4/28/2005 Score Effective Date: Discharge Score Effective: 4/28/2005 Lat dd: 29 Lat mm: 38 54.5468 Lat ss: 82 Long dd: Long mm: 18 40.1503 Long ss: Facility Status: **CLOSED**

Facility Type: C - Fuel user/Non-retail

Facility Cleanup Status: APPL Srp Stcm Related Party Id: 38305

Fprtc FacParty Related Type Id:ACCOUNT OWNER
Contact: NANCY VAUSE
Contact Company: VAUSE, NANCY
Contact Address: PO BOX 217
Contact City: HAWTHORNE

Contact Stat: FL
Contact Zip: 32640
Phone: 9044812455
Bad Address Ind: Not reported

Highest current score: 10 Score Effective Date: 4/28/2005 Discharge Score Effective: 4/28/2005 Lat dd: 29 Lat mm: 38 54.5468 Lat ss: 82 Long dd: Long mm: 18 40.1503 Long ss: Facility Status: CLOSED

Facility Type: C - Fuel user/Non-retail

Facility Cleanup Status: APPL Srp Stcm Related Party Id: 38305

Fprtc FacParty Related Type Id: PROPERTY OWNER
Contact: NANCY VAUSE
Contact Company: VAUSE, NANCY

TC1975568.1s Page 144

Direction
Distance
Distance (ft.)

Distance (ft.)

Elevation Site

EDR ID Number

EPA ID Number

EPA ID Number

VIPER BOATS (Continued)

U001340506

Contact Address: PO BOX 217
Contact City: HAWTHORNE

Contact Stat: FL
Contact Zip: 32640
Phone: 9044812455
Bad Address Ind: Not reported

District: NED
Facility ID: 8945109
Discharge Date: 12-20-1988
Pct Discharge Combined With: Not reported

Cleanup Required: R - CLEANUP REQUIRED

Discharge Cleanup Status: ENTD - ELIGIBLE - NO TASK LEVEL DATA

Disch Cleanup Status Dt: 10-09-2000
Cleanup Work Status: INACTIVE
Information Source: E - EDI
Other Source Description: Not reported

Eligibility Indicator: E

Site Manager: Not reported Site Mgr End Date: Not reported

Tank Office: Score When Ranked: 10

Score Effective Date: 04-28-2005
Facility Cleanup Rank: 8533
District: NED
Facility ID: 8945109
Discharge Date: 12-20-1988
Pct Discharge Combined With: Not reported

Cleanup Required: R - CLEANUP REQUIRED

Discharge Cleanup Status: ENTD - ELIGIBLE - NO TASK LEVEL DATA

Disch Cleanup Status Dt: 10-09-2000
Cleanup Work Status: INACTIVE
Information Source: E - EDI
Other Source Description: Not reported
Application Received Dt: 12-28-1988

Cleanup Program: E - EARLY DETECTION INCENTIVE

Eligibility Status: E - ELIGIBLE
Elig Status Date: 12-22-1989
Letter Of Intent Dt: Not reported
Elig Letter Sent: 12-22-1989
Redetermined: No

Inspection Date: 07-06-1989
Site Manager: Not reported
Site Mgr End Date: Not reported
Tank Office: -

Score When Ranked: 10

Score Effective Date: 04-28-2005 Facility Cleanup Rank: 8533 Deductible Amount: Not reported Deductible Paid To Date: \$0.00 Co-Pay Amount: Not reported Co-Pay Paid To Date: \$0.00 Cap Amount: Not reported District: NED Facility ID: 8945109 Discharge Date: 12-20-1988

Pct Discharge Combined With: Not reported

Direction
Distance
Distance (ft.)

Distance (ft.)

Elevation Site

EDR ID Number

EPA ID Number

VIPER BOATS (Continued)

Cleanup Required: R - CLEANUP REQUIRED

Discharge Cleanup Status: ENTD - ELIGIBLE - NO TASK LEVEL DATA

Disch Cleanup Status Dt: 10-09-2000
Cleanup Work Status: INACTIVE
Information Source: E - EDI
Other Source Description: Not reported
Elig Indicator: E - ELIGIBLE
Site Manager: Not reported
Site Mgr End Date: Not reported

Tank Office:

Score When Ranked:

Score Effective Date:

Facility Cleanup Rank:

Contaminated Drinking Wells:

Contaminated Monitoring Well:

Contaminated Soil:

Contaminated Surface Water:

Contaminated Ground Water:

No

Pollutant: C - GASOHOL
Pollutant Other Description: Not reported
Gallons Discharged: Not reported
District: NED
Facility ID: 8945109
Facility Status: CLOSED

Facility Type: C - Fuel user/Non-retail - Fuel user/Non-retail

Score When Ranked: 10

Discharge Date: 12-20-1988
Pct Discharge Combined With: Not reported

Cleanup Required: R - CLEANUP REQUIRED

Discharge Cleanup Status: ENTD - ELIGIBLE - NO TASK LEVEL DATA

Disch Cleanup Status Dt: 10-09-2000
Cleanup Work Status: INACTIVE
Eligibility Indicator: E

Site Manager: Not reported Site Mgr End Date: Not reported

Tank Office: SR Task ID: 7990
SR Cleanup Responsible: ST - STATE

SR Funding Elig Type:

Not reported SR Actual Cost: SR Actual Completion Date: Not reported SR Payment Date: Not reported SR Oral Date: Not reported SR Written Date: Not reported Soil Removal: Not reported Free Product Removal: Not reported Soil Tonnage Removed: Not reported Soil Treatment: Not reported Other Treatment: Not reported SR Alt Procedure Recieved: Not reported SR Alt Procedure Status: Not reported SR Alt Procedure Status Date: Not reported SR Alt Procedure Comments: Not reported SA ID: 7991

SA Cleanup Responsible: ST - STATE

SA Funding Elig Type:

SA Actual Cost: Not reported

Map ID MAP FINDINGS
Direction

Distance
Distance (ft.)
Elevation Site

Distance (ft.)

Elevation Site

EDR ID Number

Database(s)

EPA ID Number

VIPER BOATS (Continued) U001340506

SA Actual Completion Date:
SA Payment Date:
RAP Task ID:
RAP Cleanup Responsible ID:
Not reported
7992
ST - STATE

RAP Funding Elig Type: -

RAP Actual Cost:
RAP Actual Completion Date:
RAP Payment Date:
RAP Last Order Approved:
RA Task ID:
RA Cleanup Responsible:
Not reported
Not reported
7993
ST - STATE

RA Funding Elig Type: -

Ra Years to Complete: Not reported RA Actual Cost: Not reported

SRC Action Type: -

SRC Submit Date: Not reported SRC Review Date: Not reported

SRC Completion Status:

SRC Completion Status Dt: Not reported SRC Issue Date: Not reported SRC Comment: Not reported

UST:

Facility ID: 8945109
Facility Phone: (904) 481-2455
Facility Status: CLOSED

Facility Type: Fuel User / Non-retail Type Description: Fuel user/Non-retail

DEP Contrctr Own: No

Lat/Long (dms): 29 38 53 / 82 18 39

Positioning Method: UNVR

Owner:

Owner Id: 38305

Owner Name: VAUSE, NANCY
Owner Address: PO BOX 217
Owner Address 2: Not reported

Owner City,St,Zip: HAWTHORNE, FL 32640

Owner Contact: NANCY VAUSE Owner Phone: (904) 481-2455

Tank ld: 1
Vessel Indicator: TANK
Gallons: 200

Tank Location: UNDERGROUND
Substance: Leaded gas
Content Description: Leaded Gas
Install Date: Not reported
Status: Removed
Status Date: Not reported

Construction:

Construction Category: Not reported Construction Description: Not reported

Monitoring:

Direction
Distance
Distance (ft.)

Distance (ft.)

Elevation Site

EDR ID Number

Database(s)

EPA ID Number

VIPER BOATS (Continued)

Petro Monitoring Category: Not reported
Monitoring Description: Not reported

Piping:

Piping Category: Not reported Piping Description: Not reported

Tank Id: 2 Vessel Indicator: TANK Gallons: 200

Tank Location: UNDERGROUND
Substance: Leaded gas
Content Description: Leaded Gas
Install Date: Not reported
Status: Removed
Status Date: 30-JUN-1992

Construction:

Construction Category: Not reported Construction Description: Not reported

Monitoring:

Petro Monitoring Category: Not reported Monitoring Description: Not reported

Piping:

Piping Category: Not reported Piping Description: Not reported

Tank Id: 3 Vessel Indicator: TANK Gallons: 200

Tank Location: UNDERGROUND
Substance: Leaded gas
Content Description: Leaded Gas
Install Date: Not reported
Status: Removed
Status Date: 30-JUN-1992

Construction:

Construction Category: Not reported Construction Description: Not reported

Monitoring:

Petro Monitoring Category: Not reported Monitoring Description: Not reported

Piping:

Piping Category: Not reported Piping Description: Not reported

Tank Id: 4
Vessel Indicator: TANK

U001340506

MAP FINDINGS Map ID

Direction Distance Distance (ft.)

EDR ID Number Elevation Site Database(s) **EPA ID Number**

VIPER BOATS (Continued) U001340506

Gallons: 200

UNDERGROUND Tank Location: Leaded gas Substance: Content Description: Leaded Gas Install Date: Not reported Status: Removed 30-JUN-1992 Status Date:

Construction:

Construction Category: Not reported Construction Description: Not reported

Monitoring:

Petro Monitoring Category: Not reported Monitoring Description: Not reported

Piping:

Piping Category: Not reported Piping Description: Not reported

GAS DEPOT ALACHUA CO. FL \$101264586 wsw 801 S MAIN ST LUST N/A **AST**

1/4-1/2 GAINESVILLE, FL 32601

2302 ft.

66

ALACHUA CO. FL: Relative:

ACEPD Number: 0190-00 Lower

Exempt Facilities - No Hazardous Materials Stored Onsite Or Development Review Projects Class:

07/11/2002 Actual: Close Date: 140 ft. Tanks: Not reported

Last Inspection Dt:7/11/2002

ACEPD Number: 0190-01

Class: Regulated Hazardous Materials Facilities

Close Date: 04/27/1998 Tanks: Not reported Last Inspection Dt:4/27/1998

ACEPD Number: 0190-02

Class: Regulated Hazardous Materials Facilities

Close Date: 07/11/2002 Not reported Tanks: Last Inspection Dt.7/11/2002

ACEPD Number: 0190-11

Class: Regulated Hazardous Materials Facilities

10/26/1999 Close Date: Tanks: Not reported Last Inspection Dt:10/26/1999

ACEPD Number: 0190-21

Class: Regulated Hazardous Materials Facilities

Close Date: 07/11/2002 Tanks: Not reported Last Inspection Dt:7/11/2002

Direction
Distance
Distance (ft.)

Distance (ft.)

Elevation Site

EDR ID Number

Database(s)

EPA ID Number

GAS DEPOT (Continued) S101264586

LUST:

Region: STATE
Datum: 8518079
2nd Facility Addr: Not reported
District: Northeast District

Facility Status: CLOSED

Facility Type: A - Retail Station - Operator: PEARSON, STU Facility Phone: (352) 334-5072 Name Update: Not reported Address Update: 03-28-2002

Lat/Long (dms): 29 38 36.3722 / 82 19 28.032

Feature: Not reported Method: AGPS
Datum: 0
Section: 004
Township: 010
Range: 020

Score When Ranked: 10

Score Effective Date: 05-15-2006

Score When Ranked: 6
Facility Cleanup Rank: 12937
Related Party ID: 47795

Related Party Role: ACCOUNT OWNER

Related Party Begin: 03-12-2002

Related Party: GAINESVILLE CITY
Related Party Addr: PO BOX 490 MS 58

Related Party Addr 2: Not reported

Related Party City,St,Zip: GAINESVILLE, FL 32601

Related Prty Contact: STU PEARSON Related Party Phone: (352) 334-5072

RP Bad Address: No

Facscore:

10 Highest current score: Score Effective Date: 5/15/2006 Discharge Score Effective: 5/15/2006 Lat dd: 29 Lat mm: 38 36.3722 Lat ss: Long dd: 82 19 Long mm: Long ss: 28.032 CLOSED Facility Status: Facility Type: A - Retail Station

Facility Cleanup Status: ONGO Srp Stcm Related Party Id: 47795

Fprtc FacParty Related Type Id: ACCOUNT OWNER
Contact: STU PEARSON
Contact Company: GAINESVILLE CITY
Contact Address: PO BOX 490 MS 58
Contact City: GAINESVILLE

 Contact Stat:
 FL

 Contact Zip:
 32601

 Phone:
 3523345072

Bad Address Ind:

Direction
Distance
Distance (ft.)

Distance (ft.)

Elevation Site

EDR ID Number

EPA ID Number

GAS DEPOT (Continued) S101264586

Highest current score: 10 5/15/2006 Score Effective Date: Discharge Score Effective: 5/15/2006 29 Lat dd: Lat mm: 38 36.3722 Lat ss: Long dd: 82 Long mm: 19 Long ss: 28.032 CLOSED Facility Status: Facility Type: A - Retail Station

Facility Cleanup Status: ONGO Srp Stcm Related Party Id: 47795

Fprtc FacParty Related Type Id:PROPERTY OWNER
Contact: STU PEARSON
Contact Company: GAINESVILLE CITY
Contact Address: PO BOX 490 MS 58
Contact City: GAINESVILLE

 Contact Stat:
 FL

 Contact Zip:
 32601

 Phone:
 3523345072

Bad Address Ind: N

District: NED
Facility ID: 8518079
Discharge Date: 12-27-1988
Pct Discharge Combined With: Not reported

Cleanup Required: R - CLEANUP REQUIRED

Discharge Cleanup Status: RA - RA ONGOING

Disch Cleanup Status Dt: 10-09-2000
Cleanup Work Status: ACTIVE
Information Source: E - EDI
Other Source Description: Not reported

Eligibility Indicator: E

Site Manager: KUCHIBHOTL_P
Site Mgr End Date: Not reported

Tank Office: PCLP1 - Alachua County

Score When Ranked: 10
Score Effective Date: 05-15-2006
Facility Cleanup Rank: 12937
District: NED
Facility ID: 8518079
Discharge Date: 12-27-1988
Pct Discharge Combined With: Not reported

Cleanup Required: R - CLEANUP REQUIRED Discharge Cleanup Status: RA - RA ONGOING

Disch Cleanup Status Dt: 10-09-2000
Cleanup Work Status: ACTIVE
Information Source: E - EDI
Other Source Description: Not reported
Application Received Dt: 01-03-1989

Cleanup Program: E - EARLY DETECTION INCENTIVE

Eligibility Status: E - ELIGIBLE
Elig Status Date: 09-28-1989
Letter Of Intent Dt: Not reported
Elig Letter Sent: 09-28-1989

Redetermined: No

Direction
Distance
Distance (ft.)

Distance (ft.)

Elevation Site

EDR ID Number

EPA ID Number

GAS DEPOT (Continued) S101264586

Inspection Date: 03-30-1989
Site Manager: KUCHIBHOTL_P
Site Mgr End Date: Not reported

Tank Office: PCLP1 - Alachua County

Score When Ranked: Score Effective Date: 05-15-2006 Facility Cleanup Rank: 12937 Deductible Amount: Not reported Deductible Paid To Date: \$0.00 Co-Pay Amount: Not reported Co-Pay Paid To Date: \$0.00 Cap Amount: Not reported District: NED

Cap Amount: Not reported
District: NED
Facility ID: 8518079
Discharge Date: 12-27-1988
Pct Discharge Combined With: Not reported

Cleanup Required: R - CLEANUP REQUIRED Discharge Cleanup Status: RA - RA ONGOING

Disch Cleanup Status Dt: 10-09-2000
Cleanup Work Status: ACTIVE
Information Source: E - EDI
Other Source Description: Not reported
Elig Indicator: E - ELIGIBLE
Site Manager: KUCHIBHOTL_P
Site Mgr End Date: Not reported

Tank Office: PCLP1 - Alachua County

Score When Ranked: 10
Score Effective Date: 05-15-2006
Facility Cleanup Rank: 12937
Contaminated Drinking Wells: 0
Contaminated Monitoring Well: No
Contaminated Soil: Yes

Contaminated Soil.

Contaminated Surface Water: No
Contaminated Ground Water: No

Pollutant: A - LEADED GAS
Pollutant Other Description: Not reported
Gallons Discharged: Not reported
District: NED
Facility ID: 8518079
Discharge Date: 12-27-1988
Pct Discharge Combined With: Not reported

Cleanup Required: R - CLEANUP REQUIRED Discharge Cleanup Status: RA - RA ONGOING

Disch Cleanup Status Dt: 10-09-2000
Cleanup Work Status: ACTIVE
Information Source: E - EDI
Other Source Description: Not reported
Elig Indicator: E - ELIGIBLE
Site Manager: KUCHIBHOTL_P
Site Mgr End Date: Not reported

Tank Office: PCLP1 - Alachua County

Score When Ranked: 10
Score Effective Date: 05-15-2006
Facility Cleanup Rank: 12937
Contaminated Drinking Wells: 0
Contaminated Monitoring Well: No
Contaminated Soil: Yes

Direction
Distance
Distance (ft.)

Distance (ft.)

Elevation Site

EDR ID Number

EPA ID Number

GAS DEPOT (Continued) S101264586

Contaminated Surface Water: No Contaminated Ground Water: No

Pollutant: B - UNLEADED GAS
Pollutant Other Description: Not reported

Pollutant Other Description: Not reported Gallons Discharged: Not reported District: NED Facility ID: 8518079
Discharge Date: 12-27-1988
Pct Discharge Combined With: Not reported

Cleanup Required: R - CLEANUP REQUIRED Discharge Cleanup Status: RA - RA ONGOING

Disch Cleanup Status Dt: 10-09-2000
Cleanup Work Status: ACTIVE
Information Source: E - EDI
Other Source Description: Not reported
Elig Indicator: E - ELIGIBLE
Site Manager: KUCHIBHOTL_P
Site Mgr End Date: Not reported

Tank Office: PCLP1 - Alachua County

Score When Ranked: 10

Score Effective Date: 05-15-2006
Facility Cleanup Rank: 12937
Contaminated Drinking Wells: 0
Contaminated Monitoring Well: No
Contaminated Soil: Yes
Contaminated Surface Water: No
Contaminated Ground Water: No

Pollutant: M - FUEL OIL - ONSITE HEAT

Pollutant Other Description: Not reported Gallons Discharged: Not reported District: NED Facility ID: 8518079 Facility Status: CLOSED

Facility Type: A - Retail Station - Retail Station

Score When Ranked: 10
Discharge Date: 12-27-1988
Pct Discharge Combined With: Not reported

Cleanup Required: R - CLEANUP REQUIRED Discharge Cleanup Status: RA - RA ONGOING

Disch Cleanup Status Dt: 10-09-2000
Cleanup Work Status: ACTIVE
Eligibility Indicator: E

Site Manager: KUCHIBHOTL_P
Site Mgr End Date: Not reported

Tank Office: PCLP1 - Alachua County

SR Task ID: 8566

SR Cleanup Responsible: LP - LOCAL PROGRAM

SR Funding Elig Type:

SR Actual Cost:

SR Actual Completion Date:

SR Payment Date:

SR Oral Date:

SR Written Date:

Not reported

Yes

Soil Tonnage Removed: Not reported Soil Treatment: Not reported

MAP FINDINGS Map ID

Direction Distance Distance (ft.)

EDR ID Number Elevation Site Database(s) **EPA ID Number**

GAS DEPOT (Continued) S101264586

Other Treatment: Not reported SR Alt Procedure Recieved: Not reported SR Alt Procedure Status: Not reported SR Alt Procedure Status Date: Not reported SR Alt Procedure Comments: Not reported SA ID: 8567

SA Cleanup Responsible: LP - LOCAL PROGRAM

SA Funding Elig Type:

SA Actual Cost: Not reported SA Actual Completion Date: 07-03-1991 SA Payment Date: Not reported RAP Task ID: 8568

LP - LOCAL PROGRAM RAP Cleanup Responsible ID:

RAP Funding Elig Type:

RAP Actual Cost: Not reported **RAP Actual Completion Date:** Not reported RAP Payment Date: Not reported RAP Last Order Approved: Not reported RA Task ID: 8569

RA Cleanup Responsible: LP - LOCAL PROGRAM

RA Funding Elig Type:

Ra Years to Complete: Not reported **RA Actual Cost:** Not reported SRC Action Type:

SRC Submit Date: Not reported SRC Review Date: Not reported

SRC Completion Status:

SRC Completion Status Dt: Not reported SRC Issue Date: Not reported SRC Comment: Not reported

AST:

(352) 334-5072 Facility Phone: Facility Status: CLOSED Facility Type: **Retail Station** Type Description: **Retail Station**

DEP Contrctr Own: No

Lat/Long (dms): 29 38 40 / 82 19 30

Positioning Method: **AGPS**

Owner:

Owner Id: 47795

Owner Name: GAINESVILLE CITY Owner Address: PO BOX 490 MS 58

Owner Address 2: Not reported

Owner City, St, Zip: GAINESVILLE, FL 32601

Owner Contact: STU PEARSON Owner Phone: (352) 334-5072

Tank Id: 3 Gallons: 17000

ABOVEGROUND Tank Location: Unleaded gas Substance: Content Description: Unleaded Gas Not reported Install Date: Status: Closed in place

Direction
Distance
Distance (ft.)

Distance (ft.)

Elevation Site

EDR ID Number

EPA ID Number

GAS DEPOT (Continued) S101264586

Status Date: 01-JUN-2002

Construction:

Construction Category: Not reported Construction Description: Not reported

Monitoring:

Petro Monitoring Category: Not reported Monitoring Description: Not reported

Piping:

Piping Category: Not reported Piping Description: Not reported

Tank ld: 2 Gallons: 17000

Tank Location: ABOVEGROUND
Substance: Unleaded gas
Content Description: Unleaded Gas
Install Date: Not reported
Status: Closed in place
Status Date: 01-JUN-2002

Construction:

Construction Category: Not reported Construction Description: Not reported

Monitoring:

Petro Monitoring Category: Not reported Monitoring Description: Not reported

Piping:

Piping Category: Not reported Piping Description: Not reported

Tank ld: 1 Gallons: 20000

Tank Location: ABOVEGROUND
Substance: Unleaded gas
Content Description: Unleaded Gas
Install Date: Not reported
Status: Closed in place
Status Date: 01-JUN-2002

Construction:

Construction Category: Not reported Construction Description: Not reported

Monitoring:

Petro Monitoring Category: Not reported Monitoring Description: Not reported

Direction
Distance
Distance (ft.)

Distance (ft.)

Elevation Site

EDR ID Number

EPA ID Number

EPA ID Number

GAS DEPOT (Continued) S101264586

Piping:

Piping Category: Not reported Piping Description: Not reported

Q67 CORNER STATION INC ALACHUA CO. FL U001340029
WNW 223 S MAIN ST LUST N/A

1/4-1/2 GAINESVILLE, FL 32601 2330 ft.

Site 3 of 3 in cluster Q

Relative: Higher ALACHUA CO. FL: ACEPD Number: 0030

Actual: Class: Exempt Facilities - No Hazardous Materials Stored Onsite Or Development Review Projects

172 ft. Close Date: 11/06/1995 Tanks: Not reported Last Inspection Dt6/29/1993

LUST:

Region: STATE
Datum: 8500050
2nd Facility Addr: Not reported
District: Northeast District

Facility Status: CLOSED
Facility Type: A - Retail Station -

Operator: LINDA MCGURN
Facility Phone: (904) 376-3897
Name Update: 02-24-1997
Address Update: Not reported

Lat/Long (dms): 29 38 57.9478 / 82 19 28.9616

Feature: Not reported
Method: UNVR
Datum: 0
Section: 005
Township: 010
Range: 020

Score When Ranked: 79
Score Effective Date: 11-08-2005

Score When Ranked: 6
Facility Cleanup Rank: 12937
Related Party ID: 5328

Related Party Role: ACCOUNT OWNER
Related Party Rogin: 05-20-1994

Related Party Begin: 05-20-1994
Related Party: DAQUILA, CARL
Related Party Addr: 1443 NE 23RD AVE
Related Party Addr 2: Not reported

Related Party City, St, Zip: GAINESVILLE, FL 32609
Related Prty Contact: CARL C DAQUILA
Related Party Phone: (904) 376-3897

RP Bad Address: No

Facscore:

Highest current score: 79
Score Effective Date: 11/8/2005
Discharge Score Effective: 11/8/2005
Lat dd: 29
Lat mm: 38

UST

Direction
Distance
Distance (ft.)

Distance (ft.)

Elevation Site

EDR ID Number

EPA ID Number

CORNER STATION INC (Continued)

U001340029

 Lat ss:
 57.9478

 Long dd:
 82

 Long mm:
 19

 Long ss:
 28.9616

 Facility Status:
 CLOSED

 Facility Type:
 A - Retail Station

Facility Cleanup Status: ONGO Srp Stcm Related Party Id: 5328

Fprtc FacParty Related Type Id: ACCOUNT OWNER
Contact: CARL C DAQUILA
Contact Company: DAQUILA, CARL
Contact Address: 1443 NE 23RD AVE
Contact City: GAINESVILLE

 Contact Stat:
 FL

 Contact Zip:
 32609

 Phone:
 9043763897

Bad Address Ind: N

Highest current score: 79 11/8/2005 Score Effective Date: Discharge Score Effective: 11/8/2005 Lat dd: 29 Lat mm: 38 Lat ss: 57.9478 Long dd: 82 Long mm: 19 Long ss: 28.9616 Facility Status: **CLOSED** A - Retail Station Facility Type:

Facility Cleanup Status: ONGO Srp Stcm Related Party Id: 26917

Fprtc FacParty Related Type Id: PROPERTY OWNER
Contact: LINDA MCGURN
Contact Company: CORNER STATION INC

Contact Address: P O BOX 2900 Contact City: GAINESVILLE

 Contact Stat:
 FL

 Contact Zip:
 32602

 Phone:
 3523726172

Bad Address Ind: N

District: NED
Facility ID: 8500050
Discharge Date: 02-25-1988
Pct Discharge Combined With: Not reported
Cleanup Required: R - CLEANUP REQUIRED

Discharge Cleanup Status:

Disch Cleanup Status Dt:

Cleanup Work Status:

Information Source:

Other Source Description:

RA - RA ONGOING

12-06-2000

ACTIVE

E - EDI

Not reported

Eligibility Indicator:

Site Manager: KUCHIBHOTL_P
Site Mgr End Date: Not reported

Tank Office: PCLP1 - Alachua County

Score When Ranked: 79

Score Effective Date: 11-08-2005

Direction
Distance
Distance (ft.)

Distance (ft.)

Elevation Site

EDR ID Number

EPA ID Number

CORNER STATION INC (Continued)

U001340029

Facility Cleanup Rank: 12937
District: NED
Facility ID: 8500050
Discharge Date: 02-25-1988
Pct Discharge Combined With: Not reported

Cleanup Required: R - CLEANUP REQUIRED
Discharge Cleanup Status: RA - RA ONGOING
Disch Cleanup Status Dt: 12-06-2000

Cleanup Work Status: ACTIVE
Information Source: E - EDI
Other Source Description: Not reported
Application Received Dt: 02-25-1988

Cleanup Program: E - EARLY DETECTION INCENTIVE

Eligibility Status: E - ELIGIBLE
Elig Status Date: 04-14-1988
Letter Of Intent Dt: Not reported
Elig Letter Sent: 04-14-1988
Redetermined: No

Inspection Date: 03-24-1988
Site Manager: KUCHIBHOTL_P
Site Mgr End Date: Not reported

Tank Office: PCLP1 - Alachua County

Score When Ranked: Score Effective Date: 11-08-2005 Facility Cleanup Rank: 12937 Deductible Amount: Not reported Deductible Paid To Date: \$0.00 Co-Pay Amount: Not reported Co-Pay Paid To Date: \$0.00 Cap Amount: Not reported District: NED Facility ID: 8500050 Discharge Date: 02-25-1988 Pct Discharge Combined With: Not reported

Cleanup Required: R - CLEANUP REQUIRED Discharge Cleanup Status: RA - RA ONGOING

Disch Cleanup Status Dt: 12-06-2000
Cleanup Work Status: ACTIVE
Information Source: E - EDI
Other Source Description: Not reported
Elig Indicator: E - ELIGIBLE
Site Manager: KUCHIBHOTL_P
Site Mgr End Date: Not reported

Tank Office: PCLP1 - Alachua County

Score When Ranked: 79
Score Effective Date: 11-08-2005
Facility Cleanup Rank: 12937
Contaminated Drinking Wells: 0
Contaminated Monitoring Well: Yes
Contaminated Soil: No
Contaminated Surface Water: No
Contaminated Ground Water: Yes

Pollutant: Z - OTHER NON REGULATED

Pollutant Other Description: Not reported Gallons Discharged: Not reported District: NED Facility ID: 8500050

Direction Distance Distance (ft.)

EDR ID Number Elevation Site Database(s) **EPA ID Number**

CORNER STATION INC (Continued)

Facility Status: **CLOSED**

A - Retail Station - Retail Station Facility Type:

Score When Ranked: 79

Discharge Date: 02-25-1988 Pct Discharge Combined With: Not reported

R - CLEANUP REQUIRED Cleanup Required: Discharge Cleanup Status: RA - RA ONGOING

Disch Cleanup Status Dt: 12-06-2000 Cleanup Work Status: **ACTIVE** Eligibility Indicator:

Site Manager: KUCHIBHOTL_P Site Mgr End Date: Not reported

PCLP1 - Alachua County Tank Office:

SR Task ID: 8957 SR Cleanup Responsible: ST - STATE

SR Funding Elig Type:

SR Actual Cost: Not reported SR Actual Completion Date: Not reported SR Payment Date: Not reported SR Oral Date: Not reported SR Written Date: Not reported Not reported Soil Removal: Free Product Removal: Not reported Soil Tonnage Removed: Not reported Soil Treatment: Not reported Other Treatment: Not reported SR Alt Procedure Recieved: Not reported SR Alt Procedure Status: Not reported SR Alt Procedure Status Date: Not reported

SR Alt Procedure Comments: Not reported SA ID: 8958 ST - STATE

SA Cleanup Responsible:

SA Funding Elig Type: SA Actual Cost:

Not reported SA Actual Completion Date: Not reported SA Payment Date: Not reported RAP Task ID: 8959 RAP Cleanup Responsible ID: ST - STATE

RAP Funding Elig Type:

RAP Actual Cost: Not reported **RAP Actual Completion Date:** Not reported **RAP Payment Date:** Not reported RAP Last Order Approved: Not reported 8960 RA Task ID:

RA Cleanup Responsible: ST - STATE

RA Funding Elig Type:

Ra Years to Complete: Not reported **RA Actual Cost:** Not reported

SRC Action Type: SRC Submit Date:

Not reported SRC Review Date: Not reported

SRC Completion Status:

SRC Completion Status Dt: Not reported SRC Issue Date: Not reported SRC Comment: Not reported U001340029

Direction
Distance
Distance (ft.)

Distance (ft.)

Elevation Site

EDR ID Number

Database(s)

EPA ID Number

CORNER STATION INC (Continued)

U001340029

UST:

Facility ID: 8500050
Facility Phone: (904) 376-3897
Facility Status: CLOSED
Facility Type: Retail Station
Type Description: Retail Station

DEP Contrctr Own: No

Lat/Long (dms): 29 29 10 / 82 19 15

Positioning Method: UNVR

Owner:

Owner Id: 5328

Owner Name: DAQUILA, CARL
Owner Address: 1443 NE 23RD AVE

Owner Address 2: Not reported

Owner City,St,Zip: GAINESVILLE, FL 32609
Owner Contact: CARL C DAQUILA
Owner Phone: (904) 376-3897

Tank Id: 1
Vessel Indicator: TANK
Gallons: 1100

Tank Location: UNDERGROUND
Substance: Unleaded gas
Content Description: Unleaded Gas
Install Date: Not reported
Status: Removed
Status Date: 31-JAN-1989

Construction:

Construction Category: Not reported Construction Description: Not reported

Monitoring:

Petro Monitoring Category: Not reported Monitoring Description: Not reported

Piping:

Piping Category: Not reported Piping Description: Not reported

Tank Id: 2
Vessel Indicator: TANK
Gallons: 1990

Tank Location: UNDERGROUND
Substance: Unleaded gas
Content Description: Unleaded Gas
Install Date: Not reported
Status: Removed
Status Date: 31-JAN-1989

Construction:

Construction Category: Not reported Construction Description: Not reported

Direction
Distance
Distance (ft.)

Distance (ft.)

Elevation Site

EDR ID Number

EPA ID Number

CORNER STATION INC (Continued)

U001340029

Monitoring:

Petro Monitoring Category: Not reported Monitoring Description: Not reported

Piping:

Piping Category: Not reported Piping Description: Not reported

Tank Id: 3 Vessel Indicator: TANK Gallons: 1990

Tank Location: UNDERGROUND
Substance: Unleaded gas
Content Description: Unleaded Gas
Install Date: Not reported
Status: Removed
Status Date: 31-JAN-1989

Construction:

Construction Category: Not reported Construction Description: Not reported

Monitoring:

Petro Monitoring Category: Not reported Monitoring Description: Not reported

Piping:

Piping Category: Not reported Piping Description: Not reported

Tank Id: 4
Vessel Indicator: TANK
Gallons: 280

Tank Location: UNDERGROUND
Substance: Waste oil
Content Description: Waste Oil
Install Date: Not reported
Status: Removed
Status Date: 01-NOV-1995

Construction:

Construction Category: Not reported Construction Description: Not reported

Monitoring:

Petro Monitoring Category: Not reported Monitoring Description: Not reported

Piping:

Piping Category: Not reported Piping Description: Not reported

MAP FINDINGS Map ID

Direction Distance Distance (ft.)

EDR ID Number Elevation Site Database(s) **EPA ID Number**

CORNER STATION INC (Continued)

U001340029

Tank Id: 5 TANK Vessel Indicator: Gallons: 888

Tank Location: UNDERGROUND Substance: Kerosene Content Description: Kerosene Install Date: Not reported Status: Removed 01-NOV-1995 Status Date:

Construction:

Construction Category: Not reported Construction Description: Not reported

Monitoring:

Petro Monitoring Category: Not reported Monitoring Description: Not reported

Piping:

Not reported Piping Category: Piping Description: Not reported

U001340046 ALACHUA CO. FL **SWIFTY MART #634 1007 E UNIVERSITY AVE** LUST N/A 1/4-1/2 GAINESVILLE, FL 32605 **UST**

2454 ft.

68

ΝE

ALACHUA CO. FL: Relative: ACEPD Number: 0047 Higher

Class: Exempt Facilities - No Hazardous Materials Stored Onsite Or Development Review Projects

Actual: Close Date: Not reported 162 ft. Not reported Tanks: Last Inspection Dt:11/7/2001

LUST:

Region: STATE 8500083 Datum: 2nd Facility Addr: Not reported District: Northeast District Facility Status: **CLOSED**

A - Retail Station -Facility Type: Operator: Not reported Facility Phone: Not reported Name Update: 09-23-1999 Address Update: 04-15-1998

Lat/Long (dms): 29 39 5.945 / 82 18 46.9358

Feature: Not reported Method: **AGPS** Datum:

Section: Not reported Not reported Township: Range: Not reported Score When Ranked:

04-11-2006 Score Effective Date: Score When Ranked: Facility Cleanup Rank: 14364

Direction
Distance
Distance (ft.)

Distance (ft.)

Elevation Site

EDR ID Number

EPA ID Number

SWIFTY MART #634 (Continued)

U001340046

Related Party ID: 38096

Related Party Role: ACCOUNT OWNER

Related Party Begin: 11-21-2001

Related Party: E Z SERVE CONVENIENCE STORES INC
Related Party Addr: 1136 ZION CHURCH RD BLDG B #130

Related Party Addr 2: ATTN: TITAN MGMT GROUP
Related Party City, St, Zip: BRASELTON, GA 30517
Related Party Contact: DUSTIN R RUSCH
Related Party Phone: (868) 848-2887

RP Bad Address: No

Facscore:

Highest current score: 30 Score Effective Date: 4/11/2006 Discharge Score Effective: 4/11/2006 Lat dd: 29 Lat mm: 39 Lat ss: 5.945 Long dd: 82 Long mm: 18 46.9358 Long ss: Facility Status: CLOSED Facility Type: A - Retail Station

Facility Cleanup Status: APPL Srp Stcm Related Party Id: 38096

Fprtc FacParty Related Type Id: ACCOUNT OWNER Contact: DUSTIN R RUSCH

Contact Company: E Z SERVE CONVENIENCE STORES INC Contact Address: 1136 ZION CHURCH RD BLDG B #130

Contact City: BRASELTON Contact Stat: GA

Contact Zip: 30517 Phone: 8688482887

Bad Address Ind: N

District: NED
Facility ID: 8500083
Discharge Date: 12-08-1987
Pct Discharge Combined With: Not reported

Cleanup Required: R - CLEANUP REQUIRED

Discharge Cleanup Status: ENTD - ELIGIBLE - NO TASK LEVEL DATA

Disch Cleanup Status Dt: 10-09-2000
Cleanup Work Status: INACTIVE
Information Source: E - EDI
Other Source Description: Not reported

Eligibility Indicator: E

Site Manager: Not reported Site Mgr End Date: Not reported

Tank Office:

Score When Ranked:
Score Effective Date:
Constitute Cleanup Rank:
District:
NED
Facility ID:
Store Effective Date:
NED
Facility ID:
Store Effective Date:
NED
Facility ID:
Store Effective Date:
12-08-1987
Pct Discharge Combined With:
Not reported

Cleanup Required: R - CLEANUP REQUIRED

Discharge Cleanup Status: ENTD - ELIGIBLE - NO TASK LEVEL DATA

Direction
Distance
Distance (ft.)

Distance (ft.)

Elevation Site

EDR ID Number

EPA ID Number

SWIFTY MART #634 (Continued)

U001340046

Disch Cleanup Status Dt: 10-09-2000
Cleanup Work Status: INACTIVE
Information Source: E - EDI
Other Source Description: Not reported
Application Received Dt: 12-29-1987

Cleanup Program: E - EARLY DETECTION INCENTIVE

Eligibility Status: E - ELIGIBLE
Elig Status Date: 01-12-1989
Letter Of Intent Dt: 12-29-1987
Elig Letter Sent: 01-12-1989
Redetermined: No
Inspection Date: 12-29-1987

Inspection Date: 12-29-1987
Site Manager: Not reported
Site Mgr End Date: Not reported

Tank Office: Score When Ranked: 30

04-11-2006 Score Effective Date: Facility Cleanup Rank: 14364 Deductible Amount: Not reported Deductible Paid To Date: \$0.00 Co-Pay Amount: Not reported Co-Pay Paid To Date: \$0.00 Not reported Cap Amount: District: **NED** Facility ID: 8500083 Discharge Date: 12-08-1987 Pct Discharge Combined With: Not reported

Cleanup Required: R - CLEANUP REQUIRED

Discharge Cleanup Status: ENTD - ELIGIBLE - NO TASK LEVEL DATA

Disch Cleanup Status Dt: 10-09-2000
Cleanup Work Status: INACTIVE
Information Source: E - EDI
Other Source Description: Not reported
Elig Indicator: E - ELIGIBLE
Site Manager: Not reported
Site Mgr End Date: Not reported

Tank Office:
Score When Ranked:
Score Effective Date:
O4-11-2006
Facility Cleanup Rank:
Contaminated Drinking Wells:
Contaminated Monitoring Well:
Contaminated Soil:
No
Contaminated Surface Water:
Contaminated Ground Water:
Yes

Pollutant: Z - OTHER NON REGULATED

Pollutant Other Description: Not reported Gallons Discharged: Not reported District: NED Facility ID: 8500083 Facility Status: CLOSED

Facility Type: A - Retail Station - Retail Station

Score When Ranked: 30

Discharge Date: 12-08-1987
Pct Discharge Combined With: Not reported

Cleanup Required: R - CLEANUP REQUIRED

Discharge Cleanup Status: ENTD - ELIGIBLE - NO TASK LEVEL DATA

Direction
Distance
Distance (ft.)

Distance (ft.)

Elevation Site

EDR ID Number

EPA ID Number

SWIFTY MART #634 (Continued)

U001340046

Disch Cleanup Status Dt: 10-09-2000
Cleanup Work Status: INACTIVE

Eligibility Indicator: E

Site Manager: Not reported Site Mgr End Date: Not reported

Tank Office: -SR Task ID: 8926

SR Cleanup Responsible: RP - RESPONSIBLE PARTY

SR Funding Elig Type: -

SR Actual Cost: \$8,045.00
SR Actual Completion Date: 02-24-1988
SR Payment Date: 08-04-1989
SR Oral Date: Not reported
SR Written Date: Not reported
Soil Removal: Yes

Soil Removal: Yes
Free Product Removal: Yes
Soil Tonnage Removed: 30
Soil Treatment: Yes

Other Treatment:

SR Alt Procedure Recieved:

SR Alt Procedure Status:

SR Alt Procedure Status:

SR Alt Procedure Status Date:

SR Alt Procedure Comments:

SA ID:

SA Cleanur Responsible:

Not reported

Not reported

Not reported

8927

SA Cleanup Responsible: SA Funding Elig Type: -

SA Actual Cost:
SA Actual Completion Date:
SA Payment Date:
RAP Task ID:
RAP Cleanup Responsible ID:
Not reported
Not reported
8928
ST - STATE

RAP Funding Elig Type: -

RAP Actual Cost: Not reported
RAP Actual Completion Date: Not reported
RAP Payment Date: Not reported
RAP Last Order Approved: Not reported
RA Task ID: 8929

RA Cleanup Responsible: ST - STATE

RA Funding Elig Type: -

Ra Years to Complete: Not reported RA Actual Cost: Not reported

SRC Action Type: -

SRC Submit Date: Not reported SRC Review Date: Not reported

SRC Completion Status:

SRC Completion Status Dt: Not reported SRC Issue Date: Not reported SRC Comment: Not reported

UST:

Facility ID: 8500083
Facility Phone: Not reported
Facility Status: CLOSED
Facility Type: Retail Station
Type Description: Retail Station

DEP Contrctr Own: No

Lat/Long (dms): 29 39 5 / 82 18 47

Direction
Distance
Distance (ft.)

Distance (ft.)

Elevation Site

EDR ID Number

EPA ID Number

SWIFTY MART #634 (Continued)

U001340046

Positioning Method: AGPS

Owner:

Owner Id: 38096

Owner Name: E Z SERVE CONVENIENCE STORES INC
Owner Address: 1136 ZION CHURCH RD BLDG B #130

Owner Address 2: ATTN: TITAN MGMT GROUP
Owner City,St,Zip: BRASELTON, GA 30517
Owner Contact: DUSTIN R RUSCH
Owner Phone: (868) 848-2887

Tank ld: 1 Vessel Indicator: TANK Gallons: 4000

Tank Location: UNDERGROUND
Substance: Unleaded gas
Content Description: Unleaded Gas
Install Date: 01-JUL-1971
Status: Removed
Status Date: 28-FEB-1988

Construction:

Construction Category: Not reported Construction Description: Not reported

Monitoring:

Petro Monitoring Category: Not reported Monitoring Description: Not reported

Piping:

Piping Category: Not reported Piping Description: Not reported

Tank ld: 2 Vessel Indicator: TANK Gallons: 4000

Tank Location: UNDERGROUND
Substance: Leaded gas
Content Description: Leaded Gas
Install Date: 01-JUL-1971
Status: Removed
Status Date: 28-FEB-1988

Construction:

Construction Category: Not reported Construction Description: Not reported

Monitoring:

Petro Monitoring Category: Not reported Monitoring Description: Not reported

Piping:

Piping Category: Not reported Piping Description: Not reported

Direction
Distance
Distance (ft.)

Distance (ft.)

Elevation Site

EDR ID Number

Database(s)

EPA ID Number

SWIFTY MART #634 (Continued)

Tank ld: 3 Vessel Indicator: TANK Gallons: 4000

Tank Location: UNDERGROUND
Substance: Unleaded gas
Content Description: Unleaded Gas
Install Date: 01-JUL-1971
Status: Removed
Status Date: 28-FEB-1988

Construction:

Construction Category: Not reported Construction Description: Not reported

Monitoring:

Petro Monitoring Category: Not reported Monitoring Description: Not reported

Piping:

Piping Category: Not reported Piping Description: Not reported

Tank Id: 4
Vessel Indicator: TANK
Gallons: 4000

Tank Location: UNDERGROUND
Substance: Leaded gas
Content Description: Leaded Gas
Install Date: 01-JUL-1971
Status: Removed
Status Date: 28-FEB-1988

Construction:

Construction Category: Not reported Construction Description: Not reported

Monitoring:

Petro Monitoring Category: Not reported Monitoring Description: Not reported

Piping:

Piping Category: Not reported Piping Description: Not reported

Tank Id: 5 Vessel Indicator: TANK Gallons: 4000

Tank Location: UNDERGROUND
Substance: Unleaded gas
Content Description: Unleaded Gas
Install Date: 01-FEB-1988
Status: Removed
Status Date: 01-NOV-2001

U001340046

Direction
Distance
Distance (ft.)
Elevation Site

Distance (ft.)

Elevation Site

EDR ID Number

EPA ID Number

SWIFTY MART #634 (Continued)

U001340046

Construction:

Construction Category: Not reported Construction Description: Not reported

Monitoring:

Petro Monitoring Category: Not reported Monitoring Description: Not reported

Piping:

Piping Category: Not reported Piping Description: Not reported

Tank Id: 6
Vessel Indicator: TANK
Gallons: 4000

Tank Location: UNDERGROUND
Substance: Unleaded gas
Content Description: Unleaded Gas
Install Date: 01-FEB-1988
Status: Removed
Status Date: 01-NOV-2001

Construction:

Construction Category: Not reported Construction Description: Not reported

Monitoring:

Petro Monitoring Category: Not reported Monitoring Description: Not reported

Piping:

Piping Category: Not reported Piping Description: Not reported

Tank Id: 7
Vessel Indicator: TANK
Gallons: 4000

Tank Location: UNDERGROUND
Substance: Unleaded gas
Content Description: Unleaded Gas
Install Date: 01-FEB-1988
Status: Removed
Status Date: 01-NOV-2001

Construction:

Construction Category: Not reported Construction Description: Not reported

Monitoring:

Petro Monitoring Category: Not reported Monitoring Description: Not reported

MAP FINDINGS Map ID

Direction Distance Distance (ft.)

EDR ID Number Elevation Site Database(s) **EPA ID Number**

SWIFTY MART #634 (Continued)

U001340046

U001340183

N/A

Piping:

Piping Category: Not reported Piping Description: Not reported

Tank Id: 8 Vessel Indicator: TANK Gallons: 4000

Tank Location: **UNDERGROUND** Substance: Unleaded gas Unleaded Gas Content Description: 01-FEB-1988 Install Date: Status: Removed 01-NOV-2001 Status Date:

Construction:

Construction Category: Not reported Construction Description: Not reported

Monitoring:

Petro Monitoring Category: Not reported Monitoring Description: Not reported

Piping:

Piping Category: Not reported Piping Description: Not reported

69 **GAINESVILLE CITY REGIONAL TRANSIT SYS** SSW **100 SE 10TH AVE**

1/4-1/2 GAINESVILLE, FL 32601

2464 ft.

ALACHUA CO. FL: Relative: ACEPD Number: 0187 Lower

Class: Regulated Hazardous Materials Facilities

Actual: Close Date: Not reported 130 ft.

Tanks: Last Inspection Dt:1/24/2006

LUST:

STATE Region: Datum: 8518076 2nd Facility Addr: Not reported District: Northeast District

Facility Status: **OPEN**

Facility Type: H - Local Government -PAUL STARLING Operator: Facility Phone: (352) 334-2611 Name Update: Not reported Address Update: 09-17-1996

Lat/Long (dms): 29 38 29.3655 / 82 19 18.0151

Not reported Feature: Method: **AGPS** Datum: 0 009 Section:

ALACHUA CO. FL

LUST

UST

AST

Direction
Distance
Distance (ft.)

Distance (ft.)

Elevation Site

EDR ID Number

EPA ID Number

GAINESVILLE CITY REGIONAL TRANSIT SYS (Continued)

U001340183

Township: 10S Range: 20E

Score When Ranked:

Score Effective Date: 06-23-2004

Score When Ranked: 9
Facility Cleanup Rank: 11086
Related Party ID: 59321

Related Party Role: ACCOUNT OWNER

Related Party Begin: 01-13-2006

Related Party: GAINESVILLE CITY
Related Party Addr: PO BOX 490 STATION 5

Related Party Addr 2: Not reported

Related Party City, St, Zip: GAINESVILLE, FL 32602

Related Prty Contact: PAUL STARLING
Related Party Phone: (352) 334-2611
RP Bad Address: Not reported

Facscore:

Highest current score: Score Effective Date: 6/23/2004 Discharge Score Effective: 6/23/2004 Lat dd: 29 Lat mm: 38 Lat ss: 29.3655 Long dd: 82 19 Long mm: Long ss: 18.0151 Facility Status: OPEN

Facility Type: H - Local Government

Facility Cleanup Status: APPL Srp Stcm Related Party Id: 59321

Fprtc FacParty Related Type Id:ACCOUNT OWNER
Contact: PAUL STARLING
Contact Company: GAINESVILLE CITY
Contact Address: PO BOX 490 STATION 5

Contact City: GAINESVILLE

 Contact Stat:
 FL

 Contact Zip:
 32602

 Phone:
 3523342611

 Bad Address Ind:
 Not reported

District: NED
Facility ID: 8518076
Discharge Date: 01-29-1987
Pct Discharge Combined With: Not reported

Cleanup Required: R - CLEANUP REQUIRED

Discharge Cleanup Status: ENTD - ELIGIBLE - NO TASK LEVEL DATA

Disch Cleanup Status Dt: 10-09-2000
Cleanup Work Status: INACTIVE
Information Source: E - EDI
Other Source Description: Not reported

Eligibility Indicator:

Site Manager: Not reported Site Mgr End Date: Not reported

Tank Office: Score When Ranked: 9

Score Effective Date: 06-23-2004 Facility Cleanup Rank: 11086

Direction
Distance
Distance (ft.)

Distance (ft.)

Elevation Site

EDR ID Number

Database(s)

EPA ID Number

GAINESVILLE CITY REGIONAL TRANSIT SYS (Continued)

U001340183

District: NED
Facility ID: 8518076
Discharge Date: 01-29-1987
Pct Discharge Combined With: Not reported

Cleanup Required: R - CLEANUP REQUIRED

Discharge Cleanup Status: ENTD - ELIGIBLE - NO TASK LEVEL DATA

Disch Cleanup Status Dt: 10-09-2000
Cleanup Work Status: INACTIVE
Information Source: E - EDI
Other Source Description: Not reported
Application Received Dt: 02-05-1987

Cleanup Program: E - EARLY DETECTION INCENTIVE

Eligibility Status: E - ELIGIBLE
Elig Status Date: 08-03-1990
Letter Of Intent Dt: 07-23-1990
Elig Letter Sent: 08-03-1990
Redetermined: No

Inspection Date: 03-20-1987
Site Manager: Not reported
Site Mgr End Date: Not reported

Tank Office: Score When Ranked: 9

Score Effective Date: 06-23-2004 Facility Cleanup Rank: 11086 Deductible Amount: Not reported Deductible Paid To Date: \$0.00 Co-Pay Amount: Not reported Co-Pay Paid To Date: \$0.00 Cap Amount: Not reported District: NED Facility ID: 8518076 Discharge Date: 01-29-1987 Pct Discharge Combined With: Not reported

Cleanup Required: R - CLEANUP REQUIRED

Discharge Cleanup Status: ENTD - ELIGIBLE - NO TASK LEVEL DATA

Disch Cleanup Status Dt: 10-09-2000
Cleanup Work Status: INACTIVE
Information Source: E - EDI
Other Source Description: Not reported
Elig Indicator: E - ELIGIBLE
Site Manager: Not reported
Site Mgr End Date: Not reported

Tank Office: Score When Ranked: 9

Score Effective Date: 06-23-2004
Facility Cleanup Rank: 11086
Contaminated Drinking Wells: 0
Contaminated Monitoring Well: No
Contaminated Soil: Yes
Contaminated Surface Water: No
Contaminated Ground Water: No

Pollutant: D - VEHICULAR DIESEL

Pollutant Other Description:

Gallons Discharged:

District:

Facility ID:

Not reported

Not reported

NED

8518076

Facility Status:

OPEN

Map ID MAP FINDINGS
Direction

Direction
Distance
Distance (ft.)

Distance (ft.)

Elevation Site

EDR ID Number

Database(s)

EPA ID Number

GAINESVILLE CITY REGIONAL TRANSIT SYS (Continued)

U001340183

Facility Type: H - Local Government - Local Government

Score When Ranked: 9

Discharge Date: 01-29-1987
Pct Discharge Combined With: Not reported

Cleanup Required: R - CLEANUP REQUIRED

Discharge Cleanup Status: ENTD - ELIGIBLE - NO TASK LEVEL DATA

Disch Cleanup Status Dt: 10-09-2000
Cleanup Work Status: INACTIVE
Eligibility Indicator: E

Site Manager: Not reported Site Mgr End Date: Not reported

Tank Office: SR Task ID: 8570
SR Cleanup Responsible: SR Funding Elig Type: -

SR Actual Cost:

SR Actual Completion Date:

SR Payment Date:

SR Oral Date:

SR Written Date:

Not reported

Not reported

Not reported

Not reported

Not reported

Not reported

Soil Removal: Yes

Not reported Free Product Removal: Not reported Soil Tonnage Removed: Soil Treatment: Yes Other Treatment: 100 YD3 SR Alt Procedure Recieved: Not reported SR Alt Procedure Status: Not reported SR Alt Procedure Status Date: Not reported SR Alt Procedure Comments: Not reported SA ID: 8571

SA Cleanup Responsible: ST - STATE

SA Funding Elig Type:

SA Actual Cost:
SA Actual Completion Date:
SA Payment Date:
RAP Task ID:
RAP Cleanup Responsible ID:
Not reported
8572
ST - STATE

RAP Funding Elig Type: -

RAP Actual Cost:
RAP Actual Completion Date:
RAP Payment Date:
RAP Last Order Approved:
RATask ID:

Not reported
Not reported
Not reported
Not reported
Not reported
Not reported

RA Cleanup Responsible: ST - STATE

RA Funding Elig Type: -

Ra Years to Complete: Not reported RA Actual Cost: Not reported

SRC Action Type:

SRC Submit Date: Not reported SRC Review Date: Not reported

SRC Completion Status: -

SRC Completion Status Dt: Not reported SRC Issue Date: Not reported SRC Comment: Not reported

UST:

Facility ID: 8518076

Direction
Distance
Distance (ft.)

Distance (ft.)

Elevation Site

EDR ID Number

Database(s)

EPA ID Number

GAINESVILLE CITY REGIONAL TRANSIT SYS (Continued)

Facility Phone: (352) 334-2611

Facility Status: OPEN

Facility Type: Local Government Type Description: Local Government

DEP Contrctr Own: No

Lat/Long (dms): 29 38 31 / 82 19 17

Positioning Method: AGPS

Owner:

Owner Id: 59321

Owner Name: GAINESVILLE CITY
Owner Address: PO BOX 490 STATION 5

Owner Address 2: Not reported

Owner City,St,Zip: GAINESVILLE, FL 32602
Owner Contact: PAUL STARLING
Owner Phone: (352) 334-2611

Tank Id: 1
Vessel Indicator: TANK
Gallons: 10000

Tank Location: UNDERGROUND
Substance: Vehicular diesel
Content Description: Vehicular Diesel
Install Date: 01-JUN-1977
Status: Removed
Status Date: 31-MAR-1991

Construction:

Construction Category: Not reported Construction Description: Not reported

Monitoring:

Petro Monitoring Category: Not reported Monitoring Description: Not reported

Piping:

Piping Category: Not reported Piping Description: Not reported

Tank ld: 10 Vessel Indicator: TANK Gallons: 500

Tank Location: UNDERGROUND
Substance: Waste oil
Content Description: Waste Oil
Install Date: 01-JUN-1977
Status: Removed
Status Date: 01-FEB-2000

Construction:

Construction Category: Not reported Construction Description: Not reported

Monitoring:

Petro Monitoring Category: Not reported

U001340183

Direction
Distance
Distance (ft.)

Distance (ft.)

Elevation Site

EDR ID Number

Database(s)

EPA ID Number

GAINESVILLE CITY REGIONAL TRANSIT SYS (Continued)

U001340183

Monitoring Description: Not reported

Piping:

Piping Category: Not reported Piping Description: Not reported

Tank Id: 2 Vessel Indicator: TANK Gallons: 10000

Tank Location: UNDERGROUND
Substance: Vehicular diesel
Content Description: Vehicular Diesel
Install Date: 01-JUN-1977
Status: Removed
Status Date: 31-MAR-1991

Construction:

Construction Category: Not reported Construction Description: Not reported

Monitoring:

Petro Monitoring Category: Not reported Monitoring Description: Not reported

Piping:

Piping Category: Not reported Piping Description: Not reported

Tank ld: 3 Vessel Indicator: TANK Gallons: 10000

Tank Location: UNDERGROUND
Substance: Unleaded gas
Content Description: Unleaded Gas
Install Date: 01-JUN-1977
Status: Removed
Status Date: 31-MAR-1991

Construction:

Construction Category: Not reported Construction Description: Not reported

Monitoring:

Petro Monitoring Category: Not reported Monitoring Description: Not reported

Piping:

Piping Category: Not reported Piping Description: Not reported

Tank ld: 4
Vessel Indicator: TANK
Gallons: 10000

Direction
Distance
Distance (ft.)

Distance (ft.)

Elevation Site

EDR ID Number

EPA ID Number

GAINESVILLE CITY REGIONAL TRANSIT SYS (Continued)

U001340183

Tank Location: UNDERGROUND
Substance: Unleaded gas
Content Description: Unleaded Gas
Install Date: 01-JUN-1977
Status: Removed
Status Date: 31-MAR-1991

Construction:

Construction Category: Not reported Construction Description: Not reported

Monitoring:

Petro Monitoring Category: Not reported Monitoring Description: Not reported

Piping:

Piping Category: Not reported Piping Description: Not reported

Tank ld: 7
Vessel Indicator: TANK
Gallons: 10000

Tank Location: UNDERGROUND
Substance: Vehicular diesel
Content Description: Vehicular Diesel
Install Date: 01-DEC-1990
Status: In service
Status Date: Not reported

Construction:

Construction Category: Not reported Construction Description: Not reported

Monitoring:

Petro Monitoring Category: Not reported Monitoring Description: Not reported

Piping:

Piping Category: Not reported Piping Description: Not reported

Tank ld: 8
Vessel Indicator: TANK
Gallons: 10000

Tank Location: UNDERGROUND
Substance: Vehicular diesel
Content Description: Vehicular Diesel
Install Date: 01-DEC-1990
Status: In service
Status Date: Not reported

Construction:

Construction Category: Not reported Construction Description: Not reported

Direction
Distance
Distance (ft.)
Elevation Site

Distance (ft.)

Elevation Site

EDR ID Number

Database(s)

EPA ID Number

GAINESVILLE CITY REGIONAL TRANSIT SYS (Continued)

U001340183

Monitoring:

Petro Monitoring Category: Not reported Monitoring Description: Not reported

Piping:

Piping Category: Not reported Piping Description: Not reported

Tank Id: 9
Vessel Indicator: TANK
Gallons: 10000

Tank Location: UNDERGROUND
Substance: Vehicular diesel
Content Description: Vehicular Diesel
Install Date: 01-DEC-1990
Status: In service
Status Date: Not reported

Construction:

Construction Category: Not reported Construction Description: Not reported

Monitoring:

Petro Monitoring Category: Not reported Monitoring Description: Not reported

Piping:

Piping Category: Not reported Piping Description: Not reported

AST:

Facility Phone: (352) 334-2611

Facility Status: OPEN

Facility Type: Local Government Type Description: Local Government

DEP Contrctr Own: No

Lat/Long (dms): 29 38 31 / 82 19 17

Positioning Method: AGPS

Owner:

Owner Id: 59321

Owner Name: GAINESVILLE CITY
Owner Address: PO BOX 490 STATION 5

Owner Address 2: Not reported

Owner City,St,Zip: GAINESVILLE, FL 32602
Owner Contact: PAUL STARLING
Owner Phone: (352) 334-2611

Tank Id: 6
Gallons: 500

Tank Location: ABOVEGROUND Substance: New/lube oil Content Description: New/Lube Oil

Direction
Distance
Distance (ft.)

Distance (ft.)

Elevation Site

EDR ID Number

EPA ID Number

GAINESVILLE CITY REGIONAL TRANSIT SYS (Continued)

U001340183

Install Date: Not reported Status: In service Status Date: Not reported

Construction:

Construction Category: Not reported Construction Description: Not reported

Monitoring:

Petro Monitoring Category: Not reported Monitoring Description: Not reported

Piping:

Piping Category: Not reported Piping Description: Not reported

Tank Id: 5 Gallons: 500

Tank Location: ABOVEGROUND
Substance: New/lube oil
Content Description: New/Lube Oil
Install Date: Not reported
Status: In service
Status Date: Not reported

Construction:

Construction Category: Not reported Construction Description: Not reported

Monitoring:

Petro Monitoring Category: Not reported Monitoring Description: Not reported

Piping:

Piping Category: Not reported Piping Description: Not reported

70 SCRUGGS & CARMICHAEL PROPERTY

NW 1 SE FIRST AVE

1/4-1/2 GAINESVILLE, FL 32601

2590 ft.

Relative: LUST:

Higher Region: STATE

Datum: 9801380

Actual: 2nd Facility Addr: Not reported
176 ft. District: Northeast District

Facility Status: CLOSED

Facility Type: X - Contamination Site -

Operator: Not reported Facility Phone: Not reported Name Update: Not reported Address Update: Not reported

LUST

AST

S104979835

N/A

Direction
Distance
Distance (ft.)

Distance (ft.)

Elevation Site

EDR ID Number

EPA ID Number

SCRUGGS & CARMICHAEL PROPERTY (Continued)

Lat/Long (dms): 29 39 2.9438 / 82 19 29.1443

Feature: Not reported
Method: Not reported
Datum: Not reported
Section: Not reported
Township: Not reported
Range: Not reported
Score When Ranked: 9

Score Effective Date: 12-21-2005

Score When Ranked: 5
Facility Cleanup Rank: 14364
Related Party ID: 48513

Related Party Role: PROPERTY OWNER

Related Party Begin: 03-16-1999
Related Party: BRASWELL, JEFF
Related Party Addr: 1 SE FIRST AVE
Related Party Addr 2: Not reported

Related Party City, St, Zip: GAINESVILLE, FL 32601
Related Prty Contact: JEFF BRASWELL
Related Party Phone: (352) 376-5242
RP Bad Address: Not reported

Facscore:

Highest current score: 9

Score Effective Date: 12/21/2005 Discharge Score Effective: 12/21/2005

 Lat dd:
 29

 Lat mm:
 39

 Lat ss:
 2.9438

 Long dd:
 82

 Long mm:
 19

 Long ss:
 29.1443

 Facility Status:
 CLOSED

Facility Type: X - Contamination Site

Facility Cleanup Status: ONGO Srp Stcm Related Party Id: 48513

Fprtc FacParty Related Type Id:PROPERTY OWNER
Contact: JEFF BRASWELL
Contact Company: BRASWELL, JEFF
Contact Address: 1 SE FIRST AVE
Contact City: GAINESVILLE

Contact Stat: FL
Contact Zip: 32601
Phone: 3523765242
Bad Address Ind: Not reported

District: NED
Facility ID: 9801380
Discharge Date: 01-11-1999
Pct Discharge Combined With: Not reported

Cleanup Required: R - CLEANUP REQUIRED Discharge Cleanup Status: RA - RA ONGOING

Disch Cleanup Status Dt: 09-08-2003 Cleanup Work Status: ACTIVE

Information Source: D - DISCHARGE NOTIFICATION

Other Source Description: Not reported

Eligibility Indicator:

Site Manager: DOHANEY_T

S104979835

MAP FINDINGS Map ID

Direction Distance Distance (ft.)

EDR ID Number Elevation Site Database(s) **EPA ID Number**

SCRUGGS & CARMICHAEL PROPERTY (Continued)

Site Mgr End Date: Not reported

Tank Office: PCNED - Northeast District

Score When Ranked: 9

Score Effective Date: 12-21-2005 Facility Cleanup Rank: 14364 District: Not reported Facility ID: Not reported Discharge Date: Not reported Pct Discharge Combined With: Not reported Cleanup Required: Not reported Discharge Cleanup Status: Not reported Disch Cleanup Status Dt: Not reported Cleanup Work Status: Not reported Information Source: Not reported Other Source Description: Not reported Application Received Dt: Not reported Not reported Cleanup Program: Eligibility Status: Not reported Elig Status Date: Not reported Letter Of Intent Dt: Not reported Elig Letter Sent: Not reported Not reported Redetermined: Inspection Date: Not reported Site Manager: Not reported Site Mgr End Date: Not reported Tank Office: Not reported Score When Ranked: Not reported Score Effective Date: Not reported Facility Cleanup Rank: Not reported Deductible Amount: Not reported Not reported Deductible Paid To Date: Co-Pay Amount: Not reported Co-Pay Paid To Date: Not reported Cap Amount: Not reported

Pct Discharge Combined With: Not reported R - CLEANUP REQUIRED Cleanup Required: Discharge Cleanup Status: RA - RA ONGOING

Disch Cleanup Status Dt: 09-08-2003 Cleanup Work Status: **ACTIVE**

Information Source: D - DISCHARGE NOTIFICATION

NED 9801380

01-11-1999

Other Source Description: Not reported Elig Indicator: I - INELIGIBLE Site Manager: DOHANEY_T Site Mgr End Date: Not reported

Tank Office: PCNED - Northeast District

Score When Ranked:

District:

Facility ID:

Discharge Date:

Score Effective Date: 12-21-2005 Facility Cleanup Rank: 14364 Contaminated Drinking Wells: Not reported Contaminated Monitoring Well: Yes Contaminated Soil: Yes Not reported Contaminated Surface Water:

Contaminated Ground Water: Yes

Pollutant: M - FUEL OIL - ONSITE HEAT S104979835

Direction
Distance
Distance (ft.)

Distance (ft.)

Elevation Site

EDR ID Number

Database(s)

EPA ID Number

SCRUGGS & CARMICHAEL PROPERTY (Continued)

S104979835

Pollutant Other Description: Not reported Gallons Discharged: Not reported District: NED 9801380 Facility Status: CLOSED

Facility Type: X - Contamination Site - Contamination Site

Score When Ranked: 9

Discharge Date: 01-11-1999
Pct Discharge Combined With: Not reported

Cleanup Required: R - CLEANUP REQUIRED Discharge Cleanup Status: RA - RA ONGOING

Disch Cleanup Status Dt: 09-08-2003
Cleanup Work Status: ACTIVE
Eligibility Indicator: I

Site Manager: DOHANEY_T Site Mgr End Date: Not reported

Tank Office: PCNED - Northeast District

SR Task ID: Not reported

SR Cleanup Responsible: - SR Funding Elig Type: -

SR Actual Cost: Not reported SR Actual Completion Date: Not reported SR Payment Date: Not reported SR Oral Date: Not reported SR Written Date: Not reported Not reported Soil Removal: Free Product Removal: Not reported Soil Tonnage Removed: Not reported Soil Treatment: Not reported Other Treatment: Not reported SR Alt Procedure Recieved: Not reported SR Alt Procedure Status: Not reported SR Alt Procedure Status Date: Not reported SR Alt Procedure Comments: Not reported SA ID: 61994

SA Cleanup Responsible: RP - RESPONSIBLE PARTY

SA Funding Elig Type:

RAP Actual Cost:

RAP Actual Completion Date:

RAP Payment Date:

RAP Last Order Approved:

RA Task ID:

RA Cleanup Responsible:

RA Funding Elig Type:

Not reported

Not reported

71910

-

Ra Years to Complete: Not reported RA Actual Cost: Not reported

SRC Action Type: -

SRC Submit Date: Not reported SRC Review Date: Not reported

SRC Completion Status: -

SRC Completion Status Dt: Not reported

Distance (ft.)

Distance (ft.)

Elevation Site

EDR ID Number

EPA ID Number

SCRUGGS & CARMICHAEL PROPERTY (Continued)

SRC Issue Date: Not reported SRC Comment: Not reported

AST:

Facility Phone: Not reported Facility Status: CLOSED

Facility Type: Contamination Site / Prior TK Location

Type Description: Contamination Site

DEP Contrctr Own: No

Lat/Long (dms): Not reported Positioning Method: Not reported

Tank ld: 1 Gallons: 260

Tank Location: ABOVEGROUND
Substance: Diesel-emergen generator
Content Description: Emerg Generator Diesel

Install Date: Not reported Status: Removed Status Date: 19-MAR-1999

Construction:

Construction Category: Not reported Construction Description: Not reported

Monitoring:

Petro Monitoring Category: Not reported Monitoring Description: Not reported

Piping:

Piping Category: Not reported Piping Description: Not reported

71 FL ROCK INDUSTRIES INC-DENNY DIV LUST WSW 924 S MAIN ST UST

1/2-1 GAINESVILLE, FL 32601 AST 2676 ft. WASTEWATER

Relative: LUST:

Lower Region: STATE
Datum: 8518100

Actual: 2nd Facility Addr: Not reported
134 ft. District: Northeast District

Facility Status: OPEN

Facility Type: C - Fuel user/Non-retail -

Operator: KEN NOEL
Facility Phone: (352) 376-6491
Name Update: 08-07-2002
Address Update: 12-12-1996

Lat/Long (dms): 29 38 32.9675 / 82 19 36.2784

Feature: Not reported Method: AGPS Datum: 0 Section: 008 Township: 10S

U001545855

N/A

S104979835

Direction
Distance
Distance (ft.)

Distance (ft.)

Elevation Site

EDR ID Number

EPA ID Number

FL ROCK INDUSTRIES INC-DENNY DIV (Continued)

U001545855

Range: 20E

Score When Ranked: 5

Score Effective Date: 02-25-2003

Score When Ranked: 5
Facility Cleanup Rank: 14364
Related Party ID: 7551

Related Party Role: ACCOUNT OWNER

Related Party Begin: 06-18-1997

Related Party: FL ROCK INDUSTRIES INC

Related Party Addr: PO BOX 4667

Related Party Addr 2: ATTN: HUGH PERRY-CONCRETE GROUP

Related Party City, St, Zip: JACKSONVILLE, FL 32202

Related Prty Contact: HUGH PERRY Related Party Phone: (904) 355-1781 540

RP Bad Address: No

Facscore:

Facility Status:

Highest current score: Score Effective Date: 2/25/2003 Discharge Score Effective: 2/25/2003 Lat dd: 29 38 Lat mm: Lat ss: 32.9675 Long dd: 82 Long mm: 19 Long ss: 36.2784

Facility Type: C - Fuel user/Non-retail

Facility Cleanup Status: APPL Srp Stcm Related Party Id: 7551

Fprtc FacParty Related Type Id:ACCOUNT OWNER Contact: HUGH PERRY

Contact Company: FL ROCK INDUSTRIES INC

OPEN

Contact Address: PO BOX 4667 Contact City: JACKSONVILLE

 Contact Stat:
 FL

 Contact Zip:
 32202

 Phone:
 9043551781

Bad Address Ind: N

District: NED
Facility ID: 8518100
Discharge Date: 09-06-1988
Pct Discharge Combined With: Not reported

Cleanup Required: R - CLEANUP REQUIRED

Discharge Cleanup Status: ENTD - ELIGIBLE - NO TASK LEVEL DATA

Disch Cleanup Status Dt: 10-09-2000
Cleanup Work Status: INACTIVE
Information Source: E - EDI
Other Source Description: Not reported

Eligibility Indicator: E

Site Manager: Not reported Site Mgr End Date: Not reported

Tank Office: Score When Ranked: 5

Score Effective Date: 02-25-2003
Facility Cleanup Rank: 14364
District: NED

Direction
Distance
Distance (ft.)

Distance (ft.)

Elevation Site

EDR ID Number

EPA ID Number

FL ROCK INDUSTRIES INC-DENNY DIV (Continued)

U001545855

Facility ID: 8518100
Discharge Date: 09-06-1988
Pct Discharge Combined With: Not reported

Cleanup Required: R - CLEANUP REQUIRED

Discharge Cleanup Status: ENTD - ELIGIBLE - NO TASK LEVEL DATA

Disch Cleanup Status Dt: 10-09-2000
Cleanup Work Status: INACTIVE
Information Source: E - EDI
Other Source Description: Not reported
Application Received Dt: 09-16-1988

Cleanup Program: E - EARLY DETECTION INCENTIVE

Eligibility Status: E - ELIGIBLE
Elig Status Date: 12-19-1988
Letter Of Intent Dt: Not reported
Elig Letter Sent: 12-19-1988
Redetermined: No
Inspection Date: 11-09-1988

Inspection Date: 11-09-1988
Site Manager: Not reported
Site Mgr End Date: Not reported

Tank Office: -

Score When Ranked: 5
Score Effective Date: 02-25-2003
Facility Cleanup Rank: 14364
Deductible Amount: Not reported
Deductible Paid To Date: \$0.00
Co-Pay Amount: Not reported
Co-Pay Paid To Date: \$0.00
Cap Amount: Not reported
Not reported

Co-Pay Paid To Date: \$0.00
Cap Amount: Not reported
District: NED
Facility ID: 8518100
Discharge Date: 09-06-1988
Pct Discharge Combined With: Not reported

Cleanup Required: R - CLEANUP REQUIRED

Discharge Cleanup Status: ENTD - ELIGIBLE - NO TASK LEVEL DATA

Disch Cleanup Status Dt: 10-09-2000
Cleanup Work Status: INACTIVE
Information Source: E - EDI
Other Source Description: Not reported
Elig Indicator: E - ELIGIBLE
Site Manager: Not reported
Site Mgr End Date: Not reported

Tank Office: Score When Ranked: 5

Score Effective Date: 02-25-2003
Facility Cleanup Rank: 14364
Contaminated Drinking Wells: 0
Contaminated Monitoring Well: No
Contaminated Soil: Yes
Contaminated Surface Water: No
Contaminated Ground Water: No

Pollutant: D - VEHICULAR DIESEL

Pollutant Other Description:

Gallons Discharged:

District:

Facility ID:

Not reported

Not reported

NED

8518100

Facility Status:

OPEN

Facility Type: C - Fuel user/Non-retail - Fuel user/Non-retail

Direction
Distance
Distance (ft.)

Distance (ft.)

Elevation Site

EDR ID Number

Database(s)

EPA ID Number

FL ROCK INDUSTRIES INC-DENNY DIV (Continued)

U001545855

Score When Ranked: 5

Discharge Date: 09-06-1988
Pct Discharge Combined With: Not reported

Cleanup Required: R - CLEANUP REQUIRED

Discharge Cleanup Status: ENTD - ELIGIBLE - NO TASK LEVEL DATA

Disch Cleanup Status Dt: 10-09-2000
Cleanup Work Status: INACTIVE
Eligibility Indicator: E

Site Manager: Not reported Site Mgr End Date: Not reported

Tank Office: SR Task ID: 8539
SR Cleanup Responsible: ST - STATE

SR Funding Elig Type: -

SR Actual Cost: Not reported SR Actual Completion Date: Not reported Not reported SR Payment Date: SR Oral Date: Not reported SR Written Date: Not reported Soil Removal: Not reported Free Product Removal: Not reported Not reported Soil Tonnage Removed: Soil Treatment: Not reported Other Treatment: Not reported Not reported SR Alt Procedure Recieved: SR Alt Procedure Status: Not reported SR Alt Procedure Status Date: Not reported SR Alt Procedure Comments: Not reported SA ID: 8540

SA Cleanup Responsible: ST - STATE

SA Funding Elig Type: -

SA Actual Cost:
SA Actual Completion Date:
SA Payment Date:
RAP Task ID:
RAP Cleanup Responsible ID:
Not reported
Not reported
S541
ST - STATE

RAP Funding Elig Type: -

RAP Actual Cost:

RAP Actual Completion Date:

RAP Payment Date:

RAP Last Order Approved:

Not reported

Not reported

Not reported

RA Task ID: 8542

RA Cleanup Responsible: ST - STATE

RA Funding Elig Type:

Ra Years to Complete: Not reported RA Actual Cost: Not reported

SRC Action Type:

SRC Submit Date: Not reported SRC Review Date: Not reported

SRC Completion Status:

SRC Completion Status Dt: Not reported SRC Issue Date: Not reported SRC Comment: Not reported

UST:

Facility ID: 8518100 Facility Phone: (352) 376-6491

Direction
Distance
Distance (ft.)

Distance (ft.)

Elevation Site

EDR ID Number

Database(s)

EPA ID Number

FL ROCK INDUSTRIES INC-DENNY DIV (Continued)

Facility Status: OPEN

Facility Type: Fuel User / Non-retail Type Description: Fuel user/Non-retail

DEP Contrctr Own: No

Lat/Long (dms): 29 38 40 / 82 19 46

Positioning Method: AGPS

Owner:

Owner Id: 7551

Owner Name: FL ROCK INDUSTRIES INC

Owner Address: PO BOX 4667

Owner Address 2: ATTN: HUGH PERRY-CONCRETE GROUP

Owner City, St, Zip: JACKSONVILLE, FL 32202

Owner Contact: HUGH PERRY
Owner Phone: (904) 355-1781

Tank Id: 1
Vessel Indicator: TANK
Gallons: 6000

Tank Location: UNDERGROUND
Substance: Unleaded gas
Content Description: Unleaded Gas
Install Date: 01-JUL-1967
Status: Removed
Status Date: 30-JUN-1988

Construction:

Construction Category: Not reported Construction Description: Not reported

Monitoring:

Petro Monitoring Category: Not reported Monitoring Description: Not reported

Piping:

Piping Category: Not reported Piping Description: Not reported

Tank ld: 2 Vessel Indicator: TANK Gallons: 6000

Tank Location: UNDERGROUND
Substance: Vehicular diesel
Content Description: Vehicular Diesel
Install Date: 01-JUL-1967
Status: Removed
Status Date: 30-JUN-1988

Construction:

Construction Category: Not reported Construction Description: Not reported

Monitoring:

Petro Monitoring Category: Not reported Monitoring Description: Not reported

U001545855

Direction
Distance
Distance (ft.)

Distance (ft.)

Elevation Site

EDR ID Number

Database(s)

EPA ID Number

FL ROCK INDUSTRIES INC-DENNY DIV (Continued)

U001545855

Piping:

Piping Category: Not reported Piping Description: Not reported

Tank Id: 3 Vessel Indicator: TANK Gallons: 300

Tank Location: UNDERGROUND
Substance: Waste oil
Content Description: Waste Oil
Install Date: 01-JUL-1980
Status: Removed
Status Date: 31-MAR-1991

Construction:

Construction Category: Not reported Construction Description: Not reported

Monitoring:

Petro Monitoring Category: Not reported Monitoring Description: Not reported

Piping:

Piping Category: Not reported Piping Description: Not reported

AST:

Facility Phone: (352) 376-6491

Facility Status: OPEN

Facility Type: Fuel User / Non-retail Type Description: Fuel user/Non-retail

DEP Contrctr Own: No

Lat/Long (dms): 29 38 40 / 82 19 46

Positioning Method: AGPS

Owner:

Owner Id: 7551

Owner Name: FL ROCK INDUSTRIES INC

Owner Address: PO BOX 4667

Owner Address 2: ATTN: HUGH PERRY-CONCRETE GROUP

Owner City,St,Zip: JACKSONVILLE, FL 32202

Owner Contact: HUGH PERRY Owner Phone: (904) 355-1781

Tank Id: 2R1 Gallons: 4000

Tank Location: ABOVEGROUND
Substance: Unleaded gas
Content Description: Unleaded Gas
Install Date: 01-MAY-1988
Status: In service
Status Date: Not reported

Direction
Distance
Distance (ft.)

Distance (ft.)

Elevation Site

EDR ID Number

Database(s)

EPA ID Number

FL ROCK INDUSTRIES INC-DENNY DIV (Continued)

U001545855

Construction:

Construction Category: Not reported Construction Description: Not reported

Monitoring:

Petro Monitoring Category: Not reported Monitoring Description: Not reported

Piping:

Piping Category: Not reported Piping Description: Not reported

Tank Id: 1R1 Gallons: 12000

Tank Location: ABOVEGROUND
Substance: Vehicular diesel
Content Description: Vehicular Diesel
Install Date: 01-MAY-1988
Status: In service
Status Date: Not reported

Construction:

Construction Category: Not reported Construction Description: Not reported

Monitoring:

Petro Monitoring Category: Not reported Monitoring Description: Not reported

Piping:

Piping Category: Not reported Piping Description: Not reported

WASTEWATER:

Flag: INDUSTRIAL
District Office: NED
Facility ID: FLG110100

NPDES Permitted Site: Yes

Facility Type: Concrete Batch GP

Status: Active - Existing, permitted facility/site for which effluent,

reclaimed water or wastewater residual discharge into the environment

and/or monitoring is taking place.

Facility Address: Not reported

Owner Type: Any private, non-government organization.

Permit Capacity: Not reported Domestic Water Class: Not reported

Party Name: Hugh Perry, Environmental Director

Company Name: Florida Rock Industries Inc.

RP Address: 155 E 21st St RP Address 2: P.O. BOX 4667

PR City,Stat,Zip: Jacksonville FL 32206-2104

Telephone: 9043551781

MAP FINDINGS Map ID

Direction Distance Distance (ft.)

EDR ID Number Elevation Site Database(s) **EPA ID Number**

FL ROCK INDUSTRIES INC-DENNY DIV (Continued)

U001545855

1000323394

FINDS

LUST

FLD043864784

Email: Not reported 1/19/2005 Issue Date: 1/18/2010 **Expiration Date:** DOC Description: Generic Permit Treatment: Wet Retention

R72 GAINESVILLE MARINE INC ALACHUA CO. FL ΝE **1030 E UNIVERSITY AVE** RCRA-SQG GAINESVILLE, FL 32601 1/2-1 2696 ft.

Site 1 of 2 in cluster R

Relative: Higher

ALACHUA CO. FL: ACEPD Number: 0774

Actual: Class: Exempt Facilities - No Hazardous Materials Stored Onsite Or Development Review Projects

160 ft. Close Date: 09/15/1993 Not reported Tanks: Last Inspection Dt9/15/1993

RCRAInfo:

EPA ID:

L D HAMILTON Owner:

> (904) 378-1591 FLD043864784

Contact: Not reported Classification: **Small Quantity Generator**

TSDF Activities: Not reported

Violation Status: No violations found

FINDS:

Other Pertinent Environmental Activity Identified at Site

RCRAInfo is a national information system that supports the Resource Conservation and Recovery Act (RCRA) program through the tracking of events and activities related to facilities that generate, transport, and treat, store, or dispose of hazardous waste. RCRAInfo allows RCRA program staff to track the notification, permit, compliance, and corrective action activities required under RCRA.

LUST:

Region: STATE 9400361 Datum: 2nd Facility Addr: Not reported District: Northeast District

Facility Status: CLOSED

Facility Type: X - Contamination Site -MR LYNN D HAMILTON Operator:

Facility Phone: Not reported Name Update: Not reported Address Update: Not reported

Lat/Long (dms): 29 39 7.824 / 82 18 44.2258

Not reported Feature: Method: Not reported

MAP FINDINGS Map ID

Direction Distance Distance (ft.)

EDR ID Number Elevation Site Database(s) **EPA ID Number**

GAINESVILLE MARINE INC (Continued)

1000323394

Datum:

Section: Not reported Township: Not reported Range: Not reported Score When Ranked:

Score Effective Date: 02-25-2003 Score When Ranked: Not reported Facility Cleanup Rank: Not reported Related Party ID: 9287

Related Party Role: PROPERTY OWNER

Related Party Begin: 03-30-1994

Related Party: HAMILTON, LYNN D Related Party Addr: 311 N ST CLAIR ST

Related Party Addr 2: Not reported Related Party City, St, Zip: STARKE, FL 32091 Related Prty Contact: MR LYNN D HAMILTON

(000) 000-0000 Related Party Phone:

RP Bad Address: No District: NED 9400361 Facility ID: Discharge Date: 07-19-1993 Pct Discharge Combined With: Not reported

R - CLEANUP REQUIRED Cleanup Required: Discharge Cleanup Status: **SRCR - SRCR COMPLETE**

Disch Cleanup Status Dt: 07-29-1994 Cleanup Work Status: **COMPLETED** Information Source: Z - OTHER Other Source Description: **AUDIT** Eligibility Indicator:

Site Manager: Not reported Site Mgr End Date: Not reported

Tank Office: Score When Ranked:

Score When Ranked:

Score Effective Date: 02-25-2003 Facility Cleanup Rank: Not reported Not reported District: Facility ID: Not reported Discharge Date: Not reported Pct Discharge Combined With: Not reported Cleanup Required: Not reported Not reported Discharge Cleanup Status: Disch Cleanup Status Dt: Not reported Cleanup Work Status: Not reported Information Source: Not reported Other Source Description: Not reported Application Received Dt: Not reported Cleanup Program: Not reported Eligibility Status: Not reported Elig Status Date: Not reported Letter Of Intent Dt: Not reported Elig Letter Sent: Not reported Redetermined: Not reported Inspection Date: Not reported Site Manager: Not reported Site Mgr End Date: Not reported Tank Office: Not reported

Not reported

Direction
Distance
Distance (ft.)

Distance (ft.)

Elevation Site

EDR ID Number

Database(s)

EPA ID Number

GAINESVILLE MARINE INC (Continued)

1000323394

Score Effective Date: Not reported Facility Cleanup Rank: Not reported Not reported Deductible Amount: Deductible Paid To Date: Not reported Co-Pay Amount: Not reported Co-Pay Paid To Date: Not reported Cap Amount: Not reported District: NED Facility ID: 9400361 Discharge Date: 07-19-1993 Pct Discharge Combined With: Not reported

Cleanup Required: R - CLEANUP REQUIRED Discharge Cleanup Status: SRCR - SRCR COMPLETE

Disch Cleanup Status Dt: 07-29-1994
Cleanup Work Status: COMPLETED
Information Source: Z - OTHER
Other Source Description: AUDIT
Elig Indicator: E - ELIGIBLE
Site Manager: Not reported
Site Mgr End Date: Not reported

Tank Office: Score When Ranked: 6

Score Effective Date: 02-25-2003
Facility Cleanup Rank: Not reported

Contaminated Drinking Wells: 0
Contaminated Monitoring Well: Yes
Contaminated Soil: Yes
Contaminated Surface Water: No
Contaminated Ground Water: Yes

Pollutant: B - UNLEADED GAS
Pollutant Other Description: Not reported

College Discharged: Not reported

Gallons Discharged: Not reported
District: NED
Facility ID: 9400361
Discharge Date: 07-19-1993
Pct Discharge Combined With: Not reported

Cleanup Required: R - CLEANUP REQUIRED
Discharge Cleanup Status: SRCR - SRCR COMPLETE

Disch Cleanup Status Dt: 07-29-1994
Cleanup Work Status: COMPLETED
Information Source: Z - OTHER
Other Source Description: AUDIT
Elig Indicator: E - ELIGIBLE
Site Manager: Not reported
Site Mgr End Date: Not reported

Tank Office: Score When Ranked: 6

Score Effective Date: 02-25-2003 Facility Cleanup Rank: Not reported

Contaminated Drinking Wells: 0
Contaminated Monitoring Well: Yes
Contaminated Soil: Yes
Contaminated Surface Water: No
Contaminated Ground Water: Yes

Pollutant: D - VEHICULAR DIESEL

Pollutant Other Description: Not reported Gallons Discharged: Not reported

Direction
Distance
Distance (ft.)

Distance (ft.)

Elevation Site

EDR ID Number

EPA ID Number

GAINESVILLE MARINE INC (Continued)

1000323394

District: NED
Facility ID: 9400361
Discharge Date: 07-19-1993
Pct Discharge Combined With: Not reported

Cleanup Required: R - CLEANUP REQUIRED
Discharge Cleanup Status: SRCR - SRCR COMPLETE

Disch Cleanup Status Dt: 07-29-1994
Cleanup Work Status: COMPLETED
Information Source: Z - OTHER
Other Source Description: AUDIT
Elig Indicator: E - ELIGIBLE
Site Manager: Not reported
Site Mgr End Date: Not reported

Tank Office: Score When Ranked: 6

Score Effective Date: 02-25-2003
Facility Cleanup Rank: Not reported

Contaminated Drinking Wells: 0
Contaminated Monitoring Well: Yes
Contaminated Soil: Yes
Contaminated Surface Water: No
Contaminated Ground Water: Yes

Pollutant: L - WASTE OIL
Pollutant Other Description: Not reported
Gallons Discharged: Not reported
District: NED
Facility ID: 9400361
Facility Status: CLOSED

Facility Type: X - Contamination Site - Contamination Site

Score When Ranked: 6

Discharge Date: 07-19-1993
Pct Discharge Combined With: Not reported

Cleanup Required: R - CLEANUP REQUIRED Discharge Cleanup Status: SRCR - SRCR COMPLETE

Disch Cleanup Status Dt: 07-29-1994 Cleanup Work Status: COMPLETED

Eligibility Indicator:

Site Manager: Not reported Site Mgr End Date: Not reported

Tank Office: -

SR Task ID: Not reported

SR Cleanup Responsible: - SR Funding Elig Type: -

Not reported SR Actual Cost: SR Actual Completion Date: Not reported SR Payment Date: Not reported SR Oral Date: Not reported SR Written Date: Not reported Soil Removal: Not reported Free Product Removal: Not reported Soil Tonnage Removed: Not reported Soil Treatment: Not reported Other Treatment: Not reported SR Alt Procedure Recieved: Not reported SR Alt Procedure Status: Not reported SR Alt Procedure Status Date: Not reported SR Alt Procedure Comments: Not reported

Direction
Distance
Distance (ft.)

Distance (ft.)

Elevation Site

EDR ID Number

EPA ID Number

EPA ID Number

GAINESVILLE MARINE INC (Continued)

1000323394

SA ID: 7786 SA Cleanup Responsible: -SA Funding Elig Type: -

RAP Actual Cost:

RAP Actual Completion Date:

RAP Payment Date:

RAP Last Order Approved:

RA Task ID:

RA Cleanup Responsible:

Not reported

Not reported

7788

-

RA Cleanup Responsible: RA Funding Elig Type: Ra Years to Complete: 1

RA Actual Cost: Not reported

SRC Action Type: SRCR - SITE REHABILITATION COMPLETION REPORT

 SRC Submit Date:
 06-27-1994

 SRC Review Date:
 07-29-1994

 SRC Completion Status:
 A - APPROVED

 SRC Completion Status Dt:
 07-29-1994

 SRC Issue Date:
 07-29-1994

 SRC Comment:
 Not reported

ALACHUA CNTY SCHOOL BD-J WILLIAMS ELEM

ALACHUA CO. FL U001340379

LUST N/A

GAINESVILLE, FL 32601 UST

1/2-1 2848 ft.

73

East

Relative: ALACHUA CO. FL:

Lower ACEPD Number: 0429-00

1245 SE 7TH AVE

Class: Exempt Facilities - No Hazardous Materials Stored Onsite Or Development Review Projects

Actual: Close Date: Not reported 143 ft. Tanks: Not reported

Last Inspection Dt:11/19/1999

LUST:

Region: STATE
Datum: 8735777
2nd Facility Addr: Not reported
District: Northeast District
Facility Status: CLOSED

Facility Status: CLOSED

Facility Type: I - County Government -

Operator: ALACHUA COUNTY SCHOOL BOARD

9

Facility Phone: (904) 395-0555 Name Update: 07-02-2003 Address Update: Not reported

Lat/Long (dms): 29 38 43.3372 / 82 18 30.1592

Feature: Not reported
Method: UNVR
Datum: 0
Section: 004
Township: 010
Range: 20E
Score When Ranked:

TC1975568.1s Page 192

Direction
Distance
Distance (ft.)

Distance (ft.)

Elevation Site

EDR ID Number

EPA ID Number

ALACHUA CNTY SCHOOL BD-J WILLIAMS ELEM (Continued)

U001340379

Score Effective Date: 09-14-2005 Score When Ranked: 5

Facility Cleanup Rank: 14364 Related Party ID: 392

Related Party Role: ACCOUNT OWNER

Related Party Begin: 10-26-1987

Related Party: ALACHUA CNTY SCHOOL BD
Related Party Addr: 1800 SE HAWTHORNE RD
Related Party Addr 2: ATTN: PAULA DAVIS
Related Party City, St, Zip: GAINESVILLE, FL 32641

Related Prty Contact: PAULA DAVIS Related Party Phone: (352) 955-7602 237

RP Bad Address: No

Facscore:

Facility Status:

Highest current score: 9 Score Effective Date: 9/14/2005 9/14/2005 Discharge Score Effective: Lat dd: Lat mm: 38 Lat ss: 43.3372 82 Long dd: Long mm: 18 Long ss: 30.1592

Facility Type: I - County Government

Facility Cleanup Status: APPL Srp Stcm Related Party Id: 392

Fprtc FacParty Related Type Id:ACCOUNT OWNER Contact: PAULA DAVIS

Contact Company: ALACHUA CNTY SCHOOL BD
Contact Address: 1800 SE HAWTHORNE RD

CLOSED

Contact City: GAINESVILLE

 Contact Stat:
 FL

 Contact Zip:
 32641

 Phone:
 3529557602

Bad Address Ind: N

District: NED
Facility ID: 8735777
Discharge Date: 12-01-1988
Pct Discharge Combined With: Not reported

Cleanup Required: R - CLEANUP REQUIRED

Discharge Cleanup Status: ENTD - ELIGIBLE - NO TASK LEVEL DATA

Disch Cleanup Status Dt: 10-09-2000
Cleanup Work Status: INACTIVE
Information Source: E - EDI
Other Source Description: Not reported

Eligibility Indicator: E

Site Manager: Not reported Site Mgr End Date: Not reported

Tank Office: Score When Ranked: 9

Score Effective Date: 09-14-2005
Facility Cleanup Rank: 14364
District: NED
Facility ID: 8735777
Discharge Date: 12-01-1988

Direction
Distance
Distance (ft.)

Distance (ft.)

Elevation Site

EDR ID Number

EPA ID Number

ALACHUA CNTY SCHOOL BD-J WILLIAMS ELEM (Continued)

U001340379

Pct Discharge Combined With: Not reported

Cleanup Required: R - CLEANUP REQUIRED

Discharge Cleanup Status: ENTD - ELIGIBLE - NO TASK LEVEL DATA

Disch Cleanup Status Dt: 10-09-2000
Cleanup Work Status: INACTIVE
Information Source: E - EDI
Other Source Description: Not reported
Application Received Dt: 12-21-1988

Cleanup Program: E - EARLY DETECTION INCENTIVE

Eligibility Status: E - ELIGIBLE
Elig Status Date: 09-14-1989
Letter Of Intent Dt: Not reported
Elig Letter Sent: 09-14-1989
Redetermined: No

Inspection Date: 05-10-1988
Site Manager: Not reported
Site Mgr End Date: Not reported

Tank Office: Score When Ranked: 9

09-14-2005 Score Effective Date: Facility Cleanup Rank: 14364 Deductible Amount: Not reported Deductible Paid To Date: \$0.00 Co-Pay Amount: Not reported Co-Pay Paid To Date: \$0.00 Cap Amount: Not reported District: NED Facility ID: 8735777 Discharge Date: 12-01-1988

Pct Discharge Combined With: Not reported Cleanup Required: R - CLEANUP REQUIRED

Discharge Cleanup Status: ENTD - ELIGIBLE - NO TASK LEVEL DATA

Disch Cleanup Status Dt: 10-09-2000
Cleanup Work Status: INACTIVE
Information Source: E - EDI
Other Source Description: Not reported
Elig Indicator: E - ELIGIBLE
Site Manager: Not reported
Site Mgr End Date: Not reported

Tank Office: Score When Ranked: 9

Score Effective Date: 09-14-2005
Facility Cleanup Rank: 14364
Contaminated Drinking Wells: 0
Contaminated Monitoring Well: No
Contaminated Soil: Yes
Contaminated Surface Water: No
Contaminated Ground Water: No

Pollutant: Z - OTHER NON REGULATED

Pollutant Other Description: Not reported Gallons Discharged: Not reported District: NED Facility ID: 8735777 Facility Status: CLOSED

Facility Type: I - County Government - County Government

Score When Ranked: 9

Discharge Date: 12-01-1988

Direction
Distance
Distance (ft.)

Distance (ft.)

Elevation Site

EDR ID Number

EPA ID Number

ALACHUA CNTY SCHOOL BD-J WILLIAMS ELEM (Continued)

U001340379

Pct Discharge Combined With: Not reported

Cleanup Required: R - CLEANUP REQUIRED

Discharge Cleanup Status: ENTD - ELIGIBLE - NO TASK LEVEL DATA

Disch Cleanup Status Dt: 10-09-2000
Cleanup Work Status: INACTIVE
Eligibility Indicator: E

Site Manager: Not reported Site Mgr End Date: Not reported

Tank Office: SR Task ID: 8216
SR Cleanup Responsible: ST - STATE

SR Funding Elig Type:

SR Actual Cost: Not reported SR Actual Completion Date: Not reported SR Payment Date: Not reported SR Oral Date: Not reported SR Written Date: Not reported Soil Removal: Not reported Free Product Removal: Not reported Soil Tonnage Removed: Not reported Not reported Soil Treatment: Not reported Other Treatment: SR Alt Procedure Recieved: Not reported SR Alt Procedure Status: Not reported SR Alt Procedure Status Date: Not reported SR Alt Procedure Comments: Not reported

SA ID: 8217

SA Cleanup Responsible: ST - STATE

SA Funding Elig Type:

SA Actual Cost:
SA Actual Completion Date:
SA Payment Date:
RAP Task ID:
RAP Cleanup Responsible ID:
Not reported
8218
ST - STATE

RAP Funding Elig Type: -

RAP Actual Cost:

RAP Actual Completion Date:

RAP Payment Date:

RAP Last Order Approved:

Not reported

Not reported

Not reported

Not reported

RA Task ID: 8219

RA Cleanup Responsible: ST - STATE

RA Funding Elig Type:

Ra Years to Complete: Not reported RA Actual Cost: Not reported

SRC Action Type:

SRC Submit Date: Not reported SRC Review Date: Not reported

SRC Completion Status: -

SRC Completion Status Dt: Not reported SRC Issue Date: Not reported SRC Comment: Not reported

UST:

Facility ID: 8735777
Facility Phone: (904) 395-0555
Facility Status: CLOSED

Facility Type: County Government

Direction
Distance
Distance (ft.)

Distance (ft.)

Elevation Site

EDR ID Number

EPA ID Number

ALACHUA CNTY SCHOOL BD-J WILLIAMS ELEM (Continued)

U001340379

Type Description: County Government

DEP Contrctr Own: No

Lat/Long (dms): 29 38 47 / 82 20 16

Positioning Method: UNVR

Owner:

Owner Id: 392

Owner Name: ALACHUA CNTY SCHOOL BD
Owner Address: 1800 SE HAWTHORNE RD
Owner Address 2: ATTN: PAULA DAVIS
Owner City,St,Zip: GAINESVILLE, FL 32641

Owner Contact: PAULA DAVIS
Owner Phone: (352) 955-7602

Tank Id: 1
Vessel Indicator: TANK
Gallons: 550

Tank Location: UNDERGROUND
Substance: Fuel oil-on site heat
Content Description: Fuel Oil - Onsite Heat

Install Date: Not reported Status: Removed Status Date: 30-JUN-1987

Construction:

Construction Category: Not reported Construction Description: Not reported

Monitoring:

Petro Monitoring Category: Not reported Monitoring Description: Not reported

Piping:

Piping Category: Not reported Piping Description: Not reported

Tank ld: 2 Vessel Indicator: TANK Gallons: 550

Tank Location: UNDERGROUND Substance: Fuel oil-on site heat Content Description: Fuel Oil - Onsite Heat

Install Date: Not reported Status: Removed Status Date: 30-JUN-1987

Construction:

Construction Category: Not reported Construction Description: Not reported

Monitoring:

Petro Monitoring Category: Not reported Monitoring Description: Not reported

Direction
Distance
Distance (ft.)

Distance (ft.)

Elevation Site

EDR ID Number

EPA ID Number

ALACHUA CNTY SCHOOL BD-J WILLIAMS ELEM (Continued)

U001340379

Piping:

Piping Category: Not reported Piping Description: Not reported

Tank Id: 3
Vessel Indicator: TANK
Gallons: 1000

Tank Location: UNDERGROUND
Substance: Fuel oil-on site heat
Content Description: Fuel Oil - Onsite Heat

Install Date: Not reported Status: Removed Status Date: 30-JUN-1987

Construction:

Construction Category: Not reported Construction Description: Not reported

Monitoring:

Petro Monitoring Category: Not reported Monitoring Description: Not reported

Piping:

Piping Category: Not reported Piping Description: Not reported

Tank Id: 4
Vessel Indicator: TANK
Gallons: 550

Tank Location: UNDERGROUND
Substance: Fuel oil-on site heat
Content Description: Fuel Oil - Onsite Heat

Install Date: Not reported Status: Removed Status Date: 30-JUN-1987

Construction:

Construction Category: Not reported Construction Description: Not reported

Monitoring:

Petro Monitoring Category: Not reported Monitoring Description: Not reported

Piping:

Piping Category: Not reported Piping Description: Not reported

Direction
Distance
Distance (ft.)

Distance (ft.)

Elevation Site

EDR ID Number

EPA ID Number

R74 CHEVRON-FRANKS EASTSIDE ALACHUA CO. FL U001340150
NE 1059 E UNIVERSITY AVE LUST N/A

1/2-1 GAINESVILLE, FL 32601

2878 ft.

Site 2 of 2 in cluster R

Relative: Higher

ALACHUA CO. FL: ACEPD Number: 0153

Actual: Class: Exempt Facilities - No Hazardous Materials Stored Onsite Or Development Review Projects

159 ft. Close Date: 05/09/1989
Tanks: Not reported
Last Inspection Dt5/9/1989

LUST:

Region: STATE
Datum: 8500271
2nd Facility Addr: Not reported
District: Northeast District
Facility Status: CLOSED

Facility Type: A - Retail Station Operator: FRONTERA F P
Facility Phone: (904) 371-2228
Name Update: 01-30-2006
Address Update: Not reported

Lat/Long (dms): 29 39 4.9902 / 82 18 43.0029

Feature: Not reported
Method: UNVR
Datum: 0
Section: 004
Township: 10S
Range: 20E
Score When Ranked:

Score When Ranked: 6
Score Effective Date: 02-25-2003

Score When Ranked: 6
Facility Cleanup Rank: 12937
Related Party ID: 5859

Related Party Role: ACCOUNT OWNER

Related Party Begin: 06-22-1994

Related Party: ADVANCE AUTO PARTS INC Related Party Addr: 4900 S FRONTAGE RD

Related Party Addr 2: ATTN: BILL HENDERSON (TRANS DEPT)

Related Party City,St,Zip: LAKELAND, FL 33815
Related Prty Contact: FRANK MCFARLAND
Related Party Phone: (863) 687-9226

RP Bad Address: No

Facscore:

Highest current score: 6
Score Effective Date: 2/25/2003

Discharge Score Effective: 2/25/2003 Lat dd: 29 Lat mm: 39 Lat ss: 4.9902 Long dd: 82 Long mm: 18 Long ss: 43.0029 Facility Status: **CLOSED** Facility Type: A - Retail Station

Facility Cleanup Status: ONGO

UST

Direction Distance Distance (ft.)

Distance (ft.)

Elevation Site

EDR ID Number

EPA ID Number

CHEVRON-FRANKS EASTSIDE (Continued)

Srp Stcm Related Party Id: 5859

Fprtc FacParty Related Type Id:ACCOUNT OWNER
Contact: FRANK MCFARLAND
Contact Company: ADVANCE AUTO PARTS INC
Contact Address: 4900 S FRONTAGE RD

 Contact City:
 LAKELAND

 Contact Stat:
 FL

 Contact Zip:
 33815

 Phone:
 8636879226

Bad Address Ind: N

District: NED
Facility ID: 8500271
Discharge Date: 06-20-1988
Pct Discharge Combined With: Not reported

Cleanup Required: R - CLEANUP REQUIRED Discharge Cleanup Status: SA - SA ONGOING

Disch Cleanup Status Dt: 10-19-2001
Cleanup Work Status: ACTIVE
Information Source: E - EDI
Other Source Description: Not reported
Eligibility Indicator: E

Site Manager: HOWELL_K Site Mgr End Date: 03-06-2002

Tank Office: PCLP - Local Program

Score When Ranked:

Score Effective Date: 02-25-2003
Facility Cleanup Rank: 12937
District: NED
Facility ID: 8500271
Discharge Date: 06-20-1988
Pct Discharge Combined With: Not reported

Cleanup Required: R - CLEANUP REQUIRED Discharge Cleanup Status: SA - SA ONGOING

Disch Cleanup Status Dt: 10-19-2001
Cleanup Work Status: ACTIVE
Information Source: E - EDI
Other Source Description: Not reported
Application Received Dt: 06-21-1988

Cleanup Program: E - EARLY DETECTION INCENTIVE

Eligibility Status: E - ELIGIBLE
Elig Status Date: 09-26-1988
Letter Of Intent Dt: Not reported
Elig Letter Sent: 09-26-1988
Redetermined: No

Inspection Date: 08-17-1988
Site Manager: HOWELL_K
Site Mgr End Date: 03-06-2002

Tank Office: PCLP - Local Program

Score When Ranked:

Score Effective Date: 02-25-2003
Facility Cleanup Rank: 12937
Deductible Amount: Not reported
Deductible Paid To Date: \$0.00
Co-Pay Amount: Not reported
Co-Pay Paid To Date: \$0.00
Cap Amount: Not reported

U001340150

Direction
Distance
Distance (ft.)

Distance (ft.)

Elevation Site

EDR ID Number

EPA ID Number

CHEVRON-FRANKS EASTSIDE (Continued)

U001340150

District: NED
Facility ID: 8500271
Discharge Date: 06-20-1988
Pct Discharge Combined With: Not reported

Cleanup Required: R - CLEANUP REQUIRED Discharge Cleanup Status: SA - SA ONGOING

Disch Cleanup Status Dt: 10-19-2001
Cleanup Work Status: ACTIVE
Information Source: E - EDI
Other Source Description: E - ELIGIBLE
Site Manager: HOWELL_K
Site Mgr End Date: 03-06-2002

Tank Office: PCLP - Local Program

Score When Ranked: 6

Score Effective Date: 02-25-2003
Facility Cleanup Rank: 12937
Contaminated Drinking Wells: 0
Contaminated Monitoring Well: Yes
Contaminated Soil: No
Contaminated Surface Water: No
Contaminated Ground Water: Yes

Pollutant: A - LEADED GAS
Pollutant Other Description: Not reported
Gallons Discharged: Not reported
District: NED
Facility ID: 8500271
Discharge Date: 06-20-1988
Pct Discharge Combined With: Not reported

Cleanup Required: R - CLEANUP REQUIRED Discharge Cleanup Status: SA - SA ONGOING

Disch Cleanup Status Dt: 10-19-2001
Cleanup Work Status: ACTIVE
Information Source: E - EDI
Other Source Description: Not reported
Elig Indicator: E - ELIGIBLE
Site Manager: HOWELL_K
Site Mgr End Date: 03-06-2002

Tank Office: PCLP - Local Program

Score When Ranked: 6

Score Effective Date: 02-25-2003
Facility Cleanup Rank: 12937
Contaminated Drinking Wells: 0
Contaminated Monitoring Well: Yes
Contaminated Soil: No
Contaminated Surface Water: No
Contaminated Ground Water: Yes

Pollutant: B - UNLEADED GAS

Pollutant Other Description: Not reported Gallons Discharged: Not reported District: NED Facility ID: 8500271 Facility Status: CLOSED

Facility Type: A - Retail Station - Retail Station

Score When Ranked: 6

Discharge Date: 06-20-1988
Pct Discharge Combined With: Not reported

Direction Distance Distance (ft.)

EDR ID Number Elevation Site Database(s) **EPA ID Number**

CHEVRON-FRANKS EASTSIDE (Continued)

U001340150

Cleanup Required: R - CLEANUP REQUIRED Discharge Cleanup Status: SA - SA ONGOING

Disch Cleanup Status Dt: 10-19-2001 Cleanup Work Status: ACTIVE Eligibility Indicator: Ε

Site Manager: HOWELL_K Site Mgr End Date: 03-06-2002

Tank Office: PCLP - Local Program

SR Task ID: 8638 SR Cleanup Responsible: ST - STATE

SR Funding Elig Type:

SR Actual Cost: Not reported SR Actual Completion Date: Not reported SR Payment Date: Not reported SR Oral Date: Not reported SR Written Date: Not reported Not reported Soil Removal: Free Product Removal: Not reported Soil Tonnage Removed: Not reported Soil Treatment: Not reported Other Treatment: Not reported Not reported SR Alt Procedure Recieved: SR Alt Procedure Status: Not reported SR Alt Procedure Status Date: Not reported SR Alt Procedure Comments: Not reported SA ID: 8639

SA Cleanup Responsible: ST - STATE

SA Funding Elig Type:

SA Actual Cost: Not reported SA Actual Completion Date: Not reported SA Payment Date: Not reported RAP Task ID: 8640 RAP Cleanup Responsible ID: ST - STATE

RAP Funding Elig Type:

RAP Actual Cost: Not reported RAP Actual Completion Date: Not reported **RAP Payment Date:** Not reported RAP Last Order Approved: Not reported RA Task ID: 8641

RA Cleanup Responsible: ST - STATE

RA Funding Elig Type:

Ra Years to Complete: Not reported **RA Actual Cost:** Not reported

SRC Action Type:

SRC Submit Date: Not reported SRC Review Date: Not reported

SRC Completion Status:

SRC Completion Status Dt: Not reported SRC Issue Date: Not reported SRC Comment: Not reported

UST:

Facility ID: 8500271 Facility Phone: (904) 371-2228 Facility Status: **CLOSED** Facility Type: Retail Station Type Description: Retail Station

Direction
Distance
Distance (ft.)

Distance (ft.)

Elevation Site

EDR ID Number

EPA ID Number

CHEVRON-FRANKS EASTSIDE (Continued)

U001340150

DEP Contrctr Own: No

Lat/Long (dms): 29 39 5 / 82 18 43

Positioning Method: UNVR

Owner:

Owner Id: 5859

Owner Name: ADVANCE AUTO PARTS INC
Owner Address: 4900 S FRONTAGE RD

Owner Address 2: ATTN: BILL HENDERSON (TRANS DEPT)

Owner City,St,Zip: LAKELAND, FL 33815 Owner Contact: FRANK MCFARLAND Owner Phone: (863) 687-9226

Tank ld: 1
Vessel Indicator: TANK
Gallons: 3000

Tank Location: UNDERGROUND
Substance: Leaded gas
Content Description: Leaded Gas
Install Date: Not reported
Status: Removed
Status Date: 31-MAY-1989

Construction:

Construction Category: Not reported Construction Description: Not reported

Monitoring:

Petro Monitoring Category: Not reported Monitoring Description: Not reported

Piping:

Piping Category: Not reported Piping Description: Not reported

Tank Id: 2
Vessel Indicator: TANK
Gallons: 2000

Tank Location: UNDERGROUND
Substance: Unleaded gas
Content Description: Unleaded Gas
Install Date: Not reported
Status: Removed
Status Date: 31-MAY-1989

Construction:

Construction Category: Not reported Construction Description: Not reported

Monitoring:

Petro Monitoring Category: Not reported Monitoring Description: Not reported

Piping:

Piping Category: Not reported

MAP FINDINGS Map ID

Direction Distance Distance (ft.)

EDR ID Number Elevation Site Database(s) **EPA ID Number**

Not reported

CHEVRON-FRANKS EASTSIDE (Continued)

U001340150

U001340076

N/A

LUST

UST

Tank Id: Vessel Indicator: **TANK**

Piping Description:

Gallons: 2000 Tank Location: UNDERGROUND Substance: Unleaded gas Content Description: Unleaded Gas Install Date: Not reported Removed Status: 31-MAY-1989

Construction:

Status Date:

Construction Category: Not reported Construction Description: Not reported

Monitoring:

Petro Monitoring Category: Not reported Monitoring Description: Not reported

Piping:

Piping Category: Not reported Piping Description: Not reported

ALACHUA CO. FL 75 **SPRINT #1307** ΝE 20 WALDO RD NE GAINESVILLE, FL 32609

1/2-1 3005 ft.

ALACHUA CO. FL: Relative: ACEPD Number: 0078 Higher

Class: Regulated Hazardous Materials Facilities

Actual: Close Date: Not reported 159 ft.

Tanks:

Last Inspection Dt:11/29/2005

LUST:

Region: STATE Datum: 8500139 2nd Facility Addr: Not reported District: Northeast District

OPEN Facility Status:

Facility Type: A - Retail Station -**BRENT PUZAK** Operator: Facility Phone: (904) 464-7219 Name Update: 05-11-1998 Address Update: Not reported

Lat/Long (dms): 29 39 8.5793 / 82 18 41.3627

Feature: Not reported Method: **AGPS** Datum: 0 Section: 004 Township: 010 020 Range:

Score When Ranked: 26

Direction
Distance
Distance (ft.)

Distance (ft.)

Elevation Site

EDR ID Number

EPA ID Number

SPRINT #1307 (Continued) U001340076

Score Effective Date: 11-04-1997
Score When Ranked: Not reported
Facility Cleanup Rank: Not reported
Related Party ID: 10563

Related Party Role: ACCOUNT OWNER Related Party Begin: 05-11-1998

Related Party: THE PANTRY INC
Related Party Addr: 8930 WESTERN WAY #4
Related Party Addr 2: ATTN: BRENT PUZAK
Related Party City,St,Zip: JACKSONVILLE, FL 32256

Related Prty Contact: BRENT PUZAK 904-219-7170/CELL

Related Party Phone: (904) 464-7219

RP Bad Address: No
District: NED
Facility ID: 8500139
Discharge Date: 06-02-1988
Pct Discharge Combined With: Not reported

Cleanup Required: R - CLEANUP REQUIRED Discharge Cleanup Status: NFA - NFA COMPLETE

Disch Cleanup Status Dt: 06-13-1995
Cleanup Work Status: COMPLETED
Information Source: E - EDI
Other Source Description: Not reported
Eligibility Indicator: E
Site Manager: Not reported

Site Mgr End Date: Not reported

Not reported

Not reported

Tank Office: Score When Ranked: 26

Score Effective Date: 11-04-1997
Facility Cleanup Rank: Not reported District: NED
Facility ID: 8500139
Discharge Date: 06-02-1988
Pct Discharge Combined With: Not reported

Cleanup Required: R - CLEANUP REQUIRED Discharge Cleanup Status: NFA - NFA COMPLETE

Disch Cleanup Status Dt: 06-13-1995
Cleanup Work Status: COMPLETED
Information Source: E - EDI
Other Source Description: Not reported
Application Received Dt: 09-14-1988

Cleanup Program: E - EARLY DETECTION INCENTIVE

 Eligibility Status:
 E - ELIGIBLE

 Elig Status Date:
 12-19-1988

 Letter Of Intent Dt:
 09-27-1989

 Elig Letter Sent:
 12-19-1988

 Redetermined:
 No

 Inspection Date:
 11-21-1988

Inspection Date: 11-21-1988
Site Manager: Not reported
Site Mgr End Date: Not reported

Tank Office:

Score When Ranked: 26
Score Effective Date: 11-04-1997
Facility Cleanup Rank: Not reported Deductible Amount: Not reported Deductible Paid To Date: \$0.00
Co-Pay Amount: Not reported

Direction
Distance
Distance (ft.)

Distance (ft.)

Elevation Site

EDR ID Number

Database(s)

EPA ID Number

SPRINT #1307 (Continued)

U001340076

Co-Pay Paid To Date: \$0.00
Cap Amount: Not reported
District: NED
Facility ID: 8500139
Discharge Date: 06-02-1988
Pct Discharge Combined With: Not reported

Cleanup Required: R - CLEANUP REQUIRED Discharge Cleanup Status: NFA - NFA COMPLETE

Disch Cleanup Status Dt: 06-13-1995
Cleanup Work Status: COMPLETED
Information Source: E - EDI
Other Source Description: Not reported
Elig Indicator: E - ELIGIBLE
Site Manager: Not reported
Site Mgr End Date: Not reported

Tank Office: Score When Ranked: 26

Score Effective Date: 11-04-1997
Facility Cleanup Rank: Not reported

Contaminated Drinking Wells: 0
Contaminated Monitoring Well: No
Contaminated Soil: Yes
Contaminated Surface Water: No
Contaminated Ground Water: No

Pollutant: Z - OTHER NON REGULATED

Pollutant Other Description: Not reported Gallons Discharged: Not reported District: NED Facility ID: 8500139 Facility Status: OPEN

Facility Type: A - Retail Station - Retail Station

Score When Ranked: 26

Discharge Date: 06-02-1988
Pct Discharge Combined With: Not reported

Cleanup Required: R - CLEANUP REQUIRED Discharge Cleanup Status: NFA - NFA COMPLETE

Disch Cleanup Status Dt: 06-13-1995 Cleanup Work Status: COMPLETED

Eligibility Indicator: E

Site Manager: Not reported Site Mgr End Date: Not reported

Tank Office: -

SR Task ID: Not reported

SR Cleanup Responsible: - SR Funding Elig Type: -

SR Actual Cost: Not reported SR Actual Completion Date: Not reported SR Payment Date: Not reported SR Oral Date: Not reported SR Written Date: Not reported Soil Removal: Not reported Free Product Removal: Not reported Soil Tonnage Removed: Not reported Not reported Soil Treatment: Other Treatment: Not reported Not reported SR Alt Procedure Recieved: SR Alt Procedure Status: Not reported

Direction
Distance
Distance (ft.)

Distance (ft.)

Elevation Site

EDR ID Number

EPA ID Number

SPRINT #1307 (Continued) U001340076

SR Alt Procedure Status Date: Not reported SR Alt Procedure Comments: Not reported SA ID: 8848

SA Cleanup Responsible: SA Funding Elig Type: -

SA Actual Cost:
SA Actual Completion Date:
SA Payment Date:
RAP Task ID:
Not reported
Not reported
Not reported

RAP Cleanup Responsible ID: - RAP Funding Elig Type: -

RAP Actual Cost:
RAP Actual Completion Date:
RAP Payment Date:
RAP Last Order Approved:
RATask ID:

Not reported
Not reported
Not reported
8849

RA Cleanup Responsible: - RA Funding Elig Type: -

Ra Years to Complete: Not reported RA Actual Cost: Not reported

SRC Action Type: NFA - NO FURTHER ACTION

 SRC Submit Date:
 03-17-1995

 SRC Review Date:
 03-17-1995

 SRC Completion Status:
 A - APPROVED

 SRC Completion Status Dt:
 06-13-1995

 SRC Issue Date:
 06-13-1995

 SRC Comment:
 Not reported

UST:

Facility ID: 8500139
Facility Phone: (904) 464-7219
Facility Status: OPEN

Facility Status: OPEN
Facility Type: Retail Station
Type Description: Retail Station

DEP Contrctr Own: No

Lat/Long (dms): 29 39 14 / 82 18 43

Positioning Method: AGPS

Owner:

Owner Id: 10563

Owner Name: THE PANTRY INC
Owner Address: 8930 WESTERN WAY #4
Owner Address 2: ATTN: BRENT PUZAK
Owner City,St,Zip: JACKSONVILLE, FL 32256

Owner Contact: BRENT PUZAK 904-219-7170/CELL

Owner Phone: (904) 464-7219

Tank Id: 1
Vessel Indicator: TANK
Gallons: 6000

Tank Location: UNDERGROUND
Substance: Unleaded gas
Content Description: Unleaded Gas
Install Date: 01-AUG-1984
Status: Removed
Status Date: 30-SEP-1989

Direction
Distance
Distance (ft.)
Elevation Site

Distance (ft.)

Elevation Site

EDR ID Number

EPA ID Number

SPRINT #1307 (Continued) U001340076

Construction:

Construction Category: Not reported Construction Description: Not reported

Monitoring:

Petro Monitoring Category: Not reported Monitoring Description: Not reported

Piping:

Piping Category: Not reported Piping Description: Not reported

Tank Id: 1R1 Vessel Indicator: TANK Gallons: 20000

Tank Location: UNDERGROUND
Substance: Unleaded gas
Content Description: Unleaded Gas
Install Date: 01-DEC-1989
Status: In service
Status Date: Not reported

Construction:

Construction Category: Not reported Construction Description: Not reported

Monitoring:

Petro Monitoring Category: Not reported Monitoring Description: Not reported

Piping:

Piping Category: Not reported Piping Description: Not reported

Tank Id: 2 Vessel Indicator: TANK Gallons: 4000

Tank Location: UNDERGROUND
Substance: Leaded gas
Content Description: Leaded Gas
Install Date: 01-AUG-1984
Status: Removed
Status Date: 30-SEP-1989

Construction:

Construction Category: Not reported Construction Description: Not reported

Monitoring:

Petro Monitoring Category: Not reported Monitoring Description: Not reported

Direction
Distance
Distance (ft.)

Distance (ft.)

Elevation Site

EDR ID Number

EPA ID Number

SPRINT #1307 (Continued) U001340076

Piping:

Piping Category: Not reported Piping Description: Not reported

Tank Id: 2R1 Vessel Indicator: TANK Gallons: 5000

Tank Location: UNDERGROUND
Substance: Unleaded gas
Content Description: Unleaded Gas
Install Date: 01-DEC-1989
Status: In service
Status Date: Not reported

Construction:

Construction Category: Not reported Construction Description: Not reported

Monitoring:

Petro Monitoring Category: Not reported Monitoring Description: Not reported

Piping:

Piping Category: Not reported Piping Description: Not reported

Tank Id: 3 Vessel Indicator: TANK Gallons: 550

Tank Location: UNDERGROUND
Substance: Kerosene
Content Description: Kerosene
Install Date: Not reported
Status: Removed
Status Date: 31-OCT-1989

Construction:

Construction Category: Not reported Construction Description: Not reported

Monitoring:

Petro Monitoring Category: Not reported Monitoring Description: Not reported

Piping:

Piping Category: Not reported Piping Description: Not reported

Tank Id: 4
Vessel Indicator: TANK
Gallons: 550

Tank Location: UNDERGROUND

Substance: Waste oil

Direction
Distance
Distance (ft.)

Distance (ft.)

Elevation Site

EDR ID Number

EPA ID Number

SPRINT #1307 (Continued) U001340076

Content Description: Waste Oil
Install Date: Not reported
Status: Removed
Status Date: 31-OCT-1989

Construction:

Construction Category: Not reported Construction Description: Not reported

Monitoring:

Petro Monitoring Category: Not reported Monitoring Description: Not reported

Piping:

Piping Category: Not reported Piping Description: Not reported

76 S & S CLEANERS INC ALACHUA CO. FL 1000309864
West 503 S W 3RD ST RCRA-SQG FLD982169559

1/2-1 GAINESVILLE, FL 32601 FINDS
3053 ft. DRY CLEANERS
PRIORITYCLEANERS

Relative:

Higher ALACHUA CO. FL: ACEPD Number: 0381

Actual: Class: Regulated Hazardous Materials Facilities

157 ft. Close Date: Not reported Tanks: Not reported Last Inspection Dt:11/8/2004

RCRAInfo:

Owner: SMITH STEPHEN PRES

(904) 372-4184 EPA ID: FLD982169559 Contact: SMITH STEPHEN

(904) 372-4184

Classification: Small Quantity Generator

TSDF Activities: Not reported

Violation Status: No violations found

FINDS:

Other Pertinent Environmental Activity Identified at Site

RCRAInfo is a national information system that supports the Resource Conservation and Recovery Act (RCRA) program through the tracking of events and activities related to facilities that generate, transport, and treat, store, or dispose of hazardous waste. RCRAInfo allows RCRA program staff to track the notification, permit, compliance, and corrective action activities required under RCRA.

MAP FINDINGS Map ID

Direction Distance Distance (ft.)

EDR ID Number Elevation Site Database(s) **EPA ID Number**

S & S CLEANERS INC (Continued)

1000309864

DRY CLEANERS:

Owner Addr2:

Facility ID: 9500355 Facility Tel: (352) 372-4184 Facility Status: **OPEN**

Facility Type: Drycleaner Type Desc: Drycleaner 38567 Owner ID:

Owner Role: ACCOUNT OWNER Owner Name: S & S CLEANERS INC Owner Address: 503 SW 3RD ST Not reported

Owner City,St,Zip: GAINESVILLE, FL 32601 Owner Contact: SMITH, STEPHEN F RP Phone: (352) 332-7683 Start Date: 1984-01-01 00:0

Facility ID: 9500355 Facility Tel: (352) 372-4184 Facility Status: **OPEN** Drycleaner Facility Type: Drycleaner Type Desc: Owner ID: 38567

Owner Role: **FACILITY OWNER** S & S CLEANERS INC Owner Name: Owner Address: 503 SW 3RD ST Owner Addr2: Not reported

Owner City, St, Zip: GAINESVILLE, FL 32601 Owner Contact: SMITH, STEPHEN F RP Phone: (352) 332-7683 Start Date: 1984-01-01 00:0

Facility ID: 9500355 Facility Tel: (352) 372-4184 **OPEN** Facility Status: Drycleaner Facility Type: Type Desc: Drycleaner Owner ID: 38567

Owner Role: PROPERTY OWNER S & S CLEANERS INC Owner Name: 503 SW 3RD ST Owner Address: Owner Addr2: Not reported

Owner City,St,Zip: GAINESVILLE, FL 32601 Owner Contact: SMITH, STEPHEN F RP Phone: (352) 332-7683 Start Date: 1995-06-02 00:0

PRIORITYCLEANERS:

Rank: 709 Facility ID: 9500355 Score: 30 Voluntary: Not reported SRCO Date: Not reported

Direction
Distance
Distance (ft.)

Distance (ft.)

Elevation Site

EDR ID Number

EPA ID Number

EPA ID Number

77 O'STEEN BROTHERS CDS SWF/LF S100526977
NNW 1.5 MI S OF ARCHER SR24 N/A

1/2-1 GAINESVILLE, FL 32618

3250 ft.

Relative: SWF/LF:

 Higher
 Facility ID:
 00029954

 District:
 NED

 Actual:
 GMS_ID:
 3101P04572

176 ft. Lat/Long: 29:30:11.87 / 82:32:15.79

Class Type: 540

Facility Status: CLOSED NO MONIT

Section: 20 Township: 11S Range: 18E

Responsible Authority Name: WILLIAM O'STEEN
Responsible Authority Address: 1006 SE 4TH ST.
Responsible Authority City, St, Zip: GAINESVILLE, FL 32601

Responsible Authority Phone: (352) 376-1634

S78 COLEMAN OIL COMPANY ALACHUA CO. FL WSW 907 SW 3RD ST LUST

1/2-1 GAINESVILLE, FL

3266 ft.

Site 1 of 2 in cluster S Relative:

Lower ALACHUA CO. FL:

ACEPD Number: 0024-00

Actual: Class: Regulated Hazardous Materials Facilities

140 ft. Close Date: 01/01/1989
Tanks: Not reported

Tanks: Not reported Last Inspection Dt6/20/1995

ACEPD Number: 0024-01

Class: Regulated Hazardous Materials Facilities

Close Date: Not reported

Tanks:

Last Inspection Dt8/2/2006

LUST:

Region: STATE
Datum: 8500038
2nd Facility Addr: Not reported
District: Northeast District

Facility Status: CLOSED

Facility Type: C - Fuel user/Non-retail Operator: MOLANDER ROY
Facility Phone: (904) 376-3293
Name Update: 11-08-1999
Address Update: 12-08-1997

Lat/Long (dms): 29 38 37.4462 / 82 19 39.337

Feature: Not reported Method: UNVR Datum: 0

Section: Not reported
Township: Not reported
Range: Not reported
Score When Ranked: 46

Score Effective Date: 12-29-2006

S102533724

N/A

AST

Direction
Distance
Distance (ft.)

Distance (ft.)

Elevation Site

EDR ID Number

EPA ID Number

COLEMAN OIL COMPANY (Continued)

Score When Ranked: 51
Facility Cleanup Rank: 3014
Related Party ID: 49703

Related Party Role: PROPERTY OWNER

Related Party Begin: 01-19-2000

Related Party: FORRON, STANLEY H
Related Party Addr: 907 SW 3RD ST
Related Party Addr 2: Not reported

Related Party City, St, Zip: GAINESVILLE, FL 32601 7935

Related Prty Contact: Not reported Related Party Phone: Not reported RP Bad Address: Not reported

Facscore:

Highest current score: 46

Score Effective Date: 12/29/2006 Discharge Score Effective: 12/29/2006

 Discharge Score Effective.
 12/29/200

 Lat dd:
 29

 Lat mm:
 38

 Lat ss:
 37.4462

 Long dd:
 82

 Long mm:
 19

 Long ss:
 39.337

 Facility Status:
 CLOSED

Facility Type: C - Fuel user/Non-retail

Facility Cleanup Status: ONGO Srp Stcm Related Party Id: 49703

Fprtc FacParty Related Type Id: PROPERTY OWNER

Contact: Not reported

Contact Company: FORRON, STANLEY H
Contact Address: 907 SW 3RD ST
Contact City: GAINESVILLE

Contact Stat: FL
Contact Zip: 32601
Phone: Not reported
Bad Address Ind: Not reported

District: NED
Facility ID: 8500038
Discharge Date: 12-30-1988
Pct Discharge Combined With: Not reported

Cleanup Required: R - CLEANUP REQUIRED

Discharge Cleanup Status: RA - RA ONGOING

Disch Cleanup Status Dt: 10-18-2001
Cleanup Work Status: ACTIVE
Information Source: E - EDI
Other Source Description: Not reported

Eligibility Indicator: E

Site Manager: LAGASSE_MD
Site Mgr End Date: Not reported

Tank Office: PCLP1 - Alachua County

Score When Ranked: 46

Score Effective Date: 12-29-2006
Facility Cleanup Rank: 3014
District: NED
Facility ID: 8500038
Discharge Date: 12-30-1988
Pct Discharge Combined With: Not reported

S102533724

Direction
Distance
Distance (ft.)

Distance (ft.)

Elevation Site

EDR ID Number

EPA ID Number

COLEMAN OIL COMPANY (Continued)

S102533724

Cleanup Required: R - CLEANUP REQUIRED
Discharge Cleanup Status: RA - RA ONGOING
Disch Cleanup Status Dt: 10-18-2001
Cleanup Work Status: ACTIVE

Cleanup Work Status: ACTIVE
Information Source: E - EDI
Other Source Description: Not reported
Application Received Dt: 01-03-1989

Cleanup Program: E - EARLY DETECTION INCENTIVE

Eligibility Status: E - ELIGIBLE
Elig Status Date: 05-11-1990
Letter Of Intent Dt: Not reported
Elig Letter Sent: 05-11-1990
Redetermined: No

Inspection Date: 04-12-1989
Site Manager: LAGASSE_MD
Site Mgr End Date: Not reported

Tank Office: PCLP1 - Alachua County

Score When Ranked: 46

Score Effective Date: 12-29-2006 Facility Cleanup Rank: 3014 Deductible Amount: Not reported Deductible Paid To Date: \$0.00 Co-Pay Amount: Not reported Co-Pay Paid To Date: \$0.00 Cap Amount: Not reported District: NED Facility ID: 8500038 Discharge Date: 12-30-1988 Pct Discharge Combined With: Not reported

Cleanup Required: R - CLEANUP REQUIRED Discharge Cleanup Status: RA - RA ONGOING

Disch Cleanup Status Dt: 10-18-2001
Cleanup Work Status: ACTIVE
Information Source: E - EDI
Other Source Description: Not reported
Elig Indicator: E - ELIGIBLE
Site Manager: LAGASSE_MD
Site Mgr End Date: Not reported

Tank Office: PCLP1 - Alachua County

Score When Ranked: 46
Score Effective Date: 12-29-2006
Facility Cleanup Rank: 3014
Contaminated Drinking Wells: 0
Contaminated Monitoring Well: Yes
Contaminated Soil: Yes
Contaminated Surface Water: No
Contaminated Ground Water: Yes

Pollutant: A - LEADED GAS
Pollutant Other Description: Not reported
Gallons Discharged: Not reported
District: NED
Facility ID: 8500038
Discharge Date: 12-30-1988
Pct Discharge Combined With: Not reported

Cleanup Required: R - CLEANUP REQUIRED Discharge Cleanup Status: RA - RA ONGOING

Disch Cleanup Status Dt: 10-18-2001

Direction
Distance
Distance (ft.)

Distance (ft.)

Elevation Site

EDR ID Number

EPA ID Number

COLEMAN OIL COMPANY (Continued)

S102533724

Cleanup Work Status: ACTIVE
Information Source: E - EDI
Other Source Description: Not reported
Elig Indicator: E - ELIGIBLE
Site Manager: LAGASSE_MD
Site Mgr End Date: Not reported

Tank Office: PCLP1 - Alachua County

Score When Ranked: 46
Score Effective Date: 12-29-2006
Facility Cleanup Rank: 3014
Contaminated Drinking Wells: 0
Contaminated Monitoring Well: Yes
Contaminated Soil: Yes
Contaminated Surface Water: No
Contaminated Ground Water: Yes

Pollutant: D - VEHICULAR DIESEL

Pollutant Other Description: Not reported Gallons Discharged: Not reported District: NED Facility ID: 8500038 Discharge Date: 12-30-1988 Pct Discharge Combined With: Not reported

Cleanup Required: R - CLEANUP REQUIRED

Discharge Cleanup Status: RA - RA ONGOING Disch Cleanup Status Dt: 10-18-2001 Cleanup Work Status: **ACTIVE** Information Source: E - EDI Other Source Description: Not reported Elig Indicator: E - ELIGIBLE Site Manager: LAGASSE_MD Site Mgr End Date: Not reported

Tank Office: PCLP1 - Alachua County

Score When Ranked: 46
Score Effective Date: 12-29-2006
Facility Cleanup Rank: 3014
Contaminated Drinking Wells: 0
Contaminated Monitoring Well: Yes
Contaminated Soil: Yes
Contaminated Surface Water: No
Contaminated Ground Water: Yes

Pollutant: K - KEROSENE
Pollutant Other Description: Not reported
Gallons Discharged: Not reported
District: NED
Facility ID: 8500038
Facility Status: CLOSED

Facility Type: C - Fuel user/Non-retail - Fuel user/Non-retail

Score When Ranked: 46

Discharge Date: 12-30-1988
Pct Discharge Combined With: Not reported

Cleanup Required: R - CLEANUP REQUIRED
Discharge Cleanup Status: RA - RA ONGOING
Disch Cleanup Status Dt: 10-18-2001

Cleanup Work Status: ACTIVE Eligibility Indicator: E

Site Manager: LAGASSE_MD Site Mgr End Date: Not reported

Direction
Distance
Distance (ft.)

Distance (ft.)

Elevation Site

EDR ID Number

Database(s)

EPA ID Number

COLEMAN OIL COMPANY (Continued)

Tank Office: PCLP1 - Alachua County

SR Task ID: 8974
SR Cleanup Responsible: ST - STATE

SR Funding Elig Type:

SR Actual Cost:

SR Actual Completion Date:

SR Payment Date:

SR Oral Date:

SR Written Date:

Not reported

Not reported

Not reported

12-30-1988

Soil Removal:

Yes

Not reported Free Product Removal: Not reported Soil Tonnage Removed: Not reported Soil Treatment: Other Treatment: 500 YD3 SR Alt Procedure Recieved: Not reported SR Alt Procedure Status: Not reported SR Alt Procedure Status Date: Not reported SR Alt Procedure Comments: Not reported SA ID: 8975

SA Cleanup Responsible: ST - STATE

SA Funding Elig Type: -

SA Actual Cost:
SA Actual Completion Date:
SA Payment Date:
RAP Task ID:
RAP Cleanup Responsible ID:
Not reported
8976
ST - STATE

RAP Funding Elig Type:

RAP Actual Cost: Not reported
RAP Actual Completion Date: Not reported
RAP Payment Date: Not reported
RAP Last Order Approved: 4/10/1995
RA Task ID: 8977
RA Cleanup Responsible: ST - STATE

RA Funding Elig Type: -

Ra Years to Complete: Not reported RA Actual Cost: Not reported

SRC Action Type:

SRC Submit Date: Not reported SRC Review Date: Not reported

SRC Completion Status: -

SRC Completion Status Dt: Not reported SRC Issue Date: Not reported SRC Comment: Not reported

AST:

Facility Phone: (904) 376-3293 Facility Status: CLOSED

Facility Type: Fuel User / Non-retail Type Description: Fuel user/Non-retail

DEP Contrctr Own: No

Lat/Long (dms): 29 38 37 / 82 19 47

Positioning Method: UNVR

Tank Id: 4
Gallons: 15000

Tank Location: ABOVEGROUND Substance: Unleaded gas

S102533724

Direction
Distance
Distance (ft.)
Elevation Site

ce (ft.) EDR ID Number ion Site Database(s) EPA ID Number

COLEMAN OIL COMPANY (Continued)

Content Description: Unleaded Gas
Install Date: Not reported
Status: Removed
Status Date: 01-AUG-1994

Construction:

Construction Category: Not reported Construction Description: Not reported

Monitoring:

Petro Monitoring Category: Not reported Monitoring Description: Not reported

Piping:

Piping Category: Not reported Piping Description: Not reported

Tank Id: 3
Gallons: 15000

Tank Location: ABOVEGROUND Substance: Fuel oil-on site heat Content Description: Fuel Oil - Onsite Heat

Install Date: Not reported Status: Removed Status Date: 01-AUG-1994

Construction:

Construction Category: Not reported Construction Description: Not reported

Monitoring:

Petro Monitoring Category: Not reported Monitoring Description: Not reported

Piping:

Piping Category: Not reported Piping Description: Not reported

Tank Id: 2 Gallons: 15000

Tank Location: ABOVEGROUND
Substance: Leaded gas
Content Description: Leaded Gas
Install Date: Not reported
Status: Removed
Status Date: 01-AUG-1994

Construction:

Construction Category: Not reported Construction Description: Not reported

S102533724

Direction
Distance
Distance (ft.)

Distance (ft.)

Elevation Site

EDR ID Number

EPA ID Number

COLEMAN OIL COMPANY (Continued)

S102533724

Monitoring:

Petro Monitoring Category: Not reported Monitoring Description: Not reported

Piping:

Piping Category: Not reported Piping Description: Not reported

Tank ld: 1 Gallons: 15000

Tank Location: ABOVEGROUND
Substance: Unleaded gas
Content Description: Unleaded Gas
Install Date: Not reported
Status: Removed
Status Date: 01-AUG-1994

Construction:

Construction Category: Not reported Construction Description: Not reported

Monitoring:

Petro Monitoring Category: Not reported Monitoring Description: Not reported

Piping:

Piping Category: Not reported Piping Description: Not reported

79 GATOR MARINE ENE 1221 E UNIVERSITY AVE 1/2-1 GAINESVILLE, FL 32601

3265 ft.

Relative: ALACHUA CO. FL: ACEPD Number: 0664

Class: Regulated Hazardous Materials Facilities

Actual: Close Date: 11/02/2006 153 ft. Tanks: Not reported Last Inspection Dt:11/2/2006

LUST:

Region: STATE
Datum: 9047103
2nd Facility Addr: Not reported
District: Northeast District

Facility Status: CLOSED

Facility Type: C - Fuel user/Non-retail Operator: RICHARDS, GARY
Facility Phone: (904) 377-2496
Name Update: Not reported

Address Update: Not reported

Lat/Long (dms): 29 39 5.6533 / 82 18 33.3459

U001340533

N/A

ALACHUA CO. FL

LUST

UST

Direction
Distance
Distance (ft.)

Distance (ft.)

Elevation Site

EDR ID Number

EPA ID Number

GATOR MARINE (Continued)

U001340533

Feature: Not reported
Method: UNVR
Datum: 0
Section: 004
Township: 010
Range: 020

Score When Ranked: 10

Score Effective Date: 08-08-2005

Score When Ranked: 6
Facility Cleanup Rank: 12937
Related Party ID: 18211

Related Party Role: ACCOUNT OWNER Related Party Begin: 09-27-1990

Related Party: RICHARDS, GARY
Related Party Addr: 1221 E UNIVERSITY AVE

Related Party Addr 2: Not reported

Related Party City, St, Zip: GAINESVILLE, FL 32601 5613

Related Prty Contact: GARY RICHARDS Related Party Phone: (904) 377-2496

RP Bad Address: No

Facscore:

Highest current score: 10 Score Effective Date: 8/8/2005 8/8/2005 Discharge Score Effective: Lat dd: 29 Lat mm: 39 5.6533 Lat ss: Long dd: 82 Long mm: 18 33.3459 Long ss: Facility Status: CLOSED

Facility Type: C - Fuel user/Non-retail

Facility Cleanup Status: APPL Srp Stcm Related Party Id: 18211

Fprtc FacParty Related Type Id: ACCOUNT OWNER
Contact: GARY RICHARDS
Contact Company: RICHARDS, GARY
Contact Address: 1221 E UNIVERSITY AVE

Contact City: GAINESVILLE

 Contact Stat:
 FL

 Contact Zip:
 32601

 Phone:
 9043772496

Bad Address Ind: N

District: NED
Facility ID: 9047103
Discharge Date: 03-18-1991
Pct Discharge Combined With: Not reported

Cleanup Required: R - CLEANUP REQUIRED

Discharge Cleanup Status: ENTD - ELIGIBLE - NO TASK LEVEL DATA

Disch Cleanup Status Dt: 10-09-2000
Cleanup Work Status: INACTIVE

Information Source: A - ABANDONED TANK RESTORATION

Other Source Description: Not reported

Eligibility Indicator: E

Site Manager: Not reported Site Mgr End Date: Not reported

Direction
Distance
Distance (ft.)

Distance (ft.)

Elevation Site

EDR ID Number

EPA ID Number

GATOR MARINE (Continued) U001340533

Tank Office:

Score When Ranked:

Score Effective Date:

Facility Cleanup Rank:

District:

NED

Facility ID:

9047103

Discharge Date:

O3-18-1991

Pct Discharge Combined With:

Not reported

Cleanup Required: R - CLEANUP REQUIRED

Discharge Cleanup Status: ENTD - ELIGIBLE - NO TASK LEVEL DATA

Disch Cleanup Status Dt: 10-09-2000 Cleanup Work Status: INACTIVE

Information Source: A - ABANDONED TANK RESTORATION

Other Source Description: Not reported Application Received Dt: 03-27-1991

Cleanup Program: A - ABANDONED TANK RESTORATION PROGRAM

Eligibility Status: E - ELIGIBLE
Elig Status Date: 07-12-1991
Letter Of Intent Dt: Not reported
Elig Letter Sent: 07-12-1991
Redetermined: No
Inspection Date: 05-09-1991

Inspection Date: 05-09-1991
Site Manager: Not reported
Site Mgr End Date: Not reported

Tank Office: Score When Ranked: 10

Score Effective Date: 08-08-2005 Facility Cleanup Rank: 12937 **Deductible Amount:** \$500.00 Deductible Paid To Date: \$0.00 Co-Pay Amount: \$0.00 Co-Pay Paid To Date: \$0.00 Cap Amount: Not reported District: **NED** Facility ID: 9047103 Discharge Date: 03-18-1991 Pct Discharge Combined With: Not reported

Cleanup Required: R - CLEANUP REQUIRED

Discharge Cleanup Status: ENTD - ELIGIBLE - NO TASK LEVEL DATA

Disch Cleanup Status Dt: 10-09-2000 Cleanup Work Status: INACTIVE

Information Source: A - ABANDONED TANK RESTORATION

Other Source Description:

Elig Indicator:

Site Manager:

Site Mgr End Date:

Tank Office:

Not reported

Not reported

Not reported

Not reported

Score When Ranked: 10
Score Effective Date: 08-08-2005
Facility Cleanup Rank: 12937
Contaminated Drinking Wells: 0
Contaminated Monitoring Well: No
Contaminated Soil: Yes
Contaminated Surface Water: No

Contaminated Ground Water: No Pollutant: B - UNL

Pollutant: B - UNLEADED GAS
Pollutant Other Description: Not reported

Direction
Distance
Distance (ft.)

Distance (ft.)

Elevation Site

EDR ID Number

EPA ID Number

GATOR MARINE (Continued)

U001340533

Gallons Discharged: Not reported
District: NED
Facility ID: 9047103
Facility Status: CLOSED

Facility Type: C - Fuel user/Non-retail - Fuel user/Non-retail

Score When Ranked: 10
Discharge Date: 03-18-1991
Pct Discharge Combined With: Not reported

Cleanup Required: R - CLEANUP REQUIRED

Discharge Cleanup Status: ENTD - ELIGIBLE - NO TASK LEVEL DATA

Disch Cleanup Status Dt: 10-09-2000
Cleanup Work Status: INACTIVE
Eligibility Indicator: E

Site Manager: Not reported Site Mgr End Date: Not reported

Tank Office: -

SR Task ID: Not reported

SR Cleanup Responsible: - SR Funding Elig Type: -

SR Actual Cost: Not reported SR Actual Completion Date: Not reported SR Payment Date: Not reported SR Oral Date: Not reported SR Written Date: Not reported Soil Removal: Not reported Free Product Removal: Not reported Soil Tonnage Removed: Not reported Soil Treatment: Not reported Other Treatment: Not reported SR Alt Procedure Recieved: Not reported SR Alt Procedure Status: Not reported SR Alt Procedure Status Date: Not reported SR Alt Procedure Comments: Not reported SA ID: Not reported

SA Cleanup Responsible: - SA Funding Elig Type: -

SA Actual Cost:
SA Actual Completion Date:
Not reported
Not reported
Not reported
Not reported
Not reported
Not reported

RAP Cleanup Responsible ID: - RAP Funding Elig Type: -

RAP Actual Cost:

RAP Actual Completion Date:

RAP Payment Date:

RAP Last Order Approved:

RA Task ID:

Not reported

Not reported

Not reported

Not reported

Not reported

RA Cleanup Responsible: - RA Funding Elig Type: -

Ra Years to Complete: Not reported RA Actual Cost: Not reported

SRC Action Type:

SRC Submit Date: Not reported SRC Review Date: Not reported

SRC Completion Status:

SRC Completion Status Dt: Not reported SRC Issue Date: Not reported

Direction
Distance
Distance (ft.)

Distance (ft.)

Elevation Site

EDR ID Number

EPA ID Number

GATOR MARINE (Continued) U001340533

SRC Comment: Not reported

UST:

Facility ID: 9047103
Facility Phone: (904) 377-2496
Facility Status: CLOSED

Facility Type: Fuel User / Non-retail
Type Description: Fuel user/Non-retail

DEP Contrctr Own: No

Lat/Long (dms): 29 39 5 / 82 18 33

Positioning Method: UNVR

Owner:

Owner Id: 18211

Owner Name: RICHARDS, GARY
Owner Address: 1221 E UNIVERSITY AVE

Owner Address 2: Not reported

Owner City,St,Zip: GAINESVILLE, FL 32601
Owner Contact: GARY RICHARDS
Owner Phone: (904) 377-2496

Tank Id: 1
Vessel Indicator: TANK
Gallons: 1000

Tank Location: UNDERGROUND
Substance: Unleaded gas
Content Description: Unleaded Gas
Install Date: Not reported
Status: Removed
Status Date: 31-MAR-1991

Construction:

Construction Category: Not reported Construction Description: Not reported

Monitoring:

Petro Monitoring Category: Not reported Monitoring Description: Not reported

Piping:

Piping Category: Not reported Piping Description: Not reported

S80 CEMEX INC-GAINESVILLE READYMIX PLT ALACHUA CO. FL U001340229

WSW 305 SW DEPOT AVE LUST N/A
1/2-1 GAINESVILLE, FL 32601 UST
3275 ft. AST

Site 2 of 2 in cluster S WASTEWATER

Relative:
Lower ALACHUA CO. FL:

Lower ALACHUA CO. FL: ACEPD Number: 0274

Actual: Class: Regulated Hazardous Materials Facilities

141 ft. Close Date: Not reported

Tanks: 4

Last Inspection Dt3/28/2006

TC1975568.1s Page 221

MAP FINDINGS Map ID

Direction Distance Distance (ft.)

EDR ID Number Elevation Site Database(s) **EPA ID Number**

CEMEX INC-GAINESVILLE READYMIX PLT (Continued)

U001340229

LUST:

STATE Region: Datum: 8520293 2nd Facility Addr: Not reported District: Northeast District

OPEN Facility Status:

C - Fuel user/Non-retail -Facility Type:

D MOORE/JERRY HAYS 352.572.6417 Operator:

Facility Phone: (352) 375-5163 Name Update: 01-30-2006 Address Update: 01-18-2005

Lat/Long (dms): 29 38 35.5276 / 82 19 48.148

Feature: Not reported AGPS Method: Datum: 0 800 Section: Township: 10S Range: 20E Score When Ranked:

02-26-2003 Score Effective Date:

Score When Ranked: Facility Cleanup Rank: 12937 Related Party ID: 7464

Related Party Role: ACCOUNT OWNER

06-18-1991 Related Party Begin: Related Party: **CEMEX INC** Related Party Addr: PO BOX 31965 Related Party Addr 2: ATTN: JASON JONES Related Party City, St, Zip: TAMPA, FL 33631

DENISE CORRALES 813.486.9191CEL- 813.269.1030FAX Related Prty Contact:

Related Party Phone: (813) 968-3274

RP Bad Address: No

Facscore:

Highest current score: 6 Score Effective Date: 2/26/2003 Discharge Score Effective: 2/26/2003 Lat dd: 29 Lat mm: 38 35.5276 Lat ss: 82 Long dd: Long mm: 19 48.148 Long ss: Facility Status: **OPEN**

Facility Type: C - Fuel user/Non-retail

Facility Cleanup Status: APPL Srp Stcm Related Party Id: 7464

Fprtc FacParty Related Type Id: ACCOUNT OWNER

Contact: DENISE CORRALES 813.486.9191CEL- 813.269.1030FAX

Contact Company: **CEMEX INC** PO BOX 31965 Contact Address: Contact City: **TAMPA** FL Contact Stat: Contact Zip: 33631 Phone: 8139683274

Bad Address Ind:

Direction
Distance
Distance (ft.)

Distance (ft.)

Elevation Site

EDR ID Number

EPA ID Number

EPA ID Number

CEMEX INC-GAINESVILLE READYMIX PLT (Continued)

U001340229

District: NED
Facility ID: 8520293
Discharge Date: 11-07-1989
Pct Discharge Combined With: Not reported

Cleanup Required: R - CLEANUP REQUIRED

Discharge Cleanup Status: ENTD - ELIGIBLE - NO TASK LEVEL DATA

Disch Cleanup Status Dt: 10-09-2000 Cleanup Work Status: INACTIVE

Information Source: D - DISCHARGE NOTIFICATION

Other Source Description: Not reported

Eligibility Indicator: E

Site Manager: Not reported Site Mgr End Date: Not reported

Tank Office: Score When Ranked: 6

Score Effective Date: 02-26-2003
Facility Cleanup Rank: 12937
District: NED
Facility ID: 8520293
Discharge Date: 11-07-1989
Pct Discharge Combined With: Not reported

Cleanup Required: R - CLEANUP REQUIRED

Discharge Cleanup Status: ENTD - ELIGIBLE - NO TASK LEVEL DATA

Disch Cleanup Status Dt: 10-09-2000 Cleanup Work Status: INACTIVE

Information Source: D - DISCHARGE NOTIFICATION

Other Source Description: Not reported Application Received Dt: Not reported

Cleanup Program: C - PETROLEUM CLEANUP PARTICIPATION PROGRAM

Eligibility Status: E - ELIGIBLE
Elig Status Date: 01-03-1997
Letter Of Intent Dt: 11-22-1996
Elig Letter Sent: 01-03-1997
Redetermined: No

Inspection Date: 11-07-1989
Site Manager: Not reported
Site Mgr End Date: Not reported

Tank Office: Score When Ranked: 6

02-26-2003 Score Effective Date: Facility Cleanup Rank: 12937 **Deductible Amount:** Not reported Deductible Paid To Date: \$0.00 Co-Pay Amount: \$25.00 Co-Pay Paid To Date: \$0.00 Cap Amount: \$300,000.00 District: NED Facility ID: 8520293 Discharge Date: 11-07-1989 Pct Discharge Combined With: Not reported

Cleanup Required: R - CLEANUP REQUIRED

Discharge Cleanup Status: ENTD - ELIGIBLE - NO TASK LEVEL DATA

Disch Cleanup Status Dt: 10-09-2000 Cleanup Work Status: INACTIVE

Information Source: D - DISCHARGE NOTIFICATION

Other Source Description: Not reported Elig Indicator: E - ELIGIBLE

Direction
Distance
Distance (ft.)

Distance (ft.)

Elevation Site

EDR ID Number

EPA ID Number

CEMEX INC-GAINESVILLE READYMIX PLT (Continued)

Site Manager: Not reported Site Mgr End Date: Not reported

Tank Office: Score When Ranked: 6
Score Effective Date: 02

Score Effective Date: 02-26-2003
Facility Cleanup Rank: 12937
Contaminated Drinking Wells: 0
Contaminated Monitoring Well: No
Contaminated Soil: Yes
Contaminated Surface Water: No
Contaminated Ground Water: No

Pollutant: A - LEADED GAS
Pollutant Other Description: Not reported
Gallons Discharged: Not reported
District: NED
Facility ID: 8520293
Discharge Date: 11-07-1989
Pct Discharge Combined With: Not reported

Cleanup Required: R - CLEANUP REQUIRED

Discharge Cleanup Status: ENTD - ELIGIBLE - NO TASK LEVEL DATA

Disch Cleanup Status Dt: 10-09-2000 Cleanup Work Status: INACTIVE

Information Source: D - DISCHARGE NOTIFICATION

Other Source Description:

Elig Indicator:

Site Manager:

Not reported

E - ELIGIBLE

Not reported

Not reported

Not reported

Not reported

Tank Office:

Score When Ranked:

Score Effective Date:

Facility Cleanup Rank:

Contaminated Drinking Wells:

Contaminated Monitoring Well:

Contaminated Soil:

Contaminated Surface Water:

Contaminated Ground Water:

No

Pollutant: D - VEHICULAR DIESEL

Pollutant Other Description: Not reported Gallons Discharged: Not reported District: NED Facility ID: 8520293 Facility Status: OPEN

Facility Type: C - Fuel user/Non-retail - Fuel user/Non-retail

Score When Ranked: 6

Discharge Date: 11-07-1989
Pct Discharge Combined With: Not reported

Cleanup Required: R - CLEANUP REQUIRED

Discharge Cleanup Status: ENTD - ELIGIBLE - NO TASK LEVEL DATA

Disch Cleanup Status Dt: 10-09-2000
Cleanup Work Status: INACTIVE
Eligibility Indicator: E

Site Manager:
Site Mgr End Date:
Not reported
Not reported

Tank Office:

SR Task ID: Not reported

SR Cleanup Responsible: - SR Funding Elig Type: -

U001340229

Direction
Distance
Distance (ft.)

Distance (ft.)

Elevation Site

EDR ID Number

EPA ID Number

CEMEX INC-GAINESVILLE READYMIX PLT (Continued)

U001340229

SR Actual Cost: Not reported SR Actual Completion Date: Not reported SR Payment Date: Not reported SR Oral Date: Not reported SR Written Date: Not reported Soil Removal: Not reported Free Product Removal: Not reported Not reported Soil Tonnage Removed: Soil Treatment: Not reported Other Treatment: Not reported Not reported SR Alt Procedure Recieved: SR Alt Procedure Status: Not reported SR Alt Procedure Status Date: Not reported SR Alt Procedure Comments: Not reported SA ID: Not reported

SA Cleanup Responsible: - SA Funding Elig Type: -

SA Actual Cost:
SA Actual Completion Date:
Not reported
Not reported
Not reported
Not reported
Not reported
Not reported

RAP Cleanup Responsible ID: RAP Funding Elig Type: RAP Actual Cost: Not reported
RAP Actual Completion Date: Not reported
RAP Payment Date: Not reported
RAP Last Order Approved: Not reported

RA Task ID: Not reported RA Cleanup Responsible:

Ra Years to Complete: Not reported RA Actual Cost: Not reported

SRC Action Type:

RA Funding Elig Type:

SRC Submit Date: Not reported SRC Review Date: Not reported

SRC Completion Status: -

SRC Completion Status Dt: Not reported SRC Issue Date: Not reported SRC Comment: Not reported

UST:

 Facility ID:
 8520293

 Facility Phone:
 (352) 375-5163

 Facility Status:
 OPEN

Facility Type: Fuel User / Non-retail Type Description: Fuel user/Non-retail

DEP Contrctr Own: No

Lat/Long (dms): 29 38 59 / 82 19 16

Positioning Method: AGPS

Owner:

Owner Id: 7464
Owner Name: CEMEX INC
Owner Address: PO BOX 31965
Owner Address 2: ATTN: JASON JONES
Owner City,St,Zip: TAMPA, FL 33631

Distance
Distance (ft.)

Distance (ft.)

Elevation Site

EDR ID Number

EPA ID Number

CEMEX INC-GAINESVILLE READYMIX PLT (Continued)

U001340229

Owner Contact: DENISE CORRALES 813.486.9191CEL- 813.269.1030FAX

Owner Phone: (813) 968-3274

Tank Id: 1
Vessel Indicator: TANK
Gallons: 4000

Tank Location: UNDERGROUND
Substance: Vehicular diesel
Content Description: Vehicular Diesel
Install Date: Not reported
Status: Removed
Status Date: 30-NOV-1989

Construction:

Construction Category: Not reported Construction Description: Not reported

Monitoring:

Petro Monitoring Category: Not reported Monitoring Description: Not reported

Piping:

Piping Category: Not reported Piping Description: Not reported

Tank Id: 2 Vessel Indicator: TANK Gallons: 4000

Tank Location: UNDERGROUND
Substance: Vehicular diesel
Content Description: Vehicular Diesel
Install Date: Not reported
Status: Removed
Status Date: 30-NOV-1989

Construction:

Construction Category: Not reported Construction Description: Not reported

Monitoring:

Petro Monitoring Category: Not reported Monitoring Description: Not reported

Piping:

Piping Category: Not reported Piping Description: Not reported

Tank Id: 3
Vessel Indicator: TANK
Gallons: 2000

Tank Location: UNDERGROUND Substance: Unleaded gas Content Description: Unleaded Gas Install Date: Not reported

Direction
Distance
Distance (ft.)

Distance (ft.)

Elevation Site

EDR ID Number

EPA ID Number

CEMEX INC-GAINESVILLE READYMIX PLT (Continued)

U001340229

Status: Removed Status Date: 30-NOV-1989

Construction:

Construction Category: Not reported Construction Description: Not reported

Monitoring:

Petro Monitoring Category: Not reported Monitoring Description: Not reported

Piping:

Piping Category: Not reported Piping Description: Not reported

AST:

Facility Phone: (352) 375-5163

Facility Status: OPEN

Facility Type: Fuel User / Non-retail Type Description: Fuel user/Non-retail

DEP Contrctr Own: No

Lat/Long (dms): 29 38 59 / 82 19 16

Positioning Method: AGPS

Owner:

Owner Id: 7464
Owner Name: CEMEX INC
Owner Address: PO BOX 31965
Owner Address 2: ATTN: JASON JONES
Owner City,St,Zip: TAMPA, FL 33631

Owner Contact: DENISE CORRALES 813.486.9191CEL- 813.269.1030FAX

Owner Phone: (813) 968-3274

Tank ld: 6
Gallons: 10000

Tank Location: ABOVEGROUND
Substance: Vehicular diesel
Content Description: Vehicular Diesel
Install Date: 01-FEB-2005
Status: In service
Status Date: 01-FEB-2005

Construction:

Construction Category: Overfill/Spill
Construction Description: Ball check valve

Construction Category: Secondary Containment

Construction Description: Double wall

Construction Category: Overfill/Spill

Construction Description: Level gauges/alarms

Construction Category: Primary Construction

Construction Description: Steel

Direction
Distance
Distance (ft.)

Distance (ft.)

Elevation Site

EDR ID Number

Database(s)

EPA ID Number

CEMEX INC-GAINESVILLE READYMIX PLT (Continued)

U001340229

Construction Category: Overfill/Spill Construction Description: Flow shut-Off

Monitoring:

Petro Monitoring Category: Tank Monitoring

Monitoring Description: Monitor dbl wall tank space

Petro Monitoring Category: Q

Monitoring Description: Visual inspection of ASTs

Petro Monitoring Category: Tank Monitoring

Monitoring Description: Monitor tank bottom space

Piping:

Piping Category: Primary Construction
Piping Description: Steel/galvanized metal

Piping Category: Miscellaneous Attributes
Piping Description: Abv, no soil contact

Piping Category: Corrosion Protection
Piping Description: External protective coating

Tank Id: 5 Gallons: 500

Tank Location: ABOVEGROUND
Substance: Unleaded gas
Content Description: Unleaded Gas
Install Date: 01-JUN-1988
Status: Removed
Status Date: 01-SEP-2000

Construction:

Construction Category: Not reported Construction Description: Not reported

Monitoring:

Petro Monitoring Category: Not reported Monitoring Description: Not reported

Piping:

Piping Category: Not reported Piping Description: Not reported

Tank Id: 4
Gallons: 8000

Tank Location: ABOVEGROUND
Substance: Vehicular diesel
Content Description: Vehicular Diesel
Install Date: 01-JUN-1988
Status: Temp out of service
Status Date: 01-MAR-2006

Distance
Distance (ft.)

Distance (ft.)

Elevation Site

EDR ID Number

Database(s)

EPA ID Number

CEMEX INC-GAINESVILLE READYMIX PLT (Continued)

U001340229

Construction:

Construction Category: Secondary Containment Construction Description: AST containment

Construction Category: Overfill/Spill Construction Description: Tight fill

Construction Category: Primary Construction

Construction Description: Steel

Monitoring:

Petro Monitoring Category: Tank Monitoring

Monitoring Description: Manual tank gauging - USTs

Petro Monitoring Category: Q

Monitoring Description: Visual inspection of ASTs

Piping:

Piping Category: Not reported Piping Description: Not reported

WASTEWATER:

Flag: INDUSTRIAL

District Office: NED Facility ID: FLG110362

NPDES Permitted Site: Yes

Facility Type: Concrete Batch GP

Status: Active - Existing, permitted facility/site for which effluent,

reclaimed water or wastewater residual discharge into the environment

and/or monitoring is taking place.

Facility Address: Not reported

Owner Type: Any private, non-government organization.

Permit Capacity: Not reported Domestic Water Class: Not reported

Party Name: William Gentry, PMTE
Company Name: Cemex, Inc/P.O.Box
RP Address: 3820 Northdale Blvd

RP Address 2: Suite #100

PR City, Stat, Zip: Tampa FL 33624-1863

Telephone: 8139336711
Email: Not reported
Issue Date: 4/2/2003
Expiration Date: 4/1/2008
DOC Description: Generic Permit

Treatment: Not reported

ORPHAN SUMMARY

City	EDR ID	Site Name	Site Address	Zip	Database(s)
GAINESVILLE	S107518887	HILLS OF SANTA FE, PHASE III	NW 106 BLK OF NW 52ND PL		ALACHUA CO. FL, WASTEWATER
GAINESVILLE	S107518504	ABBEY GLEN	SW 110TH TER		ALACHUA CO. FL
GAINESVILLE	S107519326	WELLINGTON PLACE RECREATION CENTER	NW 112TH ST		ALACHUA CO. FL
GAINESVILLE		FLETCHER'S MILL P.U.D. (POD C)	NW 115TH ST		ALACHUA CO. FL
GAINESVILLE	S103914097	KEMPTON & SELF PLUMBING (WHOLESALE	8000 NW 15TH PL		ALACHUA CO. FL
GAINESVILLE	S107518495	121 NORTH FARMS SUBDIVISION	NW 166TH AVE		ALACHUA CO. FL
GAINESVILLE	S107518883	HICKORY HILLS PUD (ADDITION)	SW 17TH LN		ALACHUA CO. FL
GAINESVILLE	S105422309	SBAC - CREDIT UNION ANNEX	0 SE 18TH ST	32601	ALACHUA CO. FL
GAINESVILLE	S107518620	BURKHARDT SALES & SERVICE	NW 18TH DR		ALACHUA CO. FL
GAINESVILLE	S107519292	UNIVERSITY TERRACE WEST	SW 20TH AVE		ALACHUA CO. FL
GAINESVILLE	S107518784	FOREST PARK (ACCESS & PARKING)	SW 20TH AVE		ALACHUA CO. FL
GAINESVILLE	U001376980	FL RANCH	HWY 231		UST
GAINESVILLE	S107518692	COW PATTI'S S/F SUBDIVISION	NW 234TH ST		ALACHUA CO. FL
GAINESVILLE	S107518748	ELLIS PARK, PUD	NW 23RD AVE		ALACHUA CO. FL
GAINESVILLE	S107518602	BROOKFIELD CLUSTER SUBDIVISION, PH	NW 23RD AVE		ALACHUA CO. FL
GAINESVILLE	S107518603	BROOKFIELD SUBDIVISION PHASE III	NW 23RD AVE		ALACHUA CO. FL
GAINESVILLE	S107518604	BROOKFIELD SUBDIVISION PHASE IV	NW 23RD AVE		ALACHUA CO. FL
GAINESVILLE	S107518605	BROOKFIELD SUBDIVISION, PHASE 2	NW 23RD AVE		ALACHUA CO. FL
GAINESVILLE	S107518915	JAMES STRAMONDO	SW 28TH PL		ALACHUA CO. FL
GAINESVILLE	S107518664	CITY OF GAINESVILLE PARKING LOT 10	NW 2ND AVE	32601	ALACHUA CO. FL
GAINESVILLE	S107518508	ACEPD SUBJECT LIBRARY	201 SE 2ND AVE	32601	ALACHUA CO. FL
GAINESVILLE	S107518509	ACEPD TAPE LIBRARY	201 SE 2ND AVE	32601	ALACHUA CO. FL
GAINESVILLE	S107518513	AL CTY HEALTH DEPT/COMMUNITY SERVI	SE 2ND AVE		ALACHUA CO. FL
GAINESVILLE		HOLMAN SUBDIVISION	NE 32ND AVE		ALACHUA CO. FL
GAINESVILLE		ASHODIAN RURAL AGR, S/D	NW 32ND AVE		ALACHUA CO. FL
GAINESVILLE		WILLIAMS/PROPERTY	3915 SW 32ND AVE		ALACHUA CO. FL
GAINESVILLE		PRAIRIE VIEW TRUST	SW 34TH ST		ALACHUA CO. FL
GAINESVILLE		UNIVERSITY TERRACE CONDOMINIUMS	SW 34TH ST		ALACHUA CO. FL
GAINESVILLE		ST. FRANCILS CATHOLIC HIGH SCHOOL	NW 39TH AVE		ALACHUA CO. FL
GAINESVILLE		ST. FRANCIS CATHOLIC HIGH SCHOOL M	NW 39TH AVE		ALACHUA CO. FL, WASTEWATER
GAINESVILLE		PRAIRIE VIEW TRUST	SW 41ST BLVD		ALACHUA CO. FL
GAINESVILLE		UNIVERSITY OF FLORIDA ATHLETIC HA	NE 41ST TER		ALACHUA CO. FL
GAINESVILLE		GAINESVILLE TECHNOLOGY CENTER	SW 41ST BLVD		ALACHUA CO. FL
GAINESVILLE		GATOR BUILDING MATERIALS	SW 41ST BLVD		ALACHUA CO. FL
GAINESVILLE		GOODYEAR COMMERCIAL TIRE FACILITY	SW 41ST BLVD		ALACHUA CO. FL
GAINESVILLE		BULLARD WAREHOUSE	3201 SW 42ND AVE	32601	ALACHUA CO. FL
GAINESVILLE		B & B OFFICE PRODUCTS / BUSINESS M	SW 42ND ST		ALACHUA CO. FL
GAINESVILLE		FALLON/PROPERTY	SW 42ND AVE		ALACHUA CO. FL
GAINESVILLE		NEWNAN'S LAKE FARMS S/F SUBDIVISIO	SE 4TH AVE		ALACHUA CO. FL
GAINESVILLE		HAMILTON POND SUBDIVISION	NW 4TH PL		ALACHUA CO. FL
GAINESVILLE		PIEDMONT HILLS SUBDIVISION	NW 5000 BLK OF 143RD ST		ALACHUA CO. FL
GAINESVILLE		ULMER MILLER SINGLE FAMILY SUBDIVI	SE 51ST ST		ALACHUA CO. FL
GAINESVILLE	\$107518969	MAGNOLIA PARKE APARTMENTS	NW 51ST ST		ALACHUA CO. FL

ORPHAN SUMMARY

City	EDR ID	Site Name	Site Address	Zip	Database(s)
GAINESVILLE	1004175483	ALA CO HOUSEHOLD HAZ WASTE COLL. C	5125 NE 63RD AVE		ALACHUA CO. FL
GAINESVILLE	S107519184	SUMMER CREEK REPLAT, PHASE I & II,	NW 6400 BLK NW 39TH AVE		ALACHUA CO. FL
GAINESVILLE	S108399573	CITY OF GAINESVILLE	306 NE 6TH AVE RM 348	32601	WASTEWATER
GAINESVILLE	S108399384	ALACHUA COUNTY	306 NE 6TH AVE RM 348	32601	WASTEWATER
GAINESVILLE	1008880062	HISTOLOGY TECH SVC	239 SW 7TH TERRACE STE A	32601	RCRA-SQG
GAINESVILLE	S107518966	LONGLEAF	SW 8800 BLK SW 73RD AVE		ALACHUA CO. FL
GAINESVILLE	S107518690	COURTLEIGH PARK SUBDIVISION	SW 8TH AVE		ALACHUA CO. FL
GAINESVILLE	S107518819	GRANITE PARK STOCKPILE PLAN	SW 8TH AVE		ALACHUA CO. FL
GAINESVILLE	S107518854	HAMPTON RIDGE	SW 8TH AVE		ALACHUA CO. FL
GAINESVILLE	S107518845	HAILE PLANTATION PHASE VI/ VILLAGE	SW 91ST ST		ALACHUA CO. FL
GAINESVILLE	S107518848	HAILE PLANTATION UNIT 30	SW 91ST ST		ALACHUA CO. FL
GAINESVILLE	S107518923	JOHNNY BRASINGTON	SW ARCHER RD		ALACHUA CO. FL
GAINESVILLE	S107518935	KANAPAHA BOTANICAL GARDENS SUMMER	SW ARCHER RD		ALACHUA CO. FL
GAINESVILLE	S107518936	KANAPAHA HIGHLANDS (UNIT 4 & 5 & 6	SW ARCHER RD		ALACHUA CO. FL
GAINESVILLE	S107518937	KANAPAHA OAKS SINGLE FAMILY SUBDIV	SW ARCHER RD		ALACHUA CO. FL
GAINESVILLE	S107518942	KELI & DOCKERY	SW ARCHER RD		ALACHUA CO. FL
GAINESVILLE	S107519221	THE RESERVE AT KANAPAHA	SW ARCHER RD		ALACHUA CO. FL
GAINESVILLE		UF-METHANE DIG	1600 ARCHER RD		ALACHUA CO. FL
GAINESVILLE	S108399975	JEFFERSON 2ND AVENUE	503 2ND AVE		WASTEWATER
GAINESVILLE	S107519079	POWELL & TURNER/PROPERTY	2300 BLK SE 18TH AVE		ALACHUA CO. FL
GAINESVILLE		GAINESVILLE, CITY OF	END OF SE 13TH RD	32601	RCRA-SQG
GAINESVILLE		RAMBLEWOOD PROPERTIES COMP PLAN	SE HAWTHORNE RD		ALACHUA CO. FL
GAINESVILLE	S107519034	NORTHWOOD COMMERCE PARK DEVELOPMEN	US HIGHWAY 441		ALACHUA CO. FL
GAINESVILLE	1008910378	POLARIS OF GAINESVILLE	12556 NORTHWEST HIGHWAY 441		FINDS, WASTEWATER
GAINESVILLE	S103914276	OLD CITY DUMP	0 S MAIN ST	32601	ALACHUA CO. FL
GAINESVILLE	S107518799	GAINESVILLE SHOPPING CENTER	1002 N MAIN ST	32601	ALACHUA CO. FL
GAINESVILLE	S107519090	PRIMECO PERSONAL COMMUNICATIONS TO	S MAIN ST	32601	ALACHUA CO. FL
GAINESVILLE	S107519044	OLD EDWARDS CONCRETE PLANT	S MAIN ST		ALACHUA CO. FL
GAINESVILLE		CAUSSEAUX, RORY P. AGENT FOR FARNS	NEWBERRY RD		ALACHUA CO. FL
GAINESVILLE		ARLINGTON TERRACE	W NEWBERRY RD		ALACHUA CO. FL
GAINESVILLE		BROWN & ROOT BUILDING CO.	107 STADIUM RD	32601	ALACHUA CO. FL
GAINESVILLE		UF-ATHLETIC ASSOC MAINTENANCE	STADIUM RD		ALACHUA CO. FL
GAINESVILLE		UNIVERSITY OF FLORIDA-RHINES HALL	STADIUM RD		ALACHUA CO. FL
GAINESVILLE		UF-ATHLETIC ASSOC MAINTENANCE	0 STADIUM RD		ALACHUA CO. FL
GAINESVILLE		THE HOME DEPOT - GAINESVILLE FL	SWQ NW 53RD AVE / SR-441		WASTEWATER
GAINESVILLE		THE HOME DEPOT - GAINESVILLE, FL	SWQ NW 53RD AVE / SR-441		WASTEWATER
GAINESVILLE		HOGTOWN CREEK FDOT - CITY DEV. SIT	W UNIVERSITY AVE		ALACHUA CO. FL
GAINESVILLE		KLIX FOTO	308A W UNIVERSITY AVE	32601	ALACHUA CO. FL
GAINESVILLE	S107518681		W UNIVERSITY AVE		ALACHUA CO. FL
GAINESVILLE		MESSLER DANCE STUDIO	W UNIVERSITY AVE		ALACHUA CO. FL
GAINESVILLE		MORGAN-MITCHELL APARTMENTS	W UNIVERSITY AVE		ALACHUA CO. FL
GAINESVILLE		GASTON'S TREE SERVICE	0 N US HIGHWAY 441		ALACHUA CO. FL
GAINESVILLE		PRAIRIE VIEW TRUST/PROPERTY	SW WILLISTON RD		ALACHUA CO. FL
GAINESVILLE	S107518901		SW WILLISTON RD		ALACHUA CO. FL
GAINESVILLE		SW 29TH DRIVE EXTENSION	SW WILLISTON RD		ALACHUA CO. FL
KEYSTONE HEIGHTS		B W SERVICES INC	ROUTE 1 BOX 742	32601	RCRA-SQG, FINDS
MICANOPY		FLORIDA DNR/PAYNES PRAIRIE PRESERV	0 US HIGHWAY 441		ALACHUA CO. FL
	2.230.0011				=::=::==::=

To maintain currency of the following federal and state databases, EDR contacts the appropriate governmental agency on a monthly or quarterly basis, as required.

Number of Days to Update: Provides confirmation that EDR is reporting records that have been updated within 90 days from the date the government agency made the information available to the public.

FEDERAL RECORDS

NPL: National Priority List

National Priorities List (Superfund). The NPL is a subset of CERCLIS and identifies over 1,200 sites for priority cleanup under the Superfund Program. NPL sites may encompass relatively large areas. As such, EDR provides polygon coverage for over 1,000 NPL site boundaries produced by EPA's Environmental Photographic Interpretation Center (EPIC) and regional EPA offices.

Date of Government Version: 04/20/2007 Source: EPA
Date Data Arrived at EDR: 05/03/2007 Telephone: N/A

Date Made Active in Reports: 07/05/2007 Last EDR Contact: 05/03/2007

Number of Days to Update: 63

Next Scheduled EDR Contact: 07/30/2007

Data Release Frequency: Quarterly

NPL Site Boundaries

Sources:

EPA's Environmental Photographic Interpretation Center (EPIC)

Telephone: 202-564-7333

EPA Region 1 EPA Region 6

Telephone 617-918-1143 Telephone: 214-655-6659

EPA Region 3 EPA Region 7

Telephone 215-814-5418 Telephone: 913-551-7247

EPA Region 4 EPA Region 8

Telephone 404-562-8033 Telephone: 303-312-6774

EPA Region 5 EPA Region 9

Telephone 312-886-6686 Telephone: 415-947-4246

EPA Region 10

Telephone 206-553-8665

Proposed NPL: Proposed National Priority List Sites

A site that has been proposed for listing on the National Priorities List through the issuance of a proposed rule in the Federal Register. EPA then accepts public comments on the site, responds to the comments, and places on the NPL those sites that continue to meet the requirements for listing.

Date of Government Version: 04/20/2007 Source: EPA
Date Data Arrived at EDR: 05/03/2007 Telephone: N/A

Number of Days to Update: 63

Next Scheduled EDR Contact: 07/30/2007

Data Release Frequency: Quarterly

DELISTED NPL: National Priority List Deletions

The National Oil and Hazardous Substances Pollution Contingency Plan (NCP) establishes the criteria that the EPA uses to delete sites from the NPL. In accordance with 40 CFR 300.425.(e), sites may be deleted from the NPL where no further response is appropriate.

Date of Government Version: 04/20/2007 Source: EPA
Date Data Arrived at EDR: 05/03/2007 Telephone: N/A

Number of Days to Update: 53

Next Scheduled EDR Contact: 07/30/2007

Data Release Frequency: Quarterly

NPL LIENS: Federal Superfund Liens

Federal Superfund Liens. Under the authority granted the USEPA by CERCLA of 1980, the USEPA has the authority to file liens against real property in order to recover remedial action expenditures or when the property owner received notification of potential liability. USEPA compiles a listing of filed notices of Superfund Liens.

Source: EPA

Date of Government Version: 10/15/1991 Date Data Arrived at EDR: 02/02/1994 Date Made Active in Reports: 03/30/1994 Number of Days to Update: 56

Telephone: 202-564-4267 Last EDR Contact: 05/21/2007

Next Scheduled EDR Contact: 08/20/2007 Data Release Frequency: No Update Planned

CERCLIS: Comprehensive Environmental Response, Compensation, and Liability Information System

CERCLIS contains data on potentially hazardous waste sites that have been reported to the USEPA by states, municipalities, private companies and private persons, pursuant to Section 103 of the Comprehensive Environmental Response, Compensation, and Liability Act (CERCLA). CERCLIS contains sites which are either proposed to or on the National Priorities List (NPL) and sites which are in the screening and assessment phase for possible inclusion on the NPL.

Date of Government Version: 02/27/2007 Date Data Arrived at EDR: 03/21/2007 Date Made Active in Reports: 04/27/2007

Source: EPA Telephone: 703-412-9810 Last EDR Contact: 06/20/2007

Number of Days to Update: 37

Next Scheduled EDR Contact: 09/17/2007 Data Release Frequency: Quarterly

CERCLIS-NFRAP: CERCLIS No Further Remedial Action Planned

Archived sites are sites that have been removed and archived from the inventory of CERCLIS sites. Archived status indicates that, to the best of EPA's knowledge, assessment at a site has been completed and that EPA has determined no further steps will be taken to list this site on the National Priorities List (NPL), unless information indicates this decision was not appropriate or other considerations require a recommendation for listing at a later time. This decision does not necessarily mean that there is no hazard associated with a given site; it only means that. based upon available information, the location is not judged to be a potential NPL site.

Date of Government Version: 03/21/2007 Date Data Arrived at EDR: 04/27/2007 Date Made Active in Reports: 05/25/2007 Source: EPA

Telephone: 703-412-9810 Last EDR Contact: 06/15/2007

Number of Days to Update: 28

Next Scheduled EDR Contact: 09/17/2007 Data Release Frequency: Quarterly

CORRACTS: Corrective Action Report

CORRACTS identifies hazardous waste handlers with RCRA corrective action activity.

Date of Government Version: 03/14/2007 Date Data Arrived at EDR: 03/20/2007 Date Made Active in Reports: 04/27/2007 Source: EPA

Telephone: 800-424-9346 Last EDR Contact: 06/04/2007

Number of Days to Update: 38

Next Scheduled EDR Contact: 09/03/2007 Data Release Frequency: Quarterly

RCRA: Resource Conservation and Recovery Act Information

RCRAInfo is EPA's comprehensive information system, providing access to data supporting the Resource Conservation and Recovery Act (RCRA) of 1976 and the Hazardous and Solid Waste Amendments (HSWA) of 1984. RCRAInfo replaces the data recording and reporting abilities of the Resource Conservation and Recovery Information System (RCRIS). The database includes selective information on sites which generate, transport, store, treat and/or dispose of hazardous waste as defined by the Resource Conservation and Recovery Act (RCRA). Conditionally exempt small quantity generators (CESQGs) generate less than 100 kg of hazardous waste, or less than 1 kg of acutely hazardous waste per month. Small quantity generators (SQGs) generate between 100 kg and 1,000 kg of hazardous waste per month. Large quantity generators (LQGs) generate over 1,000 kilograms (kg) of hazardous waste, or over 1 kg of acutely hazardous waste per month. Transporters are individuals or entities that move hazardous waste from the generator off-site to a facility that can recycle, treat, store, or dispose of the waste. TSDFs treat, store, or dispose of the waste.

Date of Government Version: 06/13/2006 Date Data Arrived at EDR: 06/28/2006 Date Made Active in Reports: 08/23/2006

Number of Days to Update: 56

Source: EPA

Telephone: (404) 562-8651 Last EDR Contact: 06/05/2007

Next Scheduled EDR Contact: 07/16/2007 Data Release Frequency: Quarterly

ERNS: Emergency Response Notification System

Emergency Response Notification System. ERNS records and stores information on reported releases of oil and hazardous substances.

Date of Government Version: 12/31/2006 Date Data Arrived at EDR: 01/24/2007 Date Made Active in Reports: 03/12/2007

Number of Days to Update: 47

Source: National Response Center, United States Coast Guard

Telephone: 202-267-2180 Last EDR Contact: 04/24/2007

Next Scheduled EDR Contact: 07/23/2007 Data Release Frequency: Annually

HMIRS: Hazardous Materials Information Reporting System

Hazardous Materials Incident Report System. HMIRS contains hazardous material spill incidents reported to DOT.

Date of Government Version: 03/05/2007 Date Data Arrived at EDR: 04/17/2007 Date Made Active in Reports: 05/14/2007

Number of Days to Update: 27

Source: U.S. Department of Transportation

Telephone: 202-366-4555 Last EDR Contact: 04/17/2007

Next Scheduled EDR Contact: 07/16/2007 Data Release Frequency: Annually

US ENG CONTROLS: Engineering Controls Sites List

A listing of sites with engineering controls in place. Engineering controls include various forms of caps, building foundations, liners, and treatment methods to create pathway elimination for regulated substances to enter environmental media or effect human health.

Date of Government Version: 04/20/2007 Date Data Arrived at EDR: 04/26/2007 Date Made Active in Reports: 05/25/2007

Number of Days to Update: 29

Source: Environmental Protection Agency

Telephone: 703-603-8905 Last EDR Contact: 07/02/2007

Next Scheduled EDR Contact: 10/01/2007 Data Release Frequency: Varies

US INST CONTROL: Sites with Institutional Controls

A listing of sites with institutional controls in place. Institutional controls include administrative measures, such as groundwater use restrictions, construction restrictions, property use restrictions, and post remediation care requirements intended to prevent exposure to contaminants remaining on site. Deed restrictions are generally required as part of the institutional controls.

Date of Government Version: 04/20/2007 Date Data Arrived at EDR: 04/26/2007 Date Made Active in Reports: 05/25/2007

Number of Days to Update: 29

Source: Environmental Protection Agency

Telephone: 703-603-8905 Last EDR Contact: 07/02/2007

Next Scheduled EDR Contact: 10/01/2007

Data Release Frequency: Varies

DOD: Department of Defense Sites

This data set consists of federally owned or administered lands, administered by the Department of Defense, that have any area equal to or greater than 640 acres of the United States, Puerto Rico, and the U.S. Virgin Islands.

Date of Government Version: 12/31/2005 Date Data Arrived at EDR: 11/10/2006 Date Made Active in Reports: 01/11/2007

Number of Days to Update: 62

Source: USGS Telephone: 703-692-8801 Last EDR Contact: 05/11/2007

Next Scheduled EDR Contact: 08/06/2007 Data Release Frequency: Semi-Annually

FUDS: Formerly Used Defense Sites

The listing includes locations of Formerly Used Defense Sites properties where the US Army Corps of Engineers is actively working or will take necessary cleanup actions.

Date of Government Version: 12/31/2005 Date Data Arrived at EDR: 09/20/2006 Date Made Active in Reports: 11/22/2006

Number of Days to Update: 63

Source: U.S. Army Corps of Engineers

Telephone: 202-528-4285 Last EDR Contact: 07/02/2007

Next Scheduled EDR Contact: 10/01/2007 Data Release Frequency: Varies

US BROWNFIELDS: A Listing of Brownfields Sites

Included in the listing are brownfields properties addresses by Cooperative Agreement Recipients and brownfields properties addressed by Targeted Brownfields Assessments. Targeted Brownfields Assessments-EPA's Targeted Brownfields Assessments (TBA) program is designed to help states, tribes, and municipalities--especially those without EPA Brownfields Assessment Demonstration Pilots--minimize the uncertainties of contamination often associated with brownfields. Under the TBA program, EPA provides funding and/or technical assistance for environmental assessments at brownfields sites throughout the country. Targeted Brownfields Assessments supplement and work with other efforts under EPA's Brownfields Initiative to promote cleanup and redevelopment of brownfields. Cooperative Agreement Recipients-States, political subdivisions, territories, and Indian tribes become Brownfields Cleanup Revolving Loan Fund (BCRLF) cooperative agreement recipients when they enter into BCRLF cooperative agreements with the U.S. EPA selects BCRLF cooperative agreement recipients based on a proposal and application process. BCRLF cooperative agreement recipients must use EPA funds provided through BCRLF cooperative agreement for specified brownfields-related cleanup activities.

Date of Government Version: 04/04/2007 Date Data Arrived at EDR: 04/04/2007 Date Made Active in Reports: 05/25/2007

Number of Days to Update: 51

Source: Environmental Protection Agency

Telephone: 202-566-2777 Last EDR Contact: 06/11/2007

Next Scheduled EDR Contact: 09/10/2007 Data Release Frequency: Semi-Annually

CONSENT: Superfund (CERCLA) Consent Decrees

Major legal settlements that establish responsibility and standards for cleanup at NPL (Superfund) sites. Released periodically by United States District Courts after settlement by parties to litigation matters.

Date of Government Version: 08/23/2006 Date Data Arrived at EDR: 03/06/2007 Date Made Active in Reports: 04/10/2007

Number of Days to Update: 35

Source: Department of Justice, Consent Decree Library

Telephone: Varies

Last EDR Contact: 04/23/2007

Next Scheduled EDR Contact: 07/23/2007 Data Release Frequency: Varies

ROD: Records Of Decision

Record of Decision. ROD documents mandate a permanent remedy at an NPL (Superfund) site containing technical and health information to aid in the cleanup.

Date of Government Version: 03/27/2007 Date Data Arrived at EDR: 03/27/2007 Date Made Active in Reports: 04/27/2007

Number of Days to Update: 31

Source: EPA

Telephone: 703-416-0223 Last EDR Contact: 07/02/2007

Next Scheduled EDR Contact: 10/01/2007 Data Release Frequency: Annually

UMTRA: Uranium Mill Tailings Sites

Uranium ore was mined by private companies for federal government use in national defense programs. When the mills shut down, large piles of the sand-like material (mill tailings) remain after uranium has been extracted from the ore. Levels of human exposure to radioactive materials from the piles are low; however, in some cases tailings were used as construction materials before the potential health hazards of the tailings were recognized.

Date of Government Version: 12/31/2005 Date Data Arrived at EDR: 11/08/2006 Date Made Active in Reports: 01/29/2007

Number of Days to Update: 82

Source: Department of Energy Telephone: 505-845-0011 Last EDR Contact: 07/05/2007

Next Scheduled EDR Contact: 09/17/2007

Data Release Frequency: Varies

ODI: Open Dump Inventory

An open dump is defined as a disposal facility that does not comply with one or more of the Part 257 or Part 258 Subtitle D Criteria.

Date of Government Version: 06/30/1985 Date Data Arrived at EDR: 08/09/2004 Date Made Active in Reports: 09/17/2004

Number of Days to Update: 39

Source: Environmental Protection Agency

Telephone: 800-424-9346 Last EDR Contact: 06/09/2004 Next Scheduled EDR Contact: N/A

Data Release Frequency: No Update Planned

TRIS: Toxic Chemical Release Inventory System

Toxic Release Inventory System. TRIS identifies facilities which release toxic chemicals to the air, water and land in reportable quantities under SARA Title III Section 313.

Date of Government Version: 12/31/2005 Date Data Arrived at EDR: 04/27/2007 Date Made Active in Reports: 07/05/2007

Number of Days to Update: 69

Source: EPA

Telephone: 202-566-0250 Last EDR Contact: 06/19/2007

Next Scheduled EDR Contact: 09/17/2007 Data Release Frequency: Annually

TSCA: Toxic Substances Control Act

Toxic Substances Control Act. TSCA identifies manufacturers and importers of chemical substances included on the TSCA Chemical Substance Inventory list. It includes data on the production volume of these substances by plant site.

Date of Government Version: 12/31/2002 Date Data Arrived at EDR: 04/14/2006 Date Made Active in Reports: 05/30/2006

Number of Days to Update: 46

Source: EPA

Telephone: 202-260-5521 Last EDR Contact: 04/16/2007

Next Scheduled EDR Contact: 07/16/2007 Data Release Frequency: Every 4 Years

FTTS: FIFRA/ TSCA Tracking System - FIFRA (Federal Insecticide, Fungicide, & Rodenticide Act)/TSCA (Toxic Substances Control Act) FTTS tracks administrative cases and pesticide enforcement actions and compliance activities related to FIFRA,

TSCA and EPCRA (Emergency Planning and Community Right-to-Know Act). To maintain currency, EDR contacts the Agency on a quarterly basis.

Date of Government Version: 04/13/2007 Date Data Arrived at EDR: 04/25/2007 Date Made Active in Reports: 07/05/2007

Number of Days to Update: 71

Source: EPA/Office of Prevention, Pesticides and Toxic Substances

Telephone: 202-566-1667 Last EDR Contact: 06/15/2007

Next Scheduled EDR Contact: 09/17/2007 Data Release Frequency: Quarterly

FTTS INSP: FIFRA/ TSCA Tracking System - FIFRA (Federal Insecticide, Fungicide, & Rodenticide Act)/TSCA (Toxic Substances Control Act)
A listing of FIFRA/TSCA Tracking System (FTTS) inspections and enforcements.

Date of Government Version: 04/13/2007 Date Data Arrived at EDR: 04/25/2007 Date Made Active in Reports: 07/05/2007

Number of Days to Update: 71

Source: EPA Telephone: 202-566-1667 Last EDR Contact: 06/15/2007

Next Scheduled EDR Contact: 09/17/2007 Data Release Frequency: Quarterly

SSTS: Section 7 Tracking Systems

Section 7 of the Federal Insecticide, Fungicide and Rodenticide Act, as amended (92 Stat. 829) requires all registered pesticide-producing establishments to submit a report to the Environmental Protection Agency by March 1st each year. Each establishment must report the types and amounts of pesticides, active ingredients and devices being produced, and those having been produced and sold or distributed in the past year.

Date of Government Version: 12/31/2005 Date Data Arrived at EDR: 03/13/2007 Date Made Active in Reports: 04/27/2007

Number of Days to Update: 45

Source: EPA

Telephone: 202-564-4203 Last EDR Contact: 04/12/2007

Next Scheduled EDR Contact: 07/16/2007 Data Release Frequency: Annually

LIENS 2: CERCLA Lien Information

A Federal CERCLA ('Superfund') lien can exist by operation of law at any site or property at which EPA has spent Superfund monies. These monies are spent to investigate and address releases and threatened releases of contamination. CERCLIS provides information as to the identity of these sites and properties.

Date of Government Version: 03/08/2007 Date Data Arrived at EDR: 04/12/2007 Date Made Active in Reports: 05/14/2007

Number of Days to Update: 32

Source: Environmental Protection Agency

Telephone: 202-564-6023 Last EDR Contact: 05/21/2007

Next Scheduled EDR Contact: 08/20/2007 Data Release Frequency: Varies

RADINFO: Radiation Information Database

The Radiation Information Database (RADINFO) contains information about facilities that are regulated by U.S. Environmental Protection Agency (EPA) regulations for radiation and radioactivity.

Date of Government Version: 05/01/2007 Date Data Arrived at EDR: 05/03/2007 Date Made Active in Reports: 05/25/2007

Number of Days to Update: 22

Source: Environmental Protection Agency

Telephone: 202-343-9775 Last EDR Contact: 05/03/2007

Next Scheduled EDR Contact: 07/30/2007 Data Release Frequency: Quarterly

CDL: Clandestine Drug Labs

A listing of clandestine drug lab locations. The U.S. Department of Justice ("the Department") provides this web site as a public service. It contains addresses of some locations where law enforcement agencies reported they found chemicals or other items that indicated the presence of either clandestine drug laboratories or dumpsites. In most cases, the source of the entries is not the Department, and the Department has not verified the entry and does not guarantee its accuracy. Members of the public must verify the accuracy of all entries by, for example, contacting local law enforcement and local health departments.

Date of Government Version: 12/01/2006 Date Data Arrived at EDR: 01/08/2007 Date Made Active in Reports: 01/11/2007

Number of Days to Update: 3

Source: Drug Enforcement Administration

Telephone: 202-307-1000 Last EDR Contact: 06/29/2007

Next Scheduled EDR Contact: 09/24/2007 Data Release Frequency: Quarterly

HIST FTTS: FIFRA/TSCA Tracking System Administrative Case Listing

A complete administrative case listing from the FIFRA/TSCA Tracking System (FTTS) for all ten EPA regions. The information was obtained from the National Compliance Database (NCDB). NCDB supports the implementation of FIFRA (Federal Insecticide, Fungicide, and Rodenticide Act) and TSCA (Toxic Substances Control Act). Some EPA regions are now closing out records. Because of that, and the fact that some EPA regions are not providing EPA Headquarters with updated records, it was decided to create a HIST FTTS database. It included records that may not be included in the newer FTTS database updates. This database is no longer updated.

Date of Government Version: 10/19/2006 Date Data Arrived at EDR: 03/01/2007 Date Made Active in Reports: 04/10/2007

Number of Days to Update: 40

Source: Environmental Protection Agency

Telephone: 202-564-2501 Last EDR Contact: 06/15/2007

Next Scheduled EDR Contact: 09/17/2007 Data Release Frequency: No Update Planned

ICIS: Integrated Compliance Information System

The Integrated Compliance Information System (ICIS) supports the information needs of the national enforcement and compliance program as well as the unique needs of the National Pollutant Discharge Elimination System (NPDES) program.

Date of Government Version: 02/21/2007 Date Data Arrived at EDR: 04/03/2007 Date Made Active in Reports: 05/14/2007

Number of Days to Update: 41

Source: Environmental Protection Agency

Telephone: 202-564-5088 Last EDR Contact: 06/22/2007

Next Scheduled EDR Contact: 07/16/2007 Data Release Frequency: Quarterly

LUCIS: Land Use Control Information System

LUCIS contains records of land use control information pertaining to the former Navy Base Realignment and Closure properties.

Date of Government Version: 12/09/2005 Date Data Arrived at EDR: 12/11/2006 Date Made Active in Reports: 01/11/2007

Number of Days to Update: 31

Source: Department of the Navy Telephone: 843-820-7326 Last EDR Contact: 06/11/2007

Next Scheduled EDR Contact: 09/10/2007 Data Release Frequency: Varies

DOT OPS: Incident and Accident Data

Department of Transporation, Office of Pipeline Safety Incident and Accident data.

Date of Government Version: 05/14/2007 Date Data Arrived at EDR: 05/30/2007 Date Made Active in Reports: 07/05/2007

Number of Days to Update: 36

Source: Department of Transporation, Office of Pipeline Safety

Telephone: 202-366-4595 Last EDR Contact: 05/30/2007

Next Scheduled EDR Contact: 08/27/2007

Data Release Frequency: Varies

PADS: PCB Activity Database System

PCB Activity Database. PADS Identifies generators, transporters, commercial storers and/or brokers and disposers of PCB's who are required to notify the EPA of such activities.

Date of Government Version: 10/17/2006 Date Data Arrived at EDR: 11/29/2006 Date Made Active in Reports: 01/11/2007

Number of Days to Update: 43

Source: EPA

Telephone: 202-566-0500 Last EDR Contact: 06/08/2007

Next Scheduled EDR Contact: 08/06/2007 Data Release Frequency: Annually

MLTS: Material Licensing Tracking System

MLTS is maintained by the Nuclear Regulatory Commission and contains a list of approximately 8,100 sites which possess or use radioactive materials and which are subject to NRC licensing requirements. To maintain currency, EDR contacts the Agency on a quarterly basis.

Date of Government Version: 04/05/2007 Date Data Arrived at EDR: 04/25/2007 Date Made Active in Reports: 05/25/2007

Number of Days to Update: 30

Source: Nuclear Regulatory Commission

Telephone: 301-415-7169 Last EDR Contact: 07/02/2007

Next Scheduled EDR Contact: 10/01/2007 Data Release Frequency: Quarterly

MINES: Mines Master Index File

Contains all mine identification numbers issued for mines active or opened since 1971. The data also includes violation information.

Date of Government Version: 02/06/2007 Date Data Arrived at EDR: 03/28/2007 Date Made Active in Reports: 05/14/2007

Number of Days to Update: 47

Source: Department of Labor, Mine Safety and Health Administration

Telephone: 303-231-5959 Last EDR Contact: 06/28/2007

Next Scheduled EDR Contact: 09/24/2007 Data Release Frequency: Semi-Annually

FINDS: Facility Index System/Facility Registry System

Facility Index System. FINDS contains both facility information and 'pointers' to other sources that contain more detail. EDR includes the following FINDS databases in this report: PCS (Permit Compliance System), AIRS (Aerometric Information Retrieval System), DOCKET (Enforcement Docket used to manage and track information on civil judicial enforcement cases for all environmental statutes), FURS (Federal Underground Injection Control), C-DOCKET (Criminal Docket System used to track criminal enforcement actions for all environmental statutes), FFIS (Federal Facilities Information System), STATE (State Environmental Laws and Statutes), and PADS (PCB Activity Data System).

Date of Government Version: 04/12/2007 Date Data Arrived at EDR: 05/17/2007 Date Made Active in Reports: 07/05/2007

Number of Days to Update: 49

Source: EPA Telephone: (404) 562-9900 Last EDR Contact: 07/02/2007

Next Scheduled EDR Contact: 10/01/2007 Data Release Frequency: Quarterly

RAATS: RCRA Administrative Action Tracking System

RCRA Administration Action Tracking System. RAATS contains records based on enforcement actions issued under RCRA pertaining to major violators and includes administrative and civil actions brought by the EPA. For administration actions after September 30, 1995, data entry in the RAATS database was discontinued. EPA will retain a copy of the database for historical records. It was necessary to terminate RAATS because a decrease in agency resources made it impossible to continue to update the information contained in the database.

Date of Government Version: 04/17/1995 Date Data Arrived at EDR: 07/03/1995 Date Made Active in Reports: 08/07/1995

Number of Days to Update: 35

Source: EPA

Telephone: 202-564-4104 Last EDR Contact: 06/04/2007

Next Scheduled EDR Contact: 09/03/2007 Data Release Frequency: No Update Planned

BRS: Biennial Reporting System

The Biennial Reporting System is a national system administered by the EPA that collects data on the generation and management of hazardous waste. BRS captures detailed data from two groups: Large Quantity Generators (LQG) and Treatment, Storage, and Disposal Facilities.

Date of Government Version: 12/31/2005 Date Data Arrived at EDR: 03/06/2007 Date Made Active in Reports: 04/13/2007

Number of Days to Update: 38

Source: EPA/NTIS Telephone: 800-424-9346 Last EDR Contact: 06/12/2007

Next Scheduled EDR Contact: 09/10/2007 Data Release Frequency: Biennially

USGS WATER WELLS: National Water Information System (NWIS)

This database consists of well records in the United States. Available site descriptive information includes well location information (latitude and longitude, well depth, site use, water use, and aquifer).

Date of Government Version: 03/25/2005 Date Data Arrived at EDR: 03/25/2005 Date Made Active in Reports: N/A

Number of Days to Update: 0

Source: USGS Telephone: N/A

Last EDR Contact: 03/25/2005 Next Scheduled EDR Contact: N/A Data Release Frequency: N/A

PWS: Public Water System Data

This Safe Drinking Water Information System (SDWIS) file contains public water systems name and address, population served and the primary source of water

Date of Government Version: 02/24/2000 Date Data Arrived at EDR: 04/27/2005 Date Made Active in Reports: N/A

Number of Days to Update: 0

Source: EPA Telephone: N/A

Last EDR Contact: 05/21/2007

Next Scheduled EDR Contact: 08/20/2007

Data Release Frequency: N/A

STATE AND LOCAL RECORDS

SHWS: Florida's State-Funded Action Sites

State Hazardous Waste Sites. State hazardous waste site records are the states' equivalent to CERCLIS. These sites may or may not already be listed on the federal CERCLIS list. Priority sites planned for cleanup using state funds (state equivalent of Superfund) are identified along with sites where cleanup will be paid for by potentially responsible parties. Available information varies by state.

Date of Government Version: 01/29/2007 Date Data Arrived at EDR: 03/21/2007 Date Made Active in Reports: 04/04/2007

Number of Days to Update: 14

Source: Department of Environmental Protection

Telephone: 850-488-0190 Last EDR Contact: 06/22/2007

Next Scheduled EDR Contact: 09/17/2007 Data Release Frequency: Semi-Annually

SWF/LF: Solid Waste Facility Database

Solid Waste Facilities/Landfill Sites. SWF/LF type records typically contain an inventory of solid waste disposal facilities or landfills in a particular state. Depending on the state, these may be active or inactive facilities or open dumps that failed to meet RCRA Subtitle D Section 4004 criteria for solid waste landfills or disposal sites.

Date of Government Version: 05/15/2007 Date Data Arrived at EDR: 05/16/2007 Date Made Active in Reports: 06/14/2007

Number of Days to Update: 29

Source: Department of Environmental Protection

Telephone: 850-922-7121 Last EDR Contact: 08/13/2007

Next Scheduled EDR Contact: 08/13/2007 Data Release Frequency: Semi-Annually

LUST: PCT01 - Petroleum Contamination Detail Report

Leaking Underground Storage Tank Incident Reports. LUST records contain an inventory of reported leaking underground storage tank incidents. Not all states maintain these records, and the information stored varies by state.

Date of Government Version: 05/01/2007 Date Data Arrived at EDR: 05/31/2007 Date Made Active in Reports: 06/14/2007

Number of Days to Update: 14

Source: Department of Environmental Protection

Telephone: 850-245-8839 Last EDR Contact: 05/31/2007

Next Scheduled EDR Contact: 08/27/2007 Data Release Frequency: Quarterly

UST: STI02 - Facility/Owner/Tank Report

Registered Underground Storage Tanks. UST's are regulated under Subtitle I of the Resource Conservation and Recovery Act (RCRA) and must be registered with the state department responsible for administering the UST program. Available information varies by state program.

Date of Government Version: 05/01/2007 Date Data Arrived at EDR: 05/31/2007 Date Made Active in Reports: 06/19/2007

Number of Days to Update: 19

Source: Department of Environmental Protection

Telephone: 850-245-8839 Last EDR Contact: 05/31/2007

Next Scheduled EDR Contact: 08/27/2007 Data Release Frequency: Quarterly

AST: STI02 - Facility/Owner/Tank Report Registered Aboveground Storage Tanks.

Date of Government Version: 05/01/2007 Date Data Arrived at EDR: 05/31/2007 Date Made Active in Reports: 06/19/2007

Number of Days to Update: 19

Source: Department of Environmental Protection

Telephone: 850-245-8839 Last EDR Contact: 05/31/2007

Next Scheduled EDR Contact: 08/27/2007 Data Release Frequency: Quarterly

FL SITES: Sites List

This summary status report was developed from a number of lists including the Eckhardt list, the Moffit list, the EPA Hazardous Waste Sites list, EPA's Emergency & Remedial Response information System list (RCRA Section 3012) & existing department lists such as the obsolete uncontrolled Hazardous Waste Sites list. This list is no longer updated.

Date of Government Version: 12/31/1989 Date Data Arrived at EDR: 05/09/1994 Date Made Active in Reports: 08/04/1994

Number of Days to Update: 87

Source: Department of Environmental Protection

Telephone: 850-245-8705 Last EDR Contact: 03/24/1994 Next Scheduled EDR Contact: N/A

Data Release Frequency: No Update Planned

SPILLS: Oil and Hazardous Materials Incidents

Statewide oil and hazardous materials inland incidents.

Date of Government Version: 11/16/2006 Date Data Arrived at EDR: 11/20/2006 Date Made Active in Reports: 12/15/2006

Number of Days to Update: 25

Source: Department of Environmental Protection

Telephone: 850-488-2974 Last EDR Contact: 06/29/2007

Next Scheduled EDR Contact: 08/06/2007 Data Release Frequency: Semi-Annually

ENG CONTROLS: Institutional Controls Registry

The registry is a database of all contaminated sites in the state of Florida which are subject to engineering controls. Engineering Controls encompass a variety of engineered remedies to contain and/or reduce contamination, and/or physical barriers intended to limit access to property. ECs include fences, signs, guards, landfill caps, provision of potable water, slurry walls, sheet pile (vertical caps), pumping and treatment of groundwater, monitoring wells, and vapor extraction systems.

Date of Government Version: 04/02/2007 Date Data Arrived at EDR: 05/01/2007 Date Made Active in Reports: 05/21/2007

Number of Days to Update: 20

Source: Department of Environmental Protection

Telephone: 850-245-8927 Last EDR Contact: 04/30/2007

Next Scheduled EDR Contact: 07/30/2007 Data Release Frequency: Semi-Annually

Inst Control: Institutional Controls Registry

The registry is a database of all contaminated sites in the state of Florida which are subject to institutional and engineering controls.

Date of Government Version: 04/02/2007 Date Data Arrived at EDR: 05/01/2007 Date Made Active in Reports: 05/21/2007

Number of Days to Update: 20

Source: Department of Environmental Protection

Telephone: 850-245-8927 Last EDR Contact: 04/30/2007

Next Scheduled EDR Contact: 07/30/2007 Data Release Frequency: Semi-Annually

VCP: Voluntary Cleanup Sites

Listing of closed and active voluntary cleanup sites.

Date of Government Version: 04/12/2007 Date Data Arrived at EDR: 04/17/2007 Date Made Active in Reports: 05/21/2007

Number of Days to Update: 34

Source: Department of Environmental Protection

Telephone: 850-245-8705 Last EDR Contact: 06/18/2007

Next Scheduled EDR Contact: 09/17/2007 Data Release Frequency: Varies

DRYCLEANERS: Drycleaning Facilities

Date of Government Version: 05/01/2007 Date Data Arrived at EDR: 05/23/2007 Date Made Active in Reports: 06/14/2007

Number of Days to Update: 22

Source: Department of Environmental Protection

Telephone: 850-245-8927 Last EDR Contact: 05/23/2007

Next Scheduled EDR Contact: 08/20/2007 Data Release Frequency: Semi-Annually

PRIORITYCLEANERS: Priority Ranking List

The Florida Legislature has established a state-funded program to cleanup properties that are contaminated as a result of the operations of a drycleaning facility.

Date of Government Version: 03/12/2007 Date Data Arrived at EDR: 03/14/2007 Date Made Active in Reports: 04/04/2007

Number of Days to Update: 21

Source: Department of Environmental Protection

Telephone: 850-245-8927 Last EDR Contact: 06/25/2007

Next Scheduled EDR Contact: 09/10/2007 Data Release Frequency: Varies

DEDB: Ethylene Dibromide Database Results

Ethylene dibromide (EDB), a soil fumigant, that has been detected in drinking water wells. The amount found exceeds the maximum contaminant level as stated in Chapter 62-550 or 520. It is a potential threat to public health when present in drinking water.

Date of Government Version: 04/18/2007 Date Data Arrived at EDR: 05/04/2007 Date Made Active in Reports: 05/21/2007

Number of Days to Update: 17

Source: Department of Environmental Protection

Telephone: 850-245-8335 Last EDR Contact: 04/16/2007

Next Scheduled EDR Contact: 07/16/2007 Data Release Frequency: Varies

BROWNFIELDS: Brownfield Areas

Brownfields are abandoned, idled, or underused industrial and commercial facilities where expansion or redevelopment is complicated by real or perceived environmental contamination. Florida's Brownfields Redevelopment Acti primary goals are to reduce health and environmental hazards on existing commercial and industrial sites that are abandoned or underused due to these hazards and create financial and regulatory incentives to encourage voluntary cleanup and redevelopment of sites.

Date of Government Version: 04/29/2007 Date Data Arrived at EDR: 05/02/2007 Date Made Active in Reports: 05/21/2007

Number of Days to Update: 19

Source: Department of Environmental Protection

Telephone: 850-245-8927 Last EDR Contact: 05/02/2007

Next Scheduled EDR Contact: 07/30/2007 Data Release Frequency: Semi-Annually

WASTEWATER: Wastewater Facility Regulation Database

Domestic and industrial wastewater facilities.

Date of Government Version: 02/06/2007 Date Data Arrived at EDR: 03/07/2007 Date Made Active in Reports: 04/04/2007

Number of Days to Update: 28

Source: Department of Environmental Protection

Telephone: 850-921-9495 Last EDR Contact: 06/06/2007

Next Scheduled EDR Contact: 09/03/2007 Data Release Frequency: Quarterly

AIRS: Permitted Facilities Listing

A listing of Air Resources Management permits.

Date of Government Version: 12/29/2006 Date Data Arrived at EDR: 01/02/2007 Date Made Active in Reports: 01/24/2007

Number of Days to Update: 22

Source: Department of Environmental Protection

Telephone: 850-921-9558 Last EDR Contact: 06/11/2007

Next Scheduled EDR Contact: 08/27/2007 Data Release Frequency: Varies

FL Cattle Dip. Vats: Cattle Dipping Vats

From the 1910 s through the 1950 s, these vats were filled with an arsenic solution for the control and eradication of the cattle fever tick. Other pesticides, such as DDT, were also widely used. By State law, all cattle, horses, mules, goats, and other susceptible animals were required to be dipped every 14 days. Under certain circumstances, the arsenic and other pesticides remaining at the site may present an environmental or public health hazard.

Date of Government Version: 05/01/1994 Date Data Arrived at EDR: 06/06/1994 Date Made Active in Reports: 08/17/1994

Number of Days to Update: 72

Source: Department of Environmental Protection

Telephone: 850-488-3601 Last EDR Contact: 06/29/2007

Next Scheduled EDR Contact: 08/06/2007 Data Release Frequency: No Update Planned

TIER 2: Tier 2 Facility Listing

A listing of facilities which store or manufacture hazardous materials that submit a chemical inventory report.

Date of Government Version: 04/10/2007 Date Data Arrived at EDR: 04/25/2007 Date Made Active in Reports: 05/21/2007

Number of Days to Update: 26

Source: Department of Environmental Protection

Telephone: 850-413-9921 Last EDR Contact: 07/09/2007

Next Scheduled EDR Contact: 10/08/2007

Data Release Frequency: Varies

TRIBAL RECORDS

INDIAN RESERV: Indian Reservations

This map layer portrays Indian administered lands of the United States that have any area equal to or greater

than 640 acres.

Date of Government Version: 12/31/2005 Date Data Arrived at EDR: 02/06/2006 Date Made Active in Reports: 01/11/2007

Number of Days to Update: 339

Source: USGS

Telephone: 202-208-3710 Last EDR Contact: 05/11/2007

Next Scheduled EDR Contact: 08/06/2007 Data Release Frequency: Semi-Annually

INDIAN LUST R8: Leaking Underground Storage Tanks on Indian Land

LUSTs on Indian land in Colorado, Montana, North Dakota, South Dakota, Utah and Wyoming.

Date of Government Version: 05/30/2007 Date Data Arrived at EDR: 05/31/2007 Date Made Active in Reports: 07/05/2007

Number of Days to Update: 35

Source: EPA Region 8 Telephone: 303-312-6271 Last EDR Contact: 05/21/2007

Next Scheduled EDR Contact: 08/20/2007 Data Release Frequency: Quarterly

INDIAN LUST R7: Leaking Underground Storage Tanks on Indian Land

LUSTs on Indian land in Iowa, Kansas, and Nebraska

Date of Government Version: 06/01/2007 Date Data Arrived at EDR: 06/14/2007 Date Made Active in Reports: 07/05/2007

Number of Days to Update: 21

Source: EPA Region 7 Telephone: 913-551-7003 Last EDR Contact: 05/21/2007

Next Scheduled EDR Contact: 08/20/2007 Data Release Frequency: Varies

INDIAN LUST R6: Leaking Underground Storage Tanks on Indian Land

LUSTs on Indian land in New Mexico and Oklahoma.

Date of Government Version: 01/04/2005 Date Data Arrived at EDR: 01/21/2005 Date Made Active in Reports: 02/28/2005

Number of Days to Update: 38

Source: EPA Region 6 Telephone: 214-665-6597 Last EDR Contact: 05/21/2007

Next Scheduled EDR Contact: 08/20/2007 Data Release Frequency: Varies

INDIAN LUST R4: Leaking Underground Storage Tanks on Indian Land

LUSTs on Indian land in Florida, Minnesota, Mississippi and North Carolina.

Date of Government Version: 03/20/2007 Date Data Arrived at EDR: 04/16/2007 Date Made Active in Reports: 05/14/2007

Number of Days to Update: 28

Source: EPA Region 4 Telephone: 404-562-8677 Last EDR Contact: 05/21/2007

Next Scheduled EDR Contact: 08/20/2007 Data Release Frequency: Semi-Annually

INDIAN LUST R1: Leaking Underground Storage Tanks on Indian Land

A listing of leaking underground storage tank locations on Indian Land.

Date of Government Version: 12/01/2006 Date Data Arrived at EDR: 12/01/2006 Date Made Active in Reports: 01/29/2007

Number of Days to Update: 59

Source: EPA Region 1 Telephone: 617-918-1313 Last EDR Contact: 05/21/2007

Next Scheduled EDR Contact: 08/20/2007

Data Release Frequency: Varies

INDIAN LUST R10: Leaking Underground Storage Tanks on Indian Land LUSTs on Indian land in Alaska, Idaho, Oregon and Washington.

Date of Government Version: 05/23/2007 Date Data Arrived at EDR: 05/24/2007 Date Made Active in Reports: 07/05/2007

Number of Days to Update: 42

Source: EPA Region 10 Telephone: 206-553-2857 Last EDR Contact: 05/21/2007

Next Scheduled EDR Contact: 08/20/2007 Data Release Frequency: Quarterly

INDIAN LUST R9: Leaking Underground Storage Tanks on Indian Land LUSTs on Indian land in Arizona, California, New Mexico and Nevada

Date of Government Version: 06/18/2007 Date Data Arrived at EDR: 06/18/2007 Date Made Active in Reports: 07/05/2007

Number of Days to Update: 17

Source: Environmental Protection Agency

Telephone: 415-972-3372 Last EDR Contact: 05/21/2007

Next Scheduled EDR Contact: 08/20/2007 Data Release Frequency: Quarterly

INDIAN UST R10: Underground Storage Tanks on Indian Land

Date of Government Version: 05/23/2007 Date Data Arrived at EDR: 05/24/2007 Date Made Active in Reports: 07/05/2007

Number of Days to Update: 42

Source: EPA Region 10 Telephone: 206-553-2857 Last EDR Contact: 05/21/2007

Next Scheduled EDR Contact: 08/20/2007 Data Release Frequency: Quarterly

INDIAN UST R9: Underground Storage Tanks on Indian Land

Date of Government Version: 06/18/2007 Date Data Arrived at EDR: 06/18/2007 Date Made Active in Reports: 07/05/2007

Number of Days to Update: 17

Source: EPA Region 9 Telephone: 415-972-3368 Last EDR Contact: 05/21/2007

Next Scheduled EDR Contact: 08/20/2007 Data Release Frequency: Quarterly

INDIAN UST R4: Underground Storage Tanks on Indian Land

Date of Government Version: 03/20/2007 Date Data Arrived at EDR: 04/16/2007 Date Made Active in Reports: 05/14/2007

Number of Days to Update: 28

Source: EPA Region 4 Telephone: 404-562-9424 Last EDR Contact: 05/21/2007

Next Scheduled EDR Contact: 08/20/2007 Data Release Frequency: Semi-Annually

INDIAN UST R6: Underground Storage Tanks on Indian Land

Date of Government Version: 06/06/2007 Date Data Arrived at EDR: 06/07/2007 Date Made Active in Reports: 07/05/2007

Number of Days to Update: 28

Source: EPA Region 6 Telephone: 214-665-7591 Last EDR Contact: 05/21/2007

Next Scheduled EDR Contact: 08/20/2007 Data Release Frequency: Semi-Annually

INDIAN UST R1: Underground Storage Tanks on Indian Land
A listing of underground storage tank locations on Indian Land.

Date of Government Version: 12/01/2006 Date Data Arrived at EDR: 12/01/2006 Date Made Active in Reports: 01/29/2007

Number of Days to Update: 59

Source: EPA, Region 1 Telephone: 617-918-1313 Last EDR Contact: 05/21/2007

Next Scheduled EDR Contact: 08/20/2007 Data Release Frequency: Varies

INDIAN UST R5: Underground Storage Tanks on Indian Land

Date of Government Version: 12/02/2004 Date Data Arrived at EDR: 12/29/2004 Date Made Active in Reports: 02/04/2005

Number of Days to Update: 37

Source: EPA Region 5 Telephone: 312-886-6136 Last EDR Contact: 05/21/2007

Next Scheduled EDR Contact: 08/20/2007 Data Release Frequency: Varies

INDIAN UST R8: Underground Storage Tanks on Indian Land

Date of Government Version: 05/30/2007 Date Data Arrived at EDR: 05/31/2007 Date Made Active in Reports: 07/05/2007

Number of Days to Update: 35

Source: EPA Region 8 Telephone: 303-312-6137 Last EDR Contact: 05/21/2007

Next Scheduled EDR Contact: 08/20/2007 Data Release Frequency: Quarterly

INDIAN UST R7: Underground Storage Tanks on Indian Land

Date of Government Version: 06/01/2007 Date Data Arrived at EDR: 06/14/2007 Date Made Active in Reports: 07/05/2007

Number of Days to Update: 21

Source: EPA Region 7 Telephone: 913-551-7003 Last EDR Contact: 05/21/2007

Next Scheduled EDR Contact: 08/20/2007 Data Release Frequency: Varies

EDR PROPRIETARY RECORDS

Manufactured Gas Plants: EDR Proprietary Manufactured Gas Plants

The EDR Proprietary Manufactured Gas Plant Database includes records of coal gas plants (manufactured gas plants) compiled by EDR's researchers. Manufactured gas sites were used in the United States from the 1800's to 1950's to produce a gas that could be distributed and used as fuel. These plants used whale oil, rosin, coal, or a mixture of coal, oil, and water that also produced a significant amount of waste. Many of the byproducts of the gas production, such as coal tar (oily waste containing volatile and non-volatile chemicals), sludges, oils and other compounds are potentially hazardous to human health and the environment. The byproduct from this process was frequently disposed of directly at the plant site and can remain or spread slowly, serving as a continuous source of soil and groundwater contamination.

Date of Government Version: N/A
Date Data Arrived at EDR: N/A
Date Made Active in Reports: N/A

Number of Days to Update: N/A

Source: EDR, Inc.
Telephone: N/A
Last EDR Contact: N/A

Next Scheduled EDR Contact: N/A

Data Release Frequency: No Update Planned

COUNTY RECORDS

ALACHUA COUNTY:

Facility List

List of all regulated facilities in Alachua County.

Date of Government Version: 05/10/2007 Date Data Arrived at EDR: 05/10/2007 Date Made Active in Reports: 05/21/2007

Number of Days to Update: 11

Source: Alachua County Environmental Protection Department

Telephone: 352-264-6800 Last EDR Contact: 06/18/2007

Next Scheduled EDR Contact: 09/17/2007 Data Release Frequency: Annually

BROWARD COUNTY:

Aboveground Storage Tanks

Aboveground storage tank locations in Broward County.

Date of Government Version: 01/03/2007 Date Data Arrived at EDR: 01/04/2007 Date Made Active in Reports: 02/07/2007

Number of Days to Update: 34

Source: Broward County Environmental Protection Department

Telephone: 954-818-7509 Last EDR Contact: 06/28/2007

Next Scheduled EDR Contact: 09/24/2007

Data Release Frequency: Varies

Hazardous Material Sites

HM sites use or store greater than 25 gallons of hazardous materials per month.

Date of Government Version: 01/03/2007 Date Data Arrived at EDR: 01/04/2007 Date Made Active in Reports: 01/24/2007

Number of Days to Update: 20

Source: Broward County Environmental Protection Department

Telephone: 954-818-7509 Last EDR Contact: 06/28/2007

Next Scheduled EDR Contact: 09/24/2007 Data Release Frequency: Annually

Underground Storage Tanks

All known regulated storage tanks within Broward County, including those tanks that have been closed

Date of Government Version: 01/03/2007 Date Data Arrived at EDR: 01/04/2007 Date Made Active in Reports: 02/07/2007

Number of Days to Update: 34

Source: Broward County Environmental Protection Department

Telephone: 954-818-7509 Last EDR Contact: 06/28/2007

Next Scheduled EDR Contact: 09/24/2007 Data Release Frequency: Annually

MIAMI-DADE COUNTY:

Air Permit Sites

Facilities that release or have a potential to release pollutants.

Date of Government Version: 02/09/2007 Date Data Arrived at EDR: 02/09/2007 Date Made Active in Reports: 03/07/2007

Number of Days to Update: 26

Source: Department of Environmental Resources Management

Telephone: 305-372-6755 Last EDR Contact: 06/25/2007

Next Scheduled EDR Contact: 09/24/2007 Data Release Frequency: Semi-Annually

Marine Facilities Operating Permit

What is this permit used for? Miami-Dade County Ordinance 89-104 and Section 24-18 of the Code of Miami-Dade County require the following types of marine facilities to obtain annual operating permits from DERM: All recreational boat docking facilities with ten (10) or more boat slips, moorings, davit spaces, and vessel tie-up spaces.

All boat storage facilities contiguous to tidal waters in Miami-Dade County with ten (10) or more dry storage spaces including boatyards and boat manufacturing facilities.

Date of Government Version: 02/09/2007 Date Data Arrived at EDR: 02/09/2007 Date Made Active in Reports: 03/07/2007

Number of Days to Update: 26

Source: DERM

Telephone: 305-372-3576 Last EDR Contact: 06/25/2007

Next Scheduled EDR Contact: 09/24/2007 Data Release Frequency: Quarterly

Maimi River Enforcement

The Miami River Enforcement database files were created for facilities and in some instances vessels that were inspected by a workgroup within the Department that was identified as the Miami River Enforcement Group. The files do not all necessarily reflect enforcement cases and some were created for locations that were permitted by other Sections within the Department.

Date of Government Version: 02/09/2007 Date Data Arrived at EDR: 02/09/2007 Date Made Active in Reports: 03/07/2007

Number of Days to Update: 26

Source: DERM

Telephone: 305-372-3576 Last EDR Contact: 06/25/2007

Next Scheduled EDR Contact: 09/24/2007 Data Release Frequency: Quarterly

Industrial Waste Type 2-4 Sites

IW2s are facilities having reclaim or recycling systems with no discharges, aboveground holding tanks or spill prevention and countermeasure plans. IW4s are facilities that discharge an effluent to the ground.

Date of Government Version: 02/09/2007 Date Data Arrived at EDR: 02/09/2007 Date Made Active in Reports: 03/07/2007

Number of Days to Update: 26

Source: Department of Environmental Resources Management

Telephone: 305-372-6700 Last EDR Contact: 06/25/2007

Next Scheduled EDR Contact: 09/24/2007 Data Release Frequency: Semi-Annually

Industrial Waste Type 5 Sites

Generally these facilities fall under the category of "conditionally exempt small quantity generator" or "small quantity generator".

Date of Government Version: 02/09/2007 Date Data Arrived at EDR: 02/09/2007 Date Made Active in Reports: 03/07/2007

Number of Days to Update: 26

Source: Department of Environmental Resources Management

Telephone: 305-372-6700 Last EDR Contact: 06/25/2007

Next Scheduled EDR Contact: 09/24/2007 Data Release Frequency: Semi-Annually

Industrial Waste Type 6

Permits issued to those non-residential land uses located within the major drinking water wellfield protection areas that are not served by sanitary sewers. These facilities do not handle hazardous materials but are regulated because of the env. sensitivity of the areas where they are located.

Date of Government Version: 02/09/2007 Date Data Arrived at EDR: 02/09/2007 Date Made Active in Reports: 03/07/2007

Number of Days to Update: 26

Source: Department of Environmental Resources Management

Telephone: 305-372-6700 Last EDR Contact: 06/25/2007

Next Scheduled EDR Contact: 09/24/2007 Data Release Frequency: Semi-Annually

Industrial Waste Permit Sites

Facilities that either generate more than 25,000 of wastewater per day to sanitary sewers or are pre-defined by EPA.

Date of Government Version: 02/09/2007 Date Data Arrived at EDR: 02/09/2007 Date Made Active in Reports: 03/07/2007

Number of Days to Update: 26

Source: Department of Environmental Resources Management

Telephone: 305-372-6700 Last EDR Contact: 06/25/2007

Next Scheduled EDR Contact: 09/24/2007 Data Release Frequency: Semi-Annually

Fuel Spills Cases

DERM documents fuel spills of sites that are not in a state program.

Date of Government Version: 08/07/2006 Date Data Arrived at EDR: 02/09/2007 Date Made Active in Reports: 03/07/2007

Number of Days to Update: 26

Source: Department of Environmental Resources Management

Telephone: 305-372-6755 Last EDR Contact: 06/25/2007

Next Scheduled EDR Contact: 09/24/2007 Data Release Frequency: Semi-Annually

Underground Storage Tanks

The facility has on-site underground storage tanks which stores petroleum product.

Date of Government Version: 02/09/2007 Date Data Arrived at EDR: 02/09/2007 Date Made Active in Reports: 03/21/2007

Number of Days to Update: 40

Source: Department of Environmental Resource Management

Telephone: 305-372-6700 Last EDR Contact: 06/25/2007

Next Scheduled EDR Contact: 09/24/2007 Data Release Frequency: Semi-Annually

OTHER DATABASE(S)

Depending on the geographic area covered by this report, the data provided in these specialty databases may or may not be complete. For example, the existence of wetlands information data in a specific report does not mean that all wetlands in the area covered by the report are included. Moreover, the absence of any reported wetlands information does not necessarily mean that wetlands do not exist in the area covered by the report.

CT MANIFEST: Hazardous Waste Manifest Data

Facility and manifest data. Manifest is a document that lists and tracks hazardous waste from the generator through transporters to a tsd facility.

Date of Government Version: 12/31/2004 Date Data Arrived at EDR: 02/17/2006 Date Made Active in Reports: 04/07/2006

Number of Days to Update: 49

Source: Department of Environmental Protection

Telephone: 860-424-3375 Last EDR Contact: 06/13/2007

Next Scheduled EDR Contact: 09/10/2007 Data Release Frequency: Annually

NJ MANIFEST: Manifest Information

Hazardous waste manifest information.

Date of Government Version: 04/01/2007 Date Data Arrived at EDR: 04/05/2007 Date Made Active in Reports: 05/08/2007

Number of Days to Update: 33

Source: Department of Environmental Protection

Telephone: N/A

Last EDR Contact: 07/03/2007

Next Scheduled EDR Contact: 10/01/2007 Data Release Frequency: Annually

NY MANIFEST: Facility and Manifest Data

Manifest is a document that lists and tracks hazardous waste from the generator through transporters to a TSD facility.

facility.

Date of Government Version: 10/26/2006 Date Data Arrived at EDR: 11/29/2006 Date Made Active in Reports: 01/05/2007

Number of Days to Update: 37

Source: Department of Environmental Conservation

Telephone: 518-402-8651 Last EDR Contact: 06/01/2007

Next Scheduled EDR Contact: 08/27/2007 Data Release Frequency: Annually

PA MANIFEST: Manifest Information

Hazardous waste manifest information.

Date of Government Version: 12/31/2005 Date Data Arrived at EDR: 03/17/2006 Date Made Active in Reports: 06/06/2006

Number of Days to Update: 81

Source: Department of Environmental Protection

Telephone: N/A

Last EDR Contact: 06/11/2007

Next Scheduled EDR Contact: 09/10/2007 Data Release Frequency: Annually

RI MANIFEST: Manifest information

Hazardous waste manifest information

Date of Government Version: 04/09/2007 Date Data Arrived at EDR: 04/12/2007 Date Made Active in Reports: 04/27/2007

Number of Days to Update: 15

Source: Department of Environmental Management

Telephone: 401-222-2797 Last EDR Contact: 06/18/2007

Next Scheduled EDR Contact: 09/17/2007 Data Release Frequency: Annually

WI MANIFEST: Manifest Information

Hazardous waste manifest information.

Date of Government Version: 12/31/2006 Date Data Arrived at EDR: 04/27/2007 Date Made Active in Reports: 06/08/2007

Number of Days to Update: 42

Source: Department of Natural Resources

Telephone: N/A

Last EDR Contact: 07/09/2007

Next Scheduled EDR Contact: 10/08/2007 Data Release Frequency: Annually

Oil/Gas Pipelines: This data was obtained by EDR from the USGS in 1994. It is referred to by USGS as GeoData Digital Line Graphs from 1:100,000-Scale Maps. It was extracted from the transportation category including some oil, but primarily gas pipelines.

Electric Power Transmission Line Data

Source: PennWell Corporation Telephone: (800) 823-6277

This map includes information copyrighted by PennWell Corporation. This information is provided on a best effort basis and PennWell Corporation does not guarantee its accuracy nor warrant its

fitness for any particular purpose. Such information has been reprinted with the permission of PennWell.

Sensitive Receptors: There are individuals deemed sensitive receptors due to their fragile immune systems and special sensitivity to environmental discharges. These sensitive receptors typically include the elderly, the sick, and children. While the location of all sensitive receptors cannot be determined, EDR indicates those buildings and facilities - schools, daycares, hospitals, medical centers, and nursing homes - where individuals who are sensitive receptors are likely to be located.

AHA Hospitals:

Source: American Hospital Association, Inc.

Telephone: 312-280-5991

The database includes a listing of hospitals based on the American Hospital Association's annual survey of hospitals.

Medical Centers: Provider of Services Listing

Source: Centers for Medicare & Medicaid Services

Telephone: 410-786-3000

A listing of hospitals with Medicare provider number, produced by Centers of Medicare & Medicaid Services,

a federal agency within the U.S. Department of Health and Human Services.

Nursing Homes

Source: National Institutes of Health

Telephone: 301-594-6248

Information on Medicare and Medicaid certified nursing homes in the United States.

Public Schools

Source: National Center for Education Statistics

Telephone: 202-502-7300

The National Center for Education Statistics' primary database on elementary

and secondary public education in the United States. It is a comprehensive, annual, national statistical database of all public elementary and secondary schools and school districts, which contains data that are comparable across all states.

Private Schools

Source: National Center for Education Statistics

Telephone: 202-502-7300

The National Center for Education Statistics' primary database on private school locations in the United States.

Daycare Centers: Department of Children & Families

Source: Provider Information Telephone: 850-488-4900

Flood Zone Data: This data, available in select counties across the country, was obtained by EDR in 1999 from the Federal Emergency Management Agency (FEMA). Data depicts 100-year and 500-year flood zones as defined by FEMA.

NWI: National Wetlands Inventory. This data, available in select counties across the country, was obtained by EDR in 2002 and 2005 from the U.S. Fish and Wildlife Service.

State Wetlands Data: Wetlands Inventory

Source: Department of Environmental Protection

Telephone: 850-245-8238

STREET AND ADDRESS INFORMATION

© 2007 Tele Atlas North America, Inc. All rights reserved. This material is proprietary and the subject of copyright protection and other intellectual property rights owned by or licensed to Tele Atlas North America, Inc. The use of this material is subject to the terms of a license agreement. You will be held liable for any unauthorized copying or disclosure of this material.

GEOCHECK®-PHYSICAL SETTING SOURCE ADDENDUM

TARGET PROPERTY ADDRESS

THREE CITY PARCELS INTERSECTION OF SE 7TH ST & SE 5TH AVE GAINESVILLE, FL 32601

TARGET PROPERTY COORDINATES

Latitude (North): 29.64690 - 29° 38' 48.8" Longitude (West): 82.3184 - 82° 19' 6.2"

Universal Tranverse Mercator: Zone 17 UTM X (Meters): 372387.3 UTM Y (Meters): 3280207.8

Elevation: 149 ft. above sea level

USGS TOPOGRAPHIC MAP

Target Property Map: 29082-F3 GAINESVILLE EAST, FL

Most Recent Revision: 1994

EDR's GeoCheck Physical Setting Source Addendum is provided to assist the environmental professional in forming an opinion about the impact of potential contaminant migration.

Assessment of the impact of contaminant migration generally has two principle investigative components:

- 1. Groundwater flow direction, and
- 2. Groundwater flow velocity.

Groundwater flow direction may be impacted by surface topography, hydrology, hydrogeology, characteristics of the soil, and nearby wells. Groundwater flow velocity is generally impacted by the nature of the geologic strata.

GEOCHECK® - PHYSICAL SETTING SOURCE SUMMARY

GROUNDWATER FLOW DIRECTION INFORMATION

Groundwater flow direction for a particular site is best determined by a qualified environmental professional using site-specific well data. If such data is not reasonably ascertainable, it may be necessary to rely on other sources of information, such as surface topographic information, hydrologic information, hydrogeologic data collected on nearby properties, and regional groundwater flow information (from deep aquifers).

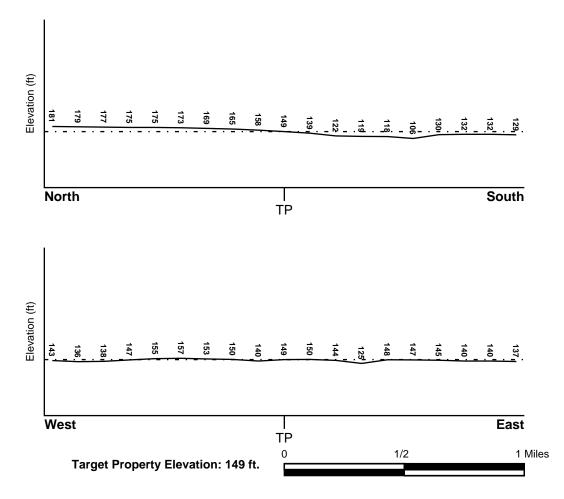
TOPOGRAPHIC INFORMATION

Surface topography may be indicative of the direction of surficial groundwater flow. This information can be used to assist the environmental professional in forming an opinion about the impact of nearby contaminated properties or, should contamination exist on the target property, what downgradient sites might be impacted.

TARGET PROPERTY TOPOGRAPHY

General Topographic Gradient: General SSE

SURROUNDING TOPOGRAPHY: ELEVATION PROFILES



Source: Topography has been determined from the USGS 7.5' Digital Elevation Model and should be evaluated on a relative (not an absolute) basis. Relative elevation information between sites of close proximity should be field verified.

GEOCHECK® - PHYSICAL SETTING SOURCE SUMMARY

HYDROLOGIC INFORMATION

Surface water can act as a hydrologic barrier to groundwater flow. Such hydrologic information can be used to assist the environmental professional in forming an opinion about the impact of nearby contaminated properties or, should contamination exist on the target property, what downgradient sites might be impacted.

Refer to the Physical Setting Source Map following this summary for hydrologic information (major waterways and bodies of water).

FEMA FLOOD ZONE

FEMA Flood
Target Property County Electronic Data

ALACHUA, FL YES - refer to the Overview Map and Detail Map

Flood Plain Panel at Target Property: 1251070011B

Additional Panels in search area: 1251070008B

1251070007B 1251070010B

NATIONAL WETLAND INVENTORY

NWI Quad at Target Property Data Coverage

GAINESVILLE EAST YES - refer to the Overview Map and Detail Map

HYDROGEOLOGIC INFORMATION

Hydrogeologic information obtained by installation of wells on a specific site can often be an indicator of groundwater flow direction in the immediate area. Such hydrogeologic information can be used to assist the environmental professional in forming an opinion about the impact of nearby contaminated properties or, should contamination exist on the target property, what downgradient sites might be impacted.

Site-Specific Hydrogeological Data*:

Search Radius: 1.25 miles Status: Not found

AQUIFLOW®

Search Radius: 1.000 Mile.

EDR has developed the AQUIFLOW Information System to provide data on the general direction of groundwater flow at specific points. EDR has reviewed reports submitted by environmental professionals to regulatory authorities at select sites and has extracted the date of the report, groundwater flow direction as determined hydrogeologically, and the depth to water table.

	LOCATION	GENERAL DIRECTION
MAP ID	FROM TP	GROUNDWATER FLOW
A1	1/8 - 1/4 Mile West	ESE
5	1/4 - 1/2 Mile WSW	SSE
B6	1/4 - 1/2 Mile SSW	SE
B8	1/4 - 1/2 Mile SSW	SW
D10	1/4 - 1/2 Mile NNW	W
E11	1/4 - 1/2 Mile WNW	E
12	1/4 - 1/2 Mile WNW	SW

^{*©1996} Site—specific hydrogeological data gathered by CERCLIS Alerts, Inc., Bainbridge Island, WA. All rights reserved. All of the information and opinions presented are those of the cited EPA report(s), which were completed under a Comprehensive Environmental Response Compensation and Liability Information System (CERCLIS) investigation.

GEOCHECK[®] - PHYSICAL SETTING SOURCE SUMMARY

	LOCATION	GENERAL DIRECTION
MAP ID	FROM TP	GROUNDWATER FLOW
C13	1/4 - 1/2 Mile NNE	VARIES
E15	1/4 - 1/2 Mile WNW	S
F18	1/4 - 1/2 Mile NE	SSE
D19	1/4 - 1/2 Mile NNW	VARIES
20	1/4 - 1/2 Mile NW	S
22	1/2 - 1 Mile NW	NW
23	1/2 - 1 Mile WSW	S
24	1/2 - 1 Mile WNW	SSW
25	1/2 - 1 Mile WNW	SW
27	1/2 - 1 Mile WNW	SW
28	1/2 - 1 Mile NNW	SE
33	1/2 - 1 Mile SW	SSW

For additional site information, refer to Physical Setting Source Map Findings.

GEOCHECK® - PHYSICAL SETTING SOURCE SUMMARY

GROUNDWATER FLOW VELOCITY INFORMATION

Groundwater flow velocity information for a particular site is best determined by a qualified environmental professional using site specific geologic and soil strata data. If such data are not reasonably ascertainable, it may be necessary to rely on other sources of information, including geologic age identification, rock stratigraphic unit and soil characteristics data collected on nearby properties and regional soil information. In general, contaminant plumes move more quickly through sandy-gravelly types of soils than silty-clayey types of soils.

GEOLOGIC INFORMATION IN GENERAL AREA OF TARGET PROPERTY

Geologic information can be used by the environmental professional in forming an opinion about the relative speed at which contaminant migration may be occurring.

ROCK STRATIGRAPHIC UNIT

GEOLOGIC AGE IDENTIFICATION

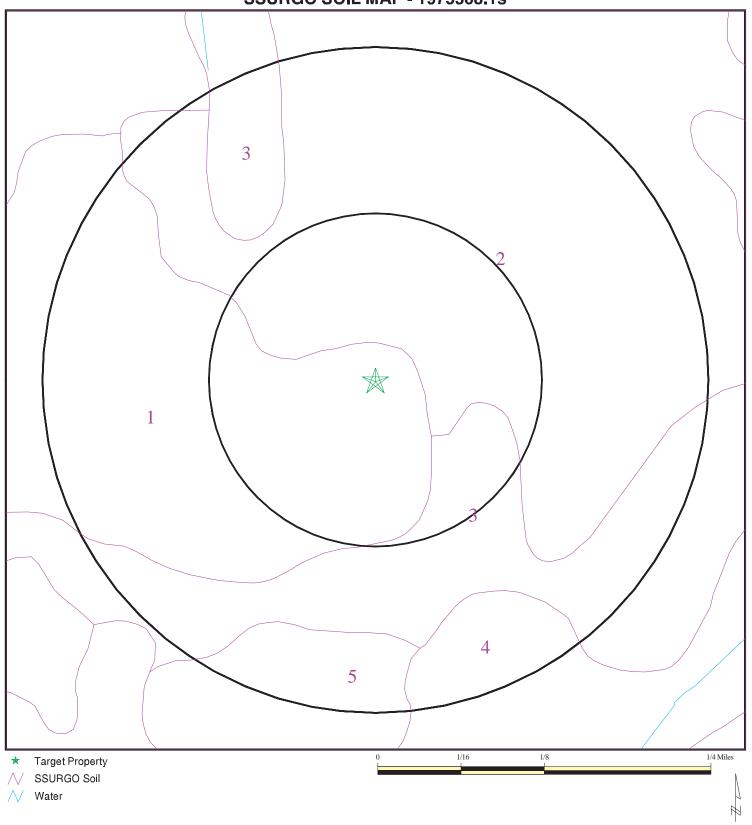
Era: Cenozoic Category: Stratifed Sequence

System: Quaternary Series: Pleistocene

Code: Qp (decoded above as Era, System & Series)

Geologic Age and Rock Stratigraphic Unit Source: P.G. Schruben, R.E. Arndt and W.J. Bawiec, Geology of the Conterminous U.S. at 1:2,500,000 Scale - a digital representation of the 1974 P.B. King and H.M. Beikman Map, USGS Digital Data Series DDS - 11 (1994).

SSURGO SOIL MAP - 1975568.1s



SITE NAME: Three City Parcels
ADDRESS: Intersection of SE 7th St & SE 5th Ave
Gainesville FL 32601

LAT/LONG: 29.6469 / 82.3184 CLIENT: ECT Env. Consulting & Tech Inc CONTACT: Kacie Blue

INQUIRY#: 1975568.1s

DATE: July 11, 2007 9:50 am

DOMINANT SOIL COMPOSITION IN GENERAL AREA OF TARGET PROPERTY

The U.S. Department of Agriculture's (USDA) Soil Conservation Service (SCS) leads the National Cooperative Soil Survey (NCSS) and is responsible for collecting, storing, maintaining and distributing soil survey information for privately owned lands in the United States. A soil map in a soil survey is a representation of soil patterns in a landscape. The following information is based on Soil Conservation Service SSURGO data.

Soil Map ID: 1

Soil Component Name: URBAN LAND

Soil Surface Texture: variable

Hydrologic Group: Not reported

Soil Drainage Class: Not reported

Hydric Status: Soil does not meet the requirements for a hydric soil.

Corrosion Potential - Uncoated Steel: Not Reported

Depth to Bedrock Min: > 10 inches

Depth to Bedrock Max: > 10 inches

	Soil Layer Information							
	Boundary Classification							
Layer	Upper	Lower	Soil Texture Class	AASHTO Group	Unified Soil	Permeability Rate (in/hr)	Soil Reaction (pH)	
1	0 inches	6 inches	variable	Not reported	Not reported	Max: 0.00 Min: 0.00	Max: 0.00 Min: 0.00	

Soil Map ID: 2

Soil Component Name: MILLHOPPER

Soil Surface Texture: sand

Hydrologic Group: Class A - High infiltration rates. Soils are deep, well drained to

excessively drained sands and gravels.

Soil Drainage Class: Moderately well drained. Soils have a layer of low hydraulic

conductivity, wet state high in the profile. Depth to water table is 3

to 6 feet.

Hydric Status: Soil does not meet the requirements for a hydric soil.

Corrosion Potential - Uncoated Steel: LOW

Depth to Bedrock Min: > 60 inches

Depth to Bedrock Max: > 60 inches

	Soil Layer Information							
Boundary				Classification				
Layer	Upper	Lower	Soil Texture Class	AASHTO Group	Unified Soil	Permeability Rate (in/hr)	Soil Reaction (pH)	
1	0 inches	58 inches	sand	Granular materials (35 pct. or less passing No. 200), Fine Sand.	COARSE-GRAINED SOILS, Sands, Clean Sands, Poorly graded sand. COARSE-GRAINED SOILS, Sands, Sands with fines, Silty Sand.	Max: 20.00 Min: 6.00	Max: 6.50 Min: 4.50	

Soil Map ID: 3

Soil Component Name: BLICHTON

Soil Surface Texture: sand

Hydrologic Group: Class D - Very slow infiltration rates. Soils are clayey, have a high

water table, or are shallow to an impervious layer.

Soil Drainage Class: Poorly. Soils may have a saturated zone, a layer of low hydraulic

conductivity, or seepage. Depth to water table is less than 1 foot.

Hydric Status: Soil does not meet the requirements for a hydric soil.

Corrosion Potential - Uncoated Steel: HIGH

Depth to Bedrock Min: > 60 inches

Depth to Bedrock Max: > 60 inches

Soil Layer Information								
	Воц	ındary		Classification				
Layer	Upper	Lower	Soil Texture Class	AASHTO Group	Unified Soil	Permeability Rate (in/hr)	Soil Reaction (pH)	
1	0 inches	26 inches	sand	Granular materials (35 pct. or less passing No. 200), Silty, or Clayey Gravel and Sand.	COARSE-GRAINED SOILS, Sands, Clean Sands, Poorly graded sand. COARSE-GRAINED SOILS, Sands, Sands with fines, Silty Sand.	Max: 20.00 Min: 6.00	Max: 6.00 Min: 4.50	

Soil Map ID: 4

Soil Component Name: KANAPAHA

Soil Surface Texture: sand

Hydrologic Group: Class B/D - Drained/undrained hydrology class of soils that can be

drained and are classified.

Soil Drainage Class: Poorly. Soils may have a saturated zone, a layer of low hydraulic

conductivity, or seepage. Depth to water table is less than 1 foot.

Hydric Status: Soil does not meet the requirements for a hydric soil.

Corrosion Potential - Uncoated Steel: HIGH

Depth to Bedrock Min: > 60 inches

Depth to Bedrock Max: > 60 inches

	Soil Layer Information								
	Вои	ındary		Classi	fication				
Layer	Upper	Lower	Soil Texture Class	AASHTO Group	Unified Soil	Permeability Rate (in/hr)	Soil Reaction (pH)		
1	0 inches	7 inches	sand	Granular materials (35 pct. or less passing No. 200), Fine Sand.	COARSE-GRAINED SOILS, Sands, Clean Sands, Poorly graded sand. COARSE-GRAINED SOILS, Sands, Sands with fines, Silty Sand.	Max: 20.00 Min: 6.00	Max: 6.00 Min: 4.50		

Soil Map ID: 5

Soil Component Name: TAVARES

Soil Surface Texture: sand

Hydrologic Group: Class A - High infiltration rates. Soils are deep, well drained to

excessively drained sands and gravels.

Soil Drainage Class: Moderately well drained. Soils have a layer of low hydraulic

conductivity, wet state high in the profile. Depth to water table is 3

to 6 feet.

Hydric Status: Soil does not meet the requirements for a hydric soil.

Corrosion Potential - Uncoated Steel: LOW

Depth to Bedrock Min: > 60 inches

Depth to Bedrock Max: > 60 inches

	Soil Layer Information							
	Воц	ındary		Classi	fication			
Layer	Upper	Lower	Soil Texture Class	AASHTO Group	Unified Soil	Permeability Rate (in/hr)	Soil Reaction (pH)	
1	0 inches	7 inches	sand	Granular materials (35 pct. or less passing No. 200), Fine Sand.	COARSE-GRAINED SOILS, Sands, Clean Sands, Poorly graded sand.	Max: 20.00 Min: 6.00	Max: 6.00 Min: 3.60	

Soil Map ID: 6

Soil Component Name: URBAN LAND

Soil Surface Texture: variable

Hydrologic Group: Class A - High infiltration rates. Soils are deep, well drained to

excessively drained sands and gravels.

Soil Drainage Class: Moderately well drained. Soils have a layer of low hydraulic

conductivity, wet state high in the profile. Depth to water table is 3

to 6 feet.

Hydric Status: Soil does not meet the requirements for a hydric soil.

Corrosion Potential - Uncoated Steel: Not Reported

Depth to Bedrock Min: > 10 inches

Depth to Bedrock Max: > 10 inches

Soil Layer Information							
	Boundary Classification						
Layer	Upper	Lower	Soil Texture Class	AASHTO Group	Unified Soil	Permeability Rate (in/hr)	Soil Reaction (pH)
1	0 inches	6 inches	variable	Not reported	Not reported	Max: 0.00 Min: 0.00	Max: 0.00 Min: 0.00

LOCAL / REGIONAL WATER AGENCY RECORDS

EDR Local/Regional Water Agency records provide water well information to assist the environmental professional in assessing sources that may impact ground water flow direction, and in forming an opinion about the impact of contaminant migration on nearby drinking water wells.

WELL SEARCH DISTANCE INFORMATION

DATABASE SEARCH DISTANCE (miles)

Federal USGS 1.000

Federal FRDS PWS Nearest PWS within 1 mile

State Database 1.000

FEDERAL USGS WELL INFORMATION

LOCATION

LOCATION

MAP ID WELL ID FROM TP

No Wells Found

FEDERAL FRDS PUBLIC WATER SUPPLY SYSTEM INFORMATION

MAP ID WELL ID FROM TP

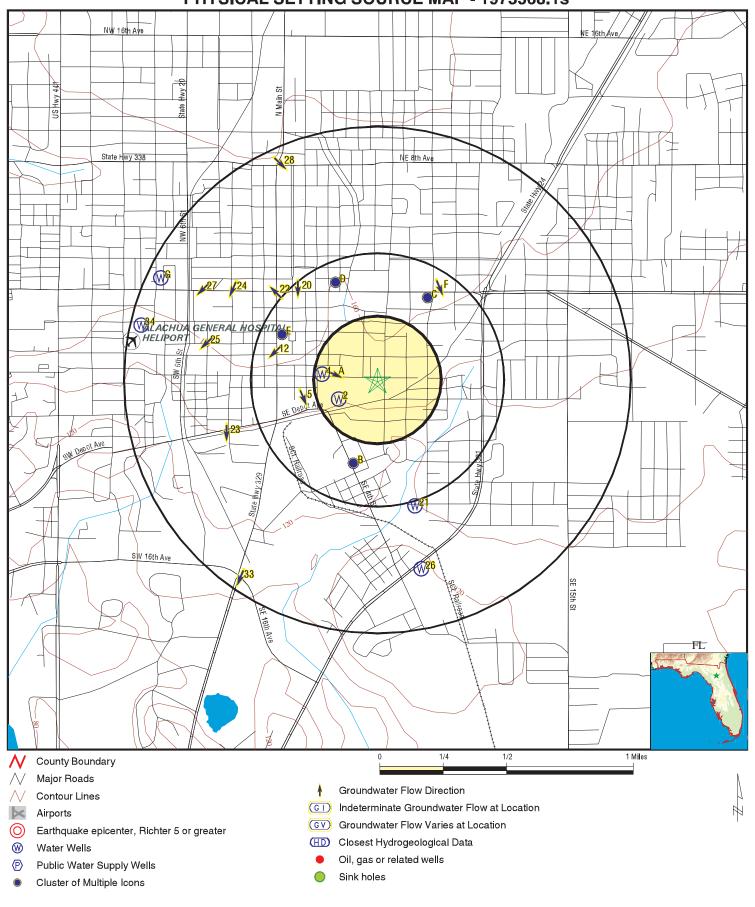
No PWS System Found

Note: PWS System location is not always the same as well location.

STATE DATABASE WELL INFORMATION

MAP ID	WELL ID	LOCATION FROM TP
2	FLSJ20000011680	1/8 - 1/4 Mile WSW
A3	FLSJ20000011687	1/8 - 1/4 Mile West
4	FLSJ20000011686	1/8 - 1/4 Mile West
C7	FLSJ20000011709	1/4 - 1/2 Mile NE
C9	FLSJ20000011713	1/4 - 1/2 Mile NNE
F14	FLSJ20000011718	1/4 - 1/2 Mile NNE
F16	FLSJ20000011719	1/4 - 1/2 Mile NE
F17	FLSJ20000011720	1/4 - 1/2 Mile NE
21	FLSU10000040318	1/2 - 1 Mile SSE
26	FLSA20000035298	1/2 - 1 Mile SSE
G29	FLSJ20000011734	1/2 - 1 Mile WNW
G30	FLSJ20000011733	1/2 - 1 Mile WNW
G31	FLSJ20000011736	1/2 - 1 Mile WNW
G32	FLSJ20000011735	1/2 - 1 Mile WNW
34	FLSA20000035441	1/2 - 1 Mile WNW

PHYSICAL SETTING SOURCE MAP - 1975568.1s



SITE NAME: Three City Parcels
ADDRESS: Intersection of SE 7th St & SE 5th Ave
Gainesville FL 32601

LAT/LONG: 29.6469 / 82.3184 CLIENT: ECT Env. C CONTACT: Kacie Blue ECT Env. Consulting & Tech Inc

INQUIRY#: 1975568.1s

July 11, 2007 9:50 am DATE:

Map ID Direction Distance

Elevation Database EDR ID Number

 A1
 Site ID:
 8518120

 West
 Groundwater Flow:
 ESE

 1/8 - 1/4 Mile
 Water Table Depth:
 7.0

Lower Date: 7.0 Page 14516 Depth. 7.0 Page 1

WSW 1/8 - 1/4 Mile Lower

Database: St. John's River District

 Offcl prmt:
 11374

 Stn id:
 3427

 Stn alias:
 JRK1

Prmt proj : J R Kelly Generating Plant

Gps: Not Reported Stn tp: well

Stn stts: Active
Well csng1: 267
Well cur d: 365

 Well csng2:
 12
 Qa code:
 0

 Sect id:
 4
 Rng id:
 20E

 Twnshp id:
 10S
 County:
 Alachua

Source: Floridan Aquifer

 Max cap qt:
 1250

 Lat no:
 293844

 Long no:
 821915

 Create dat:
 Not Reported

 Objectid:
 41267

 Editor:
 Not Reported

 Dec lat:
 29.64579856

 Dec long:
 -82.32093549

 Site id:
 FLSJ20000011680

40

Edit date:

A3 West 1/8 - 1/4 Mile Higher

Database: St. John's River District

 Offcl prmt:
 50305

 Stn id:
 1009

 Stn alias :
 Well B

Prmt proj: Fleet Maintenance Facility

Gps: Not Reported Stn tp: well

Stn stts: Active
Well csng1: 6
Well cur d: 13

Well csng2: 10 Qa code: 0

Sect id: Not Reported Rng id: Not Reported

AQUIFLOW

FL WELLS

Not Reported

FL WELLS

3488

FLSJ20000011680

FLSJ20000011687

Twnshp id: Not Reported

Source: Surficial Aquifer

Max cap qt: Lat no: 293850 Long no: 821918 Create dat: Not Reported

Objectid: 43514 Editor: Not Reported Dec lat: 29.64722427 -82.32174697 Dec long: FLSJ20000011687 Site id:

Alachua County:

Edit date: Not Reported

West **FL WELLS** FLSJ20000011686 1/8 - 1/4 Mile Higher

Edit date:

Higher

Database: St. John's River District

Offcl prmt: 50305 Stn id: 1008 Stn alias: Well A

Prmt proj: Fleet Maintenance Facility

Gps: Not Reported Stn tp: well

Stn stts: Active Well csng1: 6 Well cur d: 13

Well csng2: 10 Qa code:

Sect id: Not Reported Rng id: Not Reported Not Reported Alachua Twnshp id: County:

Source: Surficial Aquifer

Max cap qt: 10 293850 Lat no: 821919 Long no: Create dat: Not Reported

Objectid: 44525 Editor: Not Reported Dec lat: 29.64722421 Dec long: -82.32202476 Site id: FLSJ20000011686

Site ID: 8518101 **AQUIFLOW** 3510

wsw Groundwater Flow: SSE 1/4 - 1/2 Mile Water Table Depth: Lower

Date: 10/20/88

Site ID: 8625814 SSW **AQUIFLOW** 3520 Groundwater Flow: SE

1/4 - 1/2 Mile Water Table Depth: 2.5 Lower Date: 6/97

FL WELLS FLSJ20000011709 1/4 - 1/2 Mile

Not Reported

Database: St. John's River District

 Offcl prmt:
 1686

 Stn id:
 3566

 Stn alias :
 B

Prmt proj: 905 E. UNIVERSITY

Gps: Not Reported Stn tp: well

Stn stts: Proposed

 Well csng1:
 0

 Well cur d:
 16

 Well csng2:
 8

 Sect id:
 4

 Well csng2:
 8
 Qa code:
 0

 Sect id:
 4
 Rng id:
 20E

 Twnshp id:
 10S
 County:
 Alachua

Source: Floridan Aquifer

 Max cap qt:
 5

 Lat no:
 293903

 Long no:
 821854

Create dat: Not Reported Edit date: Not Reported

 Objectid:
 42050

 Editor:
 Not Reported

 Dec lat:
 29.65107632

 Dec long:
 -82.31510202

 Site id:
 FLSJ20000011709

 B8
 Site ID:
 9046926

 SSW
 Groundwater Flow:
 SW
 AQUIFLOW
 3523

SSW 1/4 - 1/2 Mile Lower Groundwater Flow: SW Water Table Depth: 5

Date: 2/96

C9
NNE
1/4 - 1/2 Mile
FL WELLS
FLSJ20000011713

1/4 - 1/2 Mile Higher

Database: St. John's River District

Offcl prmt: 1686 Stn id: 3565

Stn alias: A

Prmt proj: 905 E. UNIVERSITY

Gps: Not Reported Stn tp: well

Gps. Not reported Stift p.

Stn stts: Proposed

 Well csng1:
 0

 Well cur d:
 16

 Well csng2:
 8

 Well csng2:
 8
 Qa code:
 0

 Sect id:
 4
 Rng id:
 20E

 Twnshp id:
 10S
 County:
 Alachua

Source: Floridan Aquifer

 Max cap qt:
 5

 Lat no:
 293905

 Long no:
 821856

Create dat: Not Reported Edit date: Not Reported

 Objectid:
 38759

 Editor:
 Not Reported

 Dec lat:
 29.65163182

 Dec long:
 -82.31565762

Site id: FLSJ20000011713

Date:

Date:

Site id:

8942627 D10 Site ID: NNW 1/4 - 1/2 Mile **AQUIFLOW** 3498 Groundwater Flow: W

Water Table Depth: 6.8 Higher Date: 2/93

Site ID: 8942629 **AQUIFLOW** 3460

WNW 1/4 - 1/2 Mile Groundwater Flow: Е Water Table Depth: 10-11 Higher

7/91

6/86

Site ID: 8500291

WNW **AQUIFLOW** 3489 Groundwater Flow: SW 1/4 - 1/2 Mile Water Table Depth: 8.0 Higher

C13 Site ID: 8500108

AQUIFLOW NNE Groundwater Flow: 3518 **VARIES**

1/4 - 1/2 Mile Water Table Depth: Not Reported Higher 11/88

NNE 1/4 - 1/2 Mile **FL WELLS** FLSJ20000011718

Higher

St. John's River District Database: Offcl prmt: 1691

Stn id: 3581 Stn alias: RW-1

FLSJ20000011718

FLEET FUELING #2 Prmt proj:

Gps: Not Reported Stn tp: well Stn stts: Active Well csng1: 0

Well cur d: 17 8 0 Well csng2: Qa code: 20E Rng id: Sect id: 4

10S Alachua

Twnshp id: County: Source: Floridan Aquifer Max cap qt:

293907 Lat no: 821852 Long no: Not Reported Create dat: Edit date: Not Reported

Objectid: 46815 Not Reported Editor: 29.65218734 Dec lat: Dec long: -82.3145465

Map ID Direction Distance

Elevation Database EDR ID Number

E15 WNW 1/4 - 1/2 Mile Site ID: 8500200 Groundwater Flow: S

Water Table Depth: 9.7 Higher Date: 1/92

F16 **FL WELLS** FLSJ20000011719

NE 1/4 - 1/2 Mile Higher

> St. John's River District Database:

Offcl prmt: 1691 Stn id: 3583 Stn alias: RW-3

FLEET FUELING #2 Prmt proj:

Not Reported Gps: Stn tp: well

Stn stts: Proposed Well csng1: 0

Well cur d: 17 Well csng2: 8

Qa code: 0 20E Sect id: 4 Rng id: Twnshp id: 10S County: Alachua

Source: Floridan Aquifer

Max cap qt: Lat no: 293907 821851 Long no: Create dat: Not Reported

Objectid: 44245 Editor: Not Reported Dec lat: 29.65218739 Dec long: -82.3142687 Site id: FLSJ20000011719

F17 NE **FL WELLS** FLSJ20000011720

Edit date:

1/4 - 1/2 Mile Higher

> St. John's River District Database:

Offcl prmt: 1691 Stn id: 3582 Stn alias: RW-2

FLEET FUELING #2 Prmt proj:

Not Reported Gps: Stn tp: well

Stn stts: Proposed

Well csng1: 0 Well cur d: 17 Well csng2: 8

Qa code: 0 Sect id: 4 Rng id: 20E

AQUIFLOW

Not Reported

3473

County:

Edit date:

Alachua

Not Reported

AQUIFLOW

AQUIFLOW

AQUIFLOW

3522

3526

3444

10S Twnshp id:

Source: Floridan Aquifer

Max cap qt: Lat no: 293907 821851 Long no: Create dat: Not Reported

Objectid: 46304 Editor: Not Reported Dec lat: 29.65218739 -82.3142687 Dec long: FLSJ20000011720 Site id:

F18 Site ID: NE 1/4 - 1/2 Mile Groundwater Flow:

SSE Water Table Depth: Not Reported

Higher 5/92 Date:

D19 Site ID: 8500126

NNW Groundwater Flow: **VARIES** 1/4 - 1/2 Mile Water Table Depth: Not Reported

Higher 10/89 Date:

20 Site ID: 9400361

S Groundwater Flow: 1/4 - 1/2 Mile Water Table Depth: 6 Higher 5/94 Date:

21 SSE **FL WELLS** FLSU10000040318

1/2 - 1 Mile Lower

> Suwannee River District Source:

Dpermit: 53861

4/5/1995 MILTON HITSON Datiss: Owner:

Contractor: LEE JAMES A Trs: -101301

8500223

Casdep: 49 Totdep: 51 2 Casdia: 10 Statwl: Welluse:

R Co: F029 Status: С Lat: 293822.

Lon: 821858.

29.639444444444 Latn: -82.3161111111111 Longn:

Site ID: 22 8500026

NW 1/2 - 1 Mile Groundwater Flow: NWWater Table Depth: 36.0 Higher Date: 7/91

AQUIFLOW

3530

Map ID Direction Distance Elevation

23 WSW 8500038 Site ID: **AQUIFLOW** 3519 Groundwater Flow: S

1/2 - 1 Mile Water Table Depth: 3.0 Lower

Date: 2/93

Site ID: 8840108 WNW **AQUIFLOW** 3472 Groundwater Flow: SSW

1/2 - 1 Mile Water Table Depth: 9-12 Higher Date: 8/91

25 WNW Site ID: 8500258 **AQUIFLOW** 3500

Groundwater Flow: SW 1/2 - 1 Mile

Water Table Depth: Not Reported Higher Date: 5/95

SSE **FL WELLS** FLSA20000035298 1/2 - 1 Mile

Lower

Database: Super Active Wells

AAJ0430 WELL Fluwid: Feature na: Gps time: Not Reported Gps status: **DGPS**

Longitude: -82.31552 Latitude: 29.63608 Albersx: 0 0 Albersy: 14.39 Hae: Facilty id: 0

43 Private Well Permit num: Not Reported Well use: Not Reported County: Name: Not Reported 1501 SE 5 ST Gainesville Address: City: 3260 Zipcode: Case mater: Galvanized

Diameter: 2 Capacity g: 0 0 Depth ft: Case lengt: 0 0 Data sourc: Sanitary s: YES Method of: 0 Type of li: 0 Horse powe: 0 Normal yie: 0 Pump intak: 0

VACANT LOT HOUSE HAS BEEN REMOVED Comments:

SUPER Status: Project:

Resultstat: Not Sampled Within Previous YeaSolventsta: Not Sampled Within Previous Year

Purgeable:

Action: Not Reported Wsrp id: Not Reported

FLSA20000035298 Site id:

Database

EDR ID Number

Map ID Direction Distance

Elevation Database EDR ID Number

27 WNW 1/2 - 1 Mile 9201248 Site ID: Groundwater Flow: SW

Water Table Depth: 8.0 Higher Date: 5/95

Site ID: 8500308

NNW 1/2 - 1 Mile **AQUIFLOW** 3516 Groundwater Flow: SE

Water Table Depth: Not Reported Higher

Date: 9/90

G29 WNW 1/2 - 1 Mile **FL WELLS** FLSJ20000011734

Higher

Database: St. John's River District

Offcl prmt: 1699 Stn id: 3619 HRW-2 Stn alias:

Prmt proj: NICK'S AMOCO

Gps: Not Reported Stn tp: well

Stn stts: Proposed

Well csng1: 0 Well cur d: 16

Well csng2: 6 0 Qa code: Sect id: 5 Rng id: 20E Twnshp id: 10S County: Alachua

Floridan Aquifer Source:

Max cap qt: 0 Lat no: 293909 Long no: 821957

Edit date: Not Reported Create dat: Not Reported

Objectid: 45149 Editor: Not Reported Dec lat: 29.65274286 Dec long: -82.3326027 FLSJ20000011734 Site id:

WNW 1/2 - 1 Mile Higher

> Database: St. John's River District

Offcl prmt: 1699 3618 Stn id: HRW-1 Stn alias:

Prmt proj: NICK'S AMOCO

Gps: Not Reported Stn tp: well

Stn stts: Proposed

Well csng1: 0 Well cur d: 16

Well csng2: 6 Qa code: Sect id: 5 Rng id: 20E

FL WELLS

FLSJ20000011733

AQUIFLOW

3501

10S Twnshp id:

Source: Floridan Aquifer

Max cap qt: 293909 Lat no: 821957 Long no: Create dat: Not Reported

Objectid: 47592 Editor: Not Reported Dec lat: 29.65274286 -82.3326027 Dec long: FLSJ20000011733 Site id:

Alachua County:

Edit date: Not Reported

FL WELLS

FLSJ20000011736

G31 WNW 1/2 - 1 Mile Higher

> St. John's River District Database:

Offcl prmt: 1699 Stn id: 3617 Stn alias: RW-2

NICK'S AMOCO Prmt proj:

Not Reported Gps: Stn tp: well

Stn stts: Active Well csng1: 0 27 Well cur d:

5 0 Well csng2: Qa code: 20E Sect id: 5 Rng id: Twnshp id: 10S Alachua County:

Source: Floridan Aquifer

Max cap qt: 7 293909 Lat no: 821957 Long no:

Create dat: Not Reported

Objectid: 41244 Editor: Not Reported Dec lat: 29.65274286 Dec long: -82.3326027 Site id: FLSJ20000011736 Edit date: Not Reported

G32 WNW 1/2 - 1 Mile Higher

FL WELLS FLSJ20000011735

Database: St. John's River District

Offcl prmt: 1699 Stn id: 3616 RW-1 Stn alias:

NICK'S AMOCO Prmt proj:

Gps: Not Reported Stn tp: well

Stn stts: Active Well csng1: 0

Well cur d: 32 Well csng2: 5 0 Qa code: Sect id: 5 Rng id: 20E

TC1975568.1s Page A-20

County:

Alachua

Twnshp id: 10S

Source: Floridan Aquifer

 Max cap qt:
 14

 Lat no:
 293909

 Long no:
 821957

 Create dat:
 Not Repo

Create dat: Not Reported Edit date: Not Reported

 Objectid:
 51008

 Editor:
 Not Reported

 Dec lat:
 29.65274286

 Dec long:
 -82.3326027

 Site id:
 FLSJ20000011735

 33
 Site ID:
 8500237

 SW
 Groundwater Flow:
 SSW
 AQUIFLOW
 3480

1/2 - 1 Mile
Water Table Depth:
Not Reported

Date: Not Reported

34 WNW FL WELLS FLSA20000035441 1/2 - 1 Mile

Higher

Database: Super Active Wells

Feature na: WELL Fluwid: AAE3297 Gps time: Not Reported Gps status: DGPS

 Longitude:
 -82.3339

 Latitude:
 29.65004

 Albersx:
 0

 Albersy:
 0

 Hae:
 24.59

 Facilty id:
 0

Permit num: Not Reported Well use: 50 Irrigation Well County: 01 Name: SHANDS AT AGH Address: 801 SW 2 AVF City: Gainesville

Address: 801 SW 2 AVE City: Gainesville
Zipcode: 32608 Case mater: Black Steel
Diameter: 4

4 0 Capacity g: Depth ft: 0 Case lengt: 0 Data sourc: 0 Sanitary s: YES Method of: 0 Type of li: 0 Horse powe: 0 Normal yie: 0 Pump intak: 0

Comments: Well sampled 04/08/2005: The well used for irrigation purposes

Status: ACTIVE Project: SUPER

Resultstat: Not Sampled Within Previous Yeaßolventsta: Not Sampled Within Previous Year

Purgeable: 0

Action: Not Reported Wsrp id: Not Reported

Site id: FLSA20000035441

AREA RADON INFORMATION

State Database: FL Radon

Radon Test Results

Zip	Total Buildings	% of sites>4pCi/L	Data Source
_			
32601	41	14.6	Certified Residential Database
32601	51	3.9	Mandatory Non-Residential Database
32601	3	0.0	Mandatory Residential Database

Federal EPA Radon Zone for ALACHUA County: 2

Note: Zone 1 indoor average level > 4 pCi/L.

: Zone 2 indoor average level >= 2 pCi/L and <= 4 pCi/L.

: Zone 3 indoor average level < 2 pCi/L.

Federal Area Radon Information for ALACHUA COUNTY, FL

Number of sites tested: 46

Area	Average Activity	% <4 pCi/L	% 4-20 pCi/L	% >20 pCi/L
Living Area	1.780 pCi/L	85%	11%	4%
Basement	1.010 pCi/L	80%	20%	0%

PHYSICAL SETTING SOURCE RECORDS SEARCHED

TOPOGRAPHIC INFORMATION

USGS 7.5' Digital Elevation Model (DEM)

Source: United States Geologic Survey

EDR acquired the USGS 7.5' Digital Elevation Model in 2002 and updated it in 2006. The 7.5 minute DEM corresponds to the USGS 1:24,000- and 1:25,000-scale topographic quadrangle maps. The DEM provides elevation data with consistent elevation units and projection.

HYDROLOGIC INFORMATION

Flood Zone Data: This data, available in select counties across the country, was obtained by EDR in 1999 from the Federal Emergency Management Agency (FEMA). Data depicts 100-year and 500-year flood zones as defined by FEMA.

NWI: National Wetlands Inventory. This data, available in select counties across the country, was obtained by EDR in 2002 and 2005 from the U.S. Fish and Wildlife Service.

State Wetlands Data: Wetlands Inventory

Source: Department of Environmental Protection

Telephone: 850-245-8238

HYDROGEOLOGIC INFORMATION

AQUIFLOW^R Information System

Source: EDR proprietary database of groundwater flow information

EDR has developed the AQUIFLOW Information System (AIS) to provide data on the general direction of groundwater flow at specific points. EDR has reviewed reports submitted to regulatory authorities at select sites and has extracted the date of the report, hydrogeologically determined groundwater flow direction and depth to water table information.

GEOLOGIC INFORMATION

Geologic Age and Rock Stratigraphic Unit

Source: P.G. Schruben, R.E. Arndt and W.J. Bawiec, Geology of the Conterminous U.S. at 1:2,500,000 Scale - A digital representation of the 1974 P.B. King and H.M. Beikman Map, USGS Digital Data Series DDS - 11 (1994).

STATSGO: State Soil Geographic Database

Source: Department of Agriculture, Natural Resources Conservation Services

The U.S. Department of Agriculture's (USDA) Natural Resources Conservation Service (NRCS) leads the national Conservation Soil Survey (NCSS) and is responsible for collecting, storing, maintaining and distributing soil survey information for privately owned lands in the United States. A soil map in a soil survey is a representation of soil patterns in a landscape. Soil maps for STATSGO are compiled by generalizing more detailed (SSURGO) soil survey maps.

SSURGO: Soil Survey Geographic Database

Source: Department of Agriculture, Natural Resources Conservation Services (NRCS)

Telephone: 800-672-5559

SSURGO is the most detailed level of mapping done by the Natural Resources Conservation Services, mapping scales generally range from 1:12,000 to 1:63,360. Field mapping methods using national standards are used to construct the soil maps in the Soil Survey Geographic (SSURGO) database. SSURGO digitizing duplicates the original soil survey maps. This level of mapping is designed for use by landowners, townships and county natural resource planning and management.

PHYSICAL SETTING SOURCE RECORDS SEARCHED

LOCAL / REGIONAL WATER AGENCY RECORDS

FEDERAL WATER WELLS

PWS: Public Water Systems

Source: EPA/Office of Drinking Water

Telephone: 202-564-3750

Public Water System data from the Federal Reporting Data System. A PWS is any water system which provides water to at least 25 people for at least 60 days annually. PWSs provide water from wells, rivers and other sources.

PWS ENF: Public Water Systems Violation and Enforcement Data

Source: EPA/Office of Drinking Water

Telephone: 202-564-3750

Violation and Enforcement data for Public Water Systems from the Safe Drinking Water Information System (SDWIS) after August 1995. Prior to August 1995, the data came from the Federal Reporting Data System (FRDS).

USGS Water Wells: USGS National Water Inventory System (NWIS)

This database contains descriptive information on sites where the USGS collects or has collected data on surface water and/or groundwater. The groundwater data includes information on wells, springs, and other sources of groundwater.

STATE RECORDS

Well Construction Permitting Database

Source: Northwest Florida Water Management District

Telephone: 850-539-5999

Consumptive Use Permit Well Database

Source: St. Johns River Water Management District

Telephone: 386-329-4841

Permitted Well Location Database

Source: South Florida Water Management District

Telephone: 561-682-6877

Super Act Program Well Data

This table consists of data relating to all privately and publicly owned potable wells investigated as part of the SUPER Act program. The Florida Department of Health's SUPER Act Program (per Chapter 376.3071(4)(g), Florida Statutes), was given authority to provide field and laboratory services, toxicological risk assessments, investigations of drinking water contamination complaints and education of the public

Source: Department of Health Telephone: 850-245-4250

Water Well Location Information

Source: Suwannee River Water Management District

Telephone: 386-796-7211

Water Well Permit Database

Source: Southwest Water Management District

Telephone: 552-796-7211

OTHER STATE DATABASE INFORMATION

Florida Sinkholes

Source: Department of Environmental Protection, Geological Survey

The sinkhole data was gathered by the Florida Sinkhole Research Institute, University of Florida.

Oil and Gas Permit Database

Source: Department of Environmental Protection

Telephone: 850-245-3194

Locations of all permitted wells in the state of Florida.

PHYSICAL SETTING SOURCE RECORDS SEARCHED

RADON

State Database: FL Radon

Source: Department of Health Telephone: 850-245-4288 Zip Code Based Radon Data

Area Radon Information

Source: USGS

Telephone: 703-356-4020

The National Radon Database has been developed by the U.S. Environmental Protection Agency (USEPA) and is a compilation of the EPA/State Residential Radon Survey and the National Residential Radon Survey. The study covers the years 1986 - 1992. Where necessary data has been supplemented by information collected at private sources such as universities and research institutions.

EPA Radon Zones

Source: EPA

Telephone: 703-356-4020

Sections 307 & 309 of IRAA directed EPA to list and identify areas of U.S. with the potential for elevated indoor

radon levels.

OTHER

Airport Landing Facilities: Private and public use landing facilities

Source: Federal Aviation Administration, 800-457-6656

Epicenters: World earthquake epicenters, Richter 5 or greater

Source: Department of Commerce, National Oceanic and Atmospheric Administration

STREET AND ADDRESS INFORMATION

© 2007 Tele Atlas North America, Inc. All rights reserved. This material is proprietary and the subject of copyright protection and other intellectual property rights owned by or licensed to Tele Atlas North America, Inc. The use of this material is subject to the terms of a license agreement. You will be held liable for any unauthorized copying or disclosure of this material.

APPENDIX B SITE PHOTOGRAPHS



Photograph 1—East view of Parcel 3 showing the storage of pole-mounted transformers



Photograph 2—Northeast view of Parcel 3 showing the storage of pad-mounted transformers

APPENDIX C QUALIFICATIONS OF ENVIRONMENTAL PROFESSIONALS





Senior Technician; Food Store No. 1015, The Pantry—Provided technical assistance for the collection of ground water samples at an inactive petroleum facility in Jacksonville, Florida.

Senior Technician; Food Store No. 6042, The Pantry—Surveyed well elevations and collected ground water samples at an active petroleum facility in Jacksonville, Florida.

Senior Technician; Food Store No. 6101, The Pantry—Assisted in the adjustments of a remedial system at a petroleum site in Jacksonville, Florida.

Associate Engineer; Florida Department of Environmental Protection (FDEP) Florida Cleanup Program—Assisted with the installation of monitoring wells at a Circle K site in Seffner, Florida, to aid in contaminant plume delineation. Collected ground water samples from select monitoring wells for laboratory analyses.

Associate Engineer; Coca-Cola—Assisted with remedial system installation tasks that included oversight of air sparge/soil vapor extraction well and piping installation, remedial trailer setup, and associated electrical connections at a site in Okaloosa County, Florida.

Associate Engineer; FDEP Florida Cleanup Program—Assisted with the oversight of a large soil excavation project at Foshalee Farms in Leon County, Florida, using large-diameter augers. Tasks included field screening, locating boreholes, and providing lithologic descriptions. Leon County

Task Manager/Project Assistant; ASTM Phase I Environmental Site Assessments (ESAs), Numerous Clients—Conducted Phase I ESAs in accordance with ASTM-E1527 on numerous small- and large-acreage parcels located primarily in the panhandle and Tallahassee areas of Florida. Tasks included interviewing site personnel and local municipal agencies, and photodocumenting sites and structures. Assisted in the preparation of Phase I ESA reports.

Education

B.S., Chemical Engineering— Florida State University, 2006

Areas of Specialization

Ground Water Sample Collection, Soil Sample Collection, Phase I Environmental Site Assessments, Hydrocarbon Site Assessments, and Monitoring Well Installation







Education

B.A., Geology/Liberal Arts and Sciences—University of Florida, 1989

Registrations

Professional Geologist, Alabama, No. 0378 Professional Geologist, Florida, No. 1903 Professional Geologist, Georgia, No. 1299

Areas of Specialization

Project Management, Contamination Assessment, Remediation, Geology, Hydrogeology, Economic Geology, Environmental Site Assessments, Environmental Permitting Program Director; Multiple Petroleum Remediation Sites, The Pantry, Inc.—Responsible for coordination, contract, and program management of over 150 petroleum assessment and remediation projects throughout Florida for a large regional petroleum marketing chain. Duties consisted of quality control of deliverables, scheduling, client interface, regulatory agency interface, technical review and project management. Also coordinated environmental NPDES permitting for dewatering operations, tank removals, and closure assessments related to storage tank facility upgrades for Pantry's tank system upgrade program 2009 to comply with EPA's 2009 upgrade deadline.

Project Manager; Multiple Petroleum Assessment and Remediation Sites, Murphy Oil USA, Inc.—Responsible for management and administration of contamination assessment, risk assessment, and remediation sites in Florida, South Carolina, and Alabama, pertaining to discharges from aboveground and underground petroleum storage tanks.

Project Manager; Multiple Petroleum Assessment and Remediation Sites, Amerada Hess Corporation—Responsible for contract and project management and administration of multiple contamination assessment and remediation sites in Florida and Georgia pertaining to discharges from aboveground and underground petroleum storage tanks.

Principal Geologist; Assessment/Remediation, Commodore's Point Terminal Corporation—Projects included contamination assessment, remedial system design, initial remedial actions and source removal, remediation system operation and maintenance, National Pollution Discharge and Elimination System (NPDES) discharge permitting, and ground water monitoring at a multi-parcel former petroleum bulk fuel storage facility in Jacksonville, Florida

Project Manager; Former Bulk LNAPL Storage Site, Commodore's Point Terminal Corporation—Responsible for assessment, waste characterization, regulatory agency mediation, and feasibility analysis for properties in Jacksonville impacted by discharges of LNAPL/terpene products.

Project Manager; Contamination Assessment, Conrail—Conducted hydrogeological and contamination assessment for surficial discharge of chlorinated pesticides at a former pesticide storage and discharge site in Live Oak, Florida. Project consisted of analysis of impacts to both surficial and secondary aquifers.

Project Manager; Delineation Assessment, Container Corporation—Conducted waste characterization and delineation of soil contamination resulting from surficial discharge of heavy metal-laden printing inks at a facility in Fernandina Beach, Florida. Impacted media exceeded leachability standards for hazardous waste for lead and chromium.

Project Manager; Assessment and Interim Remediation, St. Johns County—Conducted Phase II investigation, site assessment and delineation, initial remedial action (source removal), and supplemental site assessment pertaining to the removal of petroleum-impacted soils and petroleum underground storage tanks prior to the construction of the St. Johns County Administrative and Judicial Complex in St. Augustine, Florida. Project consisted of the identification of source areas for existing or potential contamination, verifications and/or delineation of impacted areas, evaluation of onsite and offsite hydrogeological conditions, source removal of petroleum-contaminated media,



JEFFREY L. WAHL, P.G. Page 2

ground water assessment of multiple source areas for various petroleum constituents, technical report preparation, and regulatory mediation.

Project Manager; Peer Review and Evaluation, St. Johns County—Project work performed under a Continuing Services Contract, consisted of site inspection and regulatory file review of the former Wise Foods facility in St. Augustine, Florida. The evaluation was conducted as part of due diligence investigation prior to St. Johns County's acquisition of the property from Borden Foods, Incorporated. The facility had documented release of DNAPL and other solvents, and had undergone various subsurface investigations.

Project Manager; Due Diligence Phase I and Phase II Environmental Site Assessments, Legal Firm Representing Winn-Dixie—Principal evaluator for the acquisition of multiple former Pic-N-Save stores throughout north and central Florida. Projects consisted of conducting Phase I investigations in accordance with American Society for Testing and Materials (ASTM) standards, as well as specialized Phase II investigations to further evaluate recognized environmental conditions.

Project Manager; Supplemental Assessment and Remediation System Construction, Eagle Picher Paint—Project consisted of the management of construction of a soil and ground water remediation system at a former paint solvent discharge site. The design technology consisted of air sparging/soil vapor extraction, in addition to minor source removal.

Project Scientist; Assessment and Waste Characterization, LCP Chemicals—Project consisted of extensive fieldwork under Level B and Level C personal protection, drilling and media sampling of multiple solid waste management units under EPA Superfund direction in Brunswick, Georgia. Contaminants of concerns included free-phase mercury, mercury vapors, sulphur dioxide, hydrogen sulfide, various light and heavy petroleum products, and PCBs.

Project Geologist; Environmental Resource Permitting, EPK Kaolin Mine—Conducted several facets of land use planning and mapping for the continued operation of kaolin mining in Edgar, Florida. Project included wetland mapping, hydrologic evaluation, mitigation planning, resource estimations, and archaeological investigation and delineation, as well as permit application preparation. Permitting was required under Florida Administrative Codes 62-330 and 62-343.

Project Geologist; Evaluation of Potential Aggregate Limestone Deposits—Conducted rock core assessment of several parcels in coastal west-central Florida for the evaluation of potential aggregate deposits for use in concrete manufacturing. The project consisted of core recovery and aggregate processing of samples from several parcels in association with land acquisition due diligence.

Project Geologist; Evaluation of Cemented Coquina Deposits—Project consisted of systematic drilling to determine reserves capacity for coquina deposits for an existing mining operation in Fort Pierce, Florida. Drilling and sampling utilized reverse-air recovery.

Project Geologist; Evaluation of Aggregate Quality and Reserves—Project consisted of systematic drilling, sample recovery, and analysis of limestone aggregate on reserve lands for an operational limestone aggregate processing



JEFFREY L. WAHL, P.G. Page 3

facility in Fort Myers, Florida. Drilling and sample recovery utilized reverseair methodology, evaluation of lithology, and processing of samples to evaluate suitability of aggregate for bulk processing.

Project Geologist; Evaluation of Aggregate Quality and Reserves—Project consisted of systematic drilling, sample recovery, and analysis of limestone aggregate on potential acquisition properties, for expansion of operations of an existing limestone aggregate processing facility in Gulf Hammock, Florida. Drilling and sample recovery utilized conventional PQ and NQ rotary core drilling, evaluation of lithology, and processing of samples to evaluate suitability of aggregate for bulk processing.

Project Geologist; Hydrogeologic Evaluation, AVMED—Project consisted of evaluating surface water, ground water, and geological conditions relative to expansion of a North Central Florida Health Park facility through a significant deviation to the existing development of regional impact document.

Project Manager; Phase II Environmental Site Assessment (ESA), Shands HealthCare—Completed a Phase II ESA on a 20-acre parcel of land proposed for purchase in Alachua County, Florida. Eight soil borings were collected by Geoprobe® to a depth of 20 feet, and evaluated for petroleum contamination. The samples were field screened with a soil vapor analyzer and transported to an environmental laboratory for confirmatory analyses. A Phase II ESA report was prepared.


Project Manager; Assessment and Remediation of Petroleum Retail Facilities—Projects consisted of assessment and remediation of multiple retail petroleum facilities for Swifty Serve Corporation throughout Florida. Activities included field sampling and exploration, remediation system design, construction, implementation and operations, and site closure.

Project Manager/Project Director; Storage Tank Facility Construction/Upgrades, Numerous Petroleum Marketers—Projects consisted of coordinating dewatering effluent discharge permitting and compliance sampling through the NPDES General Permit Program, coordinating associated source removal activities where applicable through the State of Florida Petroleum Preapproval Program, and coordinating applicable closure assessments.

Project Manager/Project Director; Bulk Storage Tank Facility Piping Decommissioning, Confidential Client—Project consisted of coordinating degassing and removal of underground petroleum and LNAPL product piping of a former bulk fuel storage facility in conjunction with municipal roadway construction project in northeast Florida.

APPENDIX D

ENVIRONMENTAL SERVICES AGREEMENT/ SCOPE OF WORK



April 6, 2007

Jeffrey L. Wahl, P.G. ECT, Inc. 3701 NW 98 Street Gainesville, Florida 32606

RE: Easterly portions of City owned property, assigned to GRU

Dear Mr. Wahl:

Attached is a boundary survey, prepared by Eng, Denman & Associates, dated June 12, 2004. I have highlighted the eastern portion of three parcels, assigned to Gainesville Regional Utilities and under their control. General Government is considering acquiring these parcels for future development of commercial property.

Please prepare a quote and time frame for the completion of environmental audit, Phase I to establish the potential of contamination of these parcels. The current use for these parcels is industrial storage and it is zoned Public Service and Operations (PS).

Please do not hesitate to contact me at 393-8404, should you have any questions.

Sincerely,

Sam Bridges

Land Rights Coordinator



Environmental Consulting & Technology, Inc.

April 9, 2007 ECT No. P1107-9999

Mr. Samuel H. Bridges Land Rights Coordinator City of Gainesville M.S. 58 Post Office Box 490 Gainesville, Florida 32602

Re:

Proposal for ASTM Phase I Environmental Site Assessments Three Parcels Assigned to GRU, Easterly Portions of City Owned Property Gainesville, Alachua County, Florida

Dear Mr. Bridges:

Environmental Consulting & Technology, Inc. (ECT), is pleased to provide this proposal for providing American Society of Testing and Materials (ASTM) Phase I environmental site assessments (ESAs) (Practice E 1527-05) for the referenced properties. The objectives of ECT's Phase I ESAs are to investigate potential sources of site contamination resulting from current or past site uses involving hazardous materials and to demonstrate due diligence and all appropriate inquiry into potential areas of chemical or other contaminant impact at the site or nearby sites. The Phase I ESA process may lead to a recommendation for further investigation if areas of environmental concern are discovered by ECT's assessor.

The fixed price for conducting a Phase I ESA of the three referenced properties is \$6,800.00. The Phase I ESA reports will be delivered within 4 weeks from the time ECT receives authorization to proceed. This schedule assumes no delays due to problems in obtaining site access, bad weather, or other delays beyond ECT's control.

ECT is looking forward to working with you on this project. If you are in agreement with the proposed scope of work and cost, please sign below and fax to (352) 332-6733 to authorize ECT to proceed. Please contact me at (352) 332-0444, extension 11340, if you have any questions or comments regarding this proposal.

Sincerely,

ENVIRONMENTAL CONSULTING & TECHNOLOGY, INC.

Jeffrey L. Wahl, P.G., Senior Scientist

Authorization to Proceed:

3701 Northwest 98th Street Gainesville, FL 32606

332-0444

FAX(352) 332-6722 Name Title Date